

Submitted Date: Easygrants ID: 62	21
Funding Opportunity: Broadband	Applicant Organization:
Technology Opportunities Program	GOVNET LLC
Task: Submit Application - BTOP	Applicant Name:

Table of Contents

- A. General Application Information
- B. Executive Summary, Project Purpose, and Benefits
- C. Partners
- **D.** Congressional Districts
- E. Service Area Details
- F. Community Anchor Summary
- **G.** Project Benefits
- H. Technology
- I. Project Budget
- J. Historical Financials
- **K.** Project Readiness
- L. Environmental Questionnaire
- M. Uploads



Submitted Date: Easygrants ID: 62	21
Funding Opportunity: Broadband	Applicant Organization:
Technology Opportunities Program	GOVNET LLC
Task: Submit Application - BTOP	Applicant Name:

A. General Application Information

A. General Application Information			
Applicant Information			
Name and Federal ID for Applicant			
DUNS Number			
CCR # (CAGE)			
Legal Business Name	GOVNET LLC		
Point of Contact (POC)			
Alternate POC			
Electronic Business POC			
Alternate Electronic Business POC			

Name and Contact Information of Person to be Contacted on Matters Involving this Application:		
Prefix		
First Name		
Middle Name		
Last Name		
Suffix		
Telephone Number		



Submission to NTIA – Broadband Technology Opportunities Program				
Submitted Date:	Easygrants II	D: 6221		
Funding Opportunity: Bro	oadband	Applicant Org	ganization:	
Technology Opportunities	Program	GOVNET LLC		
Task: Submit Application	- ВТОР	Applicant Nan	ne:	
Fax Number		I		
Email				
Title				
Additional Contact Informati	on of Person to b	e Contacted on Matter	s Involving this A	application:
Project Role	Name		Phone	Email
Secondary Point of Contact				
Environmental Point of Conta	act			
Zii yii Olimentai 1 Olite O1 Colite				
	•			
Organization Classification				

Organization Classification		
Type of Organization	For-profit Entity	
Is the organization a small business?	Yes	
Does the organization meet the definition of a socially and economically disadvantaged small business concern?	No	

Authorized Organizational Repr	esentative
AOR Name	



Submitted Date: Easygrants ID: 62	21
Funding Opportunity: Broadband	Applicant Organization:
Technology Opportunities Program	GOVNET LLC
Task: Submit Application - BTOP	Applicant Name:

Result	Applicant Authorized
--------	----------------------

Project Title and Project Description

Project Title: SACCNet - Arizona Critical Middle Mile

Project Description: The State of Arizona-Counties Communication Network (SACCNet) is a 5-ring microwave and fiber system establishing critical Middle Mile infrastructure across the State. Envisioned for eight (8) years, this project has unprecedented collaboration of public & private entities to provide broadband service of 100-300Mbps to promote public safety, education, health, government and consumer access.

CCI Priority Checklist

The following items were selected from the CCI Priority Checklist:

- 1. This project will deploy Middle Mile broadband infrastructure to community anchor institutions.
- 2. The project will deploy Middle Mile broadband infrastructure and has incorporated a public-private partnership among government, non-profit and for-profits entities, and other key community stakeholders.
- 3. This project will deploy Middle Mile broadband infrastructure in economically distressed areas.
- 4. This project will deploy Middle Mile broadband infrastructure to community colleges.
- 5. This project will deploy Middle Mile broadband infrastructure to public safety entities.
- 6. This project will deploy Middle Mile broadband infrastructure and either includes a Last Mile infrastructure component in unserved or underserved areas or has received commitments from one or more Last Mile broadband service providers to utilize the Middle Mile components. Any Last Mile components in rural areas do not exceed 20% of the total eligible costs of the project.

Comprehensive Community Infrastructure Components

The following items were selected from the Comprehensive Community Infrastructure Components:

Middle Mile



Submitted Date: Easygrants ID: 62	21
Funding Opportunity: Broadband	Applicant Organization:
Technology Opportunities Program	GOVNET LLC
Task: Submit Application - BTOP	Applicant Name:

BIP Applicants

Have you also applied to BIP for funding in the sample proposed funded service area?

> No

If Yes, please provide the project title and Easygrants ID number:

Title of Joint BIP Application:

Easygrants ID:

Other Applications

Is this application being submitted in coordination with any other application being submitted during this round of funding?

No

Easygrants ID	Project Title

If YES, please explain any synergies and/or dependencies between this project and any other applications.

Individual Background Screening

Is the Applicant exempt from the Department of Commerce requirements regarding individual background screening in connection with any award resulting from this Application?

No, Applicant is subject to these requirements

If the answer to the above question is "No," please identify each key individual associated with the Applicant who would be required to complete Form CD-346, "Applicant for Funding Assistance," in connection with any award resulting from this Application:

Name	Title	Employer



Submitted Date: Easygrants ID: 62	21
Funding Opportunity: Broadband	Applicant Organization:
Technology Opportunities Program	GOVNET LLC
Task: Submit Application - BTOP	Applicant Name:

B. Executive Summary, Project Purpose and Benefits

Essay Question

Executive Summary of the proposed project:

The Opportunity -

Compounding Arizona's recession is the fact that AZ also lags the nation in broadband adoption due to decrepit infrastructure, little competition, and remote terrain resulting in large un/under served areas. GovNET proposes creation of a sustainable Middle Mile project entitled "SACCNet" (State of Arizona Counties Communication Network). SACCNet is a state of the art 5-ring microwave & fiber network providing 100-300Mbps broadband service to 130 service areas and more than 281 public safety and community anchor institutions. BTOP capital investment funding in the SACCNet project will foster economic recovery in broadband poor markets and allow anchor institutions to meet their civic responsibilities. This project creates jobs, improves public safety, and brings broadband service to community anchor institutions across the state -- including community colleges, medical/healthcare facilities, schools, libraries, and universities. SACCNet is a public/private partnership focused on broadband deployment to economically distressed areas in un/under served areas, and has firm commitments from Last Mile providers to use its Middle Mile components. The opportunity also exists to interconnect with adjacent tribal networks, including the recent BTOP award to the Navajo Nation Tribal Utility Authority.

General Description of Service Areas -

The SACCNet project will create 321 new statewide broadband interconnection points in 130 service areas – 14 unserved, 92 underserved, 24 served, and will provide 266 community anchor institutions with 100-300Mbps connectivity. Community interconnection access points will provide local carriers greater cost-effective capacity at rates allowing greater expansion of



Submitted Date: Easygrants ID: 62	21
Funding Opportunity: Broadband	Applicant Organization:
Technology Opportunities Program	GOVNET LLC
Task: Submit Application - BTOP	Applicant Name:

broadband to the consumer. Metro Phoenix and Tucson represent 80% of the population and the remaining 20% is spread out over 90% of the state "s vast-rugged terrain. The SACCNet project focuses on un/under served rural areas of the state with an innovative microwave solution that is the only cost-effective way to reach these rural populations to improve education, healthcare, and economic opportunities. The entire project will cover 88,000 square miles.

Households and Businesses Passed -

GovNET's statewide network will have the ability to provide middle mile service to over 1,067,941 people in 481,033 rural households and 25,986 rural businesses.

Community Anchor Institutions -

The SACCNet project brings together state and county governments, public safety, schools, libraries, community colleges, universities, non-profit e-health assoc, and private partners to a common goal of ubiquitous broadband. Please see Sections 8 and 18.6 for 20 "Letters of Support" for SACCNet. GovNET has long-term facility lease agreements with 197 schools and libraries to provide broadband and create centrally located community interconnection points.

Proposed Services and Applications -

SACCNet offers services for critical public safety needs and improved expansion. SACCNet supports multiple networks that: (1)creates a statewide interoperable emergency services network for all 1st Responders and connects fire, police and 911 dispatch per Homeland Security mandates; (2)delivers scalable broadband to Last Mile providers in un/under served areas; (3)provides 100-300Mbps high speed broadband directly to schools, libraries, community colleges, county and state govt; (4)improves healthcare health information exchange (HIE), HD imagery, doc transport, and fail-safe communications. SACCNet will enhance connectivity of computers purchased from BTOP Round One PCC Award to the Arizona State Libraries. Community anchor institutions and public safety will have access to flexible and upgradeable applications and services including: (a)up to 2 Gbps BB speed across the state with interconnection at any point, node, or location; (b)secure MPLS IP intRanet service for municipal, state and federal govt agencies; (c) PtP Ethernet; (d)dedicated PtP DS1 for all service types including cellular backhaul; (e)continuous real-time streaming video for VTC, broadcast video, etc.; (f)Co-Lo services and facilities for last mile providers in virtually every rural market in the state.

Non-discrimination and Interconnection -



Submitted Date: Easygrants ID: 62	21
Funding Opportunity: Broadband	Applicant Organization:
Technology Opportunities Program	GOVNET LLC
Task: Submit Application - BTOP	Applicant Name:

GovNET operates as a carrier of carriers and will remain a Middle Mile provider. GovNET is compliant with the non-discrimination and interconnection obligations required by the Federal Communications Commission and the ARRA. Our policy is publicly posted at bottom of our website homepage: www.govnet.net .

Type of Broadband System -

The proposed SACCNet includes an all encompassing statewide, self-healing, digital microwave backbone network establishing a dynamic infrastructure where none currently exist. The proposed Middle Mile infrastructure will consist of five interconnected SONET/native IP Rings with 55 backbone/hub sites, creating a total of 321 networked sites/interconnection points/access points that overlay the entire state. The network will provide access points in virtually every part of the state. It is technologically neutral, allowing both government and commercial customers to securely connect and immediately reap benefits. Once in place, additional interconnected rings will be possible to link individual tribal networks in Arizona. Conversations have occurred with the telecom providers in the Navajo Nation, San Carlos Apache, Tohono O'odham, and Hualapai Indian Reservations. The SACCNet project feels strongly about working with tribal entities to facilitate broadband expansion and economic opportunities to all populations.

Qualifications -
Strong,
experienced leadership combined with a diverse, talented staff, and existing agreements

experienced leadership combined with a diverse, talented staff, and existing agreements sustaining the financial viability of the project, make GovNET highly qualified to successfully implement, sustain and grow this proposed network.



Submitted Date: Easygrants ID: 62	21
Funding Opportunity: Broadband	Applicant Organization:
Technology Opportunities Program	GOVNET LLC
Task: Submit Application - BTOP	Applicant Name:

Infrastructure Cost -

The total cost to build this critical statewide infrastructure is \$51 million. GovNET is supplying \$12 million dollars in matching funds, or a 24% match. Extensive experience in similar large projects resulting in significant vendor discounts has caused GovNET to achieve substantial project cost reductions to the benefit of all stakeholders.

Expected Subscriber Projections -

The 130 proposed funded service areas include >266 community anchor institutions, 15 county seats/governments, 20 node last mile WISP providers, and 212 cellular/telco node (last mile) providers. All will benefit from new broadband middle mile options, but the SACCNet business case is sustained with very modest wholesale take rates. The project focuses on providing interconnection points un/under served areas.

Jobs Created or Saved -

Using the White House Council of Economic Advisors methodology, a funding award for SACCNet will create 543 job-years over 3 yr (348 direct and indirect job-years and 195 induced job-years). At least 90 job-years will be direct corporate employment at GovNET in administration, customer support, network operations and maintenance, sales and marketing, financial and reporting compliance, and overall corporate operations. Another 255 annual job years will come from indirect effects, while still an additional 195 job-years are estimated from induced effects of awarding SACCNet.

Substantial local and national economic stimulus benefits will result from the sheer volume of elements necessary to create a statewide network of this size, which include massive tower fabrication, radio equipment, microwave dishes, site preparation, cement companies, surveying and geotechnical reporting, environmental review and compliance.

Project purpose:

Currently, Arizona's communication infrastructure is a disparate mix of single-strand, often unprotected, unconnected fiber paths that cross many price tariff regions, making communication challenging and more expensive the farther it extends from the state's urban centers. The vision of the State of Arizona Counties Communication Network (SACCNet) has been to create a statewide infrastructure for improved government communication and expanded access for at risk populations has been in development for 8 years and yet unable to come to fruition for funding reasons.



Submitted Date: Easygrants ID: 62	21
Funding Opportunity: Broadband	Applicant Organization:
Technology Opportunities Program	GOVNET LLC
Task: Submit Application - BTOP	Applicant Name:

GovNET, via the SACCNet project, is proposing an innovative broadband microwave network that solves the previous implementation challenges and is an effective solution enthusiastically supported all partners and anchor institutions including state, county and local governments, libraries, schools, healthcare, and struggling last mile providers in Arizona. In fact, the original goals of the SACCNet project are aligned with the statutory goals outlined in the BTOP program – there simply has not been adequate and sustainable funding to overcome the challenges that prevented implementation.

The SACCNet project has four primary purposes: (a) creation of a 1st response Emergency Services network between all 15 County Governments, State Emergency Services, and Department of Homeland Security to prepare for and manage incidents in real-time (Statutory Purpose - #4); (b) delivery of cost-effective middle mile broadband services to Anchor Institutions throughout the State, integrating interconnection points for last mile providers to expand broadband to at risk un-served & under-served communities (Statutory Purpose - #1, #2 & #3); (c) leverage technology (i.e. video, voice & data) via broadband to provide training to government agencies and 1st Responders without removing them from the communities, depleting necessary resources and adding costs to travel budgets (Statutory Purpose - #4); (d) a public/private partnership capable of meshing goals of key stakeholders along with commercial applications to bolster local market job creation and economic stability (Statutory Purpose - #5).

SACCNet is

designated as a "Statewide Strategic Communication Initiative", that recognizes the significance of having this infrastructure in place and authorizes state and local governments to commit resources for implementation, such as existing tower assets and buildings, which ultimately reduces capital cost of project and inherently increases collaboration.

The SACCNet project solution will also positively impact the recent BTOP Round 1 Public Computer Center (PCC) Grant awarded to the Arizona State Library, Archives and Public Records. SACCNet is the highly anticipated broadband middle mile connectivity required for the additional computer equipment purchased to meet consumer demand in the public libraries throughout the State.



Submitted Date: Easygrants ID: 62	21
Funding Opportunity: Broadband	Applicant Organization:
Technology Opportunities Program	GOVNET LLC
Task: Submit Application - BTOP	Applicant Name:

Task: Submit Application - BTOP	Applicant Name:
Arizona Governor"s Recovery office to promothe resources at the local libraries – project tithe broadband network is crucial in these un-serve	s are now completed online. SACCNet is a key
unemployment compared to the national avera development and economic stability by openin business opportunities, improving the level of	economically distressed by both net income and ages. Broadband promotes commercial ag up un-served and underserved markets for new local education, and providing a greater scope of public safety agencies that enhance quality of life
We believe the SACCNet project comprehens the funding program.	ively achieves all five of the statutory purposes of
Recovery Act and Other Governmental Collaboration	on:
first, truly statewide communication freeway. enormous synergy will be created to support F Specifically, an award for SACCNet will leve	de of other Recovery Act programs to access the Currently this infrastructure does not exist, but Recovery Act money already expended. rage Round 1 BTOP Infrastructure award to the infrastructure, and Arizona State Libraries PPC



Submitted Date: Easygrants ID: 62	21
Funding Opportunity: Broadband	Applicant Organization:
Technology Opportunities Program	GOVNET LLC
Task: Submit Application - BTOP	Applicant Name:
Eit with DTOD CCI Drionities:	
Fit with BTOP CCI Priorities:	
#2) SACCNet is true public-private partnersl	hip,



Submitted Date: Easygrants ID: 62	21
Funding Opportunity: Broadband	Applicant Organization:
Technology Opportunities Program	GOVNET LLC
Task: Submit Application - BTOP	Applicant Name:

GovNET has a

sincere commitment to a partnership that takes on the challenges to solve public issues. #

- 3) Per recent federal statistics from Bureaus of Labor and Economic Analysis, Arizona currently has 12 of 15 Counties, or more than 75% of the state, that are considered "economically distressed areas" in BOTH income levels and unemployment levels exceeding the national averages. Yuma County, along the Mexican border has upwards of a 14% unemployment rate. An award to SACCNet will promote local economic growth and job creation throughout the State.
- #4) SACCNet will deploy broadband to 14 underserved community college campuses in Arizona. Several community colleges have their own internal network system between branches, but lack access to greater capacity thus effectively limiting their utilization.

Please see attached letter of need from Dr. Rufus Glasper, Chairman - Arizona Community Colleges Presidents" Council.

- # 5) The core vision of SACCNet has been to create a statewide interoperability network among all 15 Counties to carry emergency services, 911, Police & Fire dispatch, and
- Innovative technology now allows multi-purposing of the same network assets to bring broadband throughout the state to unserved and underserved libraries, school, community colleges, rural hospitals and Last Mile Providers in need of greater capacity.
- # 6) An important strategic initiative of the State of Arizona is to improve broadband service in unserved and underserved areas. SACCNet is the critical missing link to provide better access and capacity to local Last Mile Providers in these markets and bolster economic livelihood. Please see Section 18.6 for letters of need from Last Mile providers. The project will affect 14 unserved markets and 92 underserved markets.
- #7) The SACCNet project has a non-federal cost match of 22%, just under \$ 12 million dollars.

Is the applicant seeking a waiver of the Buy American provision pursuant to section x.Q of the NOFA?

> No

Is the applicant deliquent on any federal debt?

No

If Yes, justification for deliquency:



Submitted Date: Easygrants ID: 62	21
Funding Opportunity: Broadband	Applicant Organization:
Technology Opportunities Program	GOVNET LLC
Task: Submit Application - BTOP	Applicant Name:

Are you seeking a waiver of any requirement set forth in the NOFA that is not mandated by statute or applicable law?

> No

Is the applicant a current recipient of a grant or loan from RUS?

> No

C. Partners

Are you partnering with any other key institutions, organizations, or other entities for this project?

> Yes

If YES, key partners are listed below:

Address 1: 100 N. 15th Avenue Address 2: Suite 440

Address 3: City: Phoenix State: Arizona Zip Code: 85007

Organization: State of Arizona / Government Information Technology Agency

Organization Type: State or State Agency

Small business: No

Socially and economically disadvantaged small business concern: No

Address 1: 1700 W. Washington, Suite # 200

Address 2: Address 3: City: Phoenix State: Arizona Zip Code: 85007



Submitted Date: Easygrants ID: 62	21
Funding Opportunity: Broadband	Applicant Organization:
Technology Opportunities Program	GOVNET LLC
Task: Submit Application - BTOP	Applicant Name:

Organization: Arizona State Library, Archives and Public Records

Organization Type: State or State Agency

Small business: No

Socially and economically disadvantaged small business concern: No

Address 1: 1901 W. Washington Street

Address 2: Suite 100

Address 3: City: Phoenix State: Arizona Zip Code: 85009

Organization: County Supervisors Association Organization Type: County Government

Small business: No

Socially and economically disadvantaged small business concern: No

Address 1: 1910 W. Jefferson

Address 2: Address 3: City: Phoenix State: Arizona Zip Code: 85009

Organization: Arizona Association of County School Superintendents

Organization Type: County Government

Small business: No

Socially and economically disadvantaged small business concern: No

Address 1: 100 N. 15th Avenue

Address 2: Suite 400

Address 3:



Submitted Date: Easygrants ID: 62	21
Funding Opportunity: Broadband	Applicant Organization:
Technology Opportunities Program	GOVNET LLC
Task: Submit Application - BTOP	Applicant Name:

City: Phoenix State: Arizona Zip Code: 85007

Organization: Arizona Department of Administration

Organization Type: State or State Agency

Small business: No

Socially and economically disadvantaged small business concern: No

Address 1:
Address 2:
Address 3:
City: Phoenix
State: Arizona
Zip Code:

Organization:
Organization Type:
Small business: No

Socially and economically disadvantaged small business concern: No

Address 1: 1077 N. Highland Avenue Address 2: P.O. Box 210073

Address 3: City: Tucson State: Arizona Zip Code: 85721

Organization: University of Arizona Organization Type: Non-profit Institution

Small business: No

Socially and economically disadvantaged small business concern: No



Submitted Date: Easygrants ID: 62	21
Funding Opportunity: Broadband	Applicant Organization:
Technology Opportunities Program	GOVNET LLC
Task: Submit Application - BTOP	Applicant Name:

Address 1: 2411 West 14th Street

Address 2: Address 3: City: Tempe State: Arizona Zip Code: 85281

Organization: Arizona Community College President's Council

Organization Type: State or State Agency

Small business: No

Socially and economically disadvantaged small business concern: No

Address 1: 1820 W. Washington

Address 2: Address 3: City: Phoenix State: Arizona Zip Code: 85007

Organization: League of Arizona Cities and Towns

Organization Type: State or State Agency

Small business: No

Socially and economically disadvantaged small business concern: No

Address 1: 810 W. Bethany Home Road

Address 2: Address 3: City: Phoenix State: Arizona Zip Code: 85013

Organization: Arizona Health-e Connection Organization Type: State or State Agency

Small business: No

Socially and economically disadvantaged small business concern: No



Submitted Date: Easygrants ID: 62	21
Funding Opportunity: Broadband	Applicant Organization:
Technology Opportunities Program	GOVNET LLC
Task: Submit Application - BTOP	Applicant Name:

Address 1: 1905 W. Washington St. Suite 100

Address 2: Address 3: City: Phoenix State: Arizona Zip Code: 85009

Organization: Coconino County

Organization Type: County Government

Small business: No

Socially and economically disadvantaged small business concern: No

Address 1: 1910 West Jefferson

Address 2: Address 3: City: Phoenix State: Arizona Zip Code: 85009

Organization: Arizona Association of Counties Organization Type: County Government

Small business: No

Socially and economically disadvantaged small business concern: No

Address 1: PO Box 4092

Address 2: Address 3: City: Flagstaff State: Arizona Zip Code: 86011

Organization: Northern Arizona University Organization Type: State or State Agency

Small business: No



Submitted Date: Easygrants ID: 62	21
Funding Opportunity: Broadband	Applicant Organization:
Technology Opportunities Program	GOVNET LLC
Task: Submit Application - BTOP	Applicant Name:

Socially and economically disadvantaged small business concern: No

Address 1: 211 W. Aspen Ave

Address 2: Address 3: City: Flagstaff State: Arizona Zip Code: 86001

Organization: City of Flagstaff

Organization Type: City or Township Government

Small business: No

Socially and economically disadvantaged small business concern: No

Address 1: 211 West Aspen Avenue

Address 2: Address 3: City: Flagstaff State: Arizona Zip Code: 86001

Organization: City of Flagstaff

Organization Type: City or Township Government

Small business: No

Socially and economically disadvantaged small business concern: No

Address 1: 10105 E. Via Linda, Suite 386

Address 2: Address 3: City: Scottsdale State: Arizona Zip Code: 85258




Submitted Date: Easygrants ID: 62	21
Funding Opportunity: Broadband	Applicant Organization:
Technology Opportunities Program	GOVNET LLC
Task: Submit Application - BTOP	Applicant Name:

Small business: Yes

Socially and economically disadvantaged small business concern: No

Description of the involvement of the partners listed above in the project.

The SACCNet project has received unprecedented collaboration in its development. Strong and strategic partnerships have arisen from recognizing the mutual goals and commitments from key stakeholders who are dedicated to the project success. A public-private partnership brings together the best and often complimentary elements that may hamper a single entity attempting to accomplish the same goal.





Submitted Date: Easygrants ID: 62	21
Funding Opportunity: Broadband	Applicant Organization:
Technology Opportunities Program	GOVNET LLC
Task: Submit Application - BTOP	Applicant Name:

service to the un-served & under served consumers. Broadband expansion is a strategic initiative of the State of Arizona and GITA, which has been fully integrated into the SACCNet project and purpose. Libraries have a critical and growing need for broadband. Unfortunately many of Arizona's libraries have limited access and/or find it cost-prohibitive to provide. This current economic climate has resulted in more consumers using libraries to access the internet to find jobs, gain additional education, or connect to government services. In the state of Arizona, SACCNet is the means to resolve a compounding problem. Rural schools will have the same access and choices as metro schools. E-rate funding will be used for ongoing access sustainability. GovNET embraces the synergy made possible by working with the policy organization along with meshing standards and applications to provide the optimum solution. University of Arizona (U of A) is a key partner in the SACCNet project in many aspects. The educational content that can be created and delivered by U of A on SACCNet would benefit the K-12 schools, community colleges, libraries, teachers and consumer.



Submitted Date: Easygrants ID: 62	21
Funding Opportunity: Broadband	Applicant Organization:
Technology Opportunities Program	GOVNET LLC
Task: Submit Application - BTOP	Applicant Name:

D. Congressional Districts

Applicant Headquarters

Arizona

Project Service States

Arizona

Project Service Areas

Arizona - 1

Arizona - 2

Arizona - 3

Arizona - 4

Arizona - 5

Arizona - 6

Arizona - 7

Arizona - 8

Will any portion of your proposed project serve federally recognized tribal entities?

> Yes



Submitted Date: Easygrants ID: 62	21
Funding Opportunity: Broadband	Applicant Organization:
Technology Opportunities Program	GOVNET LLC
Task: Submit Application - BTOP	Applicant Name:

Indicate each federally recognized tribal entity your proposed project will serve.



Have you consulted with each of the federally recognized tribal entities identified above?

> Yes

E. Service Area Details

Is the applicant seeking a waiver for providing less than 100% coverage of a service area?

> No

Project Details

Service Area Type: Middle Mile Service Area Name: Bisbee

Rural Classification of the Last Mile Service Area: Rural

Service Status of the Last Mile Service Area: Underserved

If Service Status is "Underserved" please select at least one applicable option from this list.

The rate of broadband subscribership for the proposed funded service area is 40% of households or less.

Total Square Miles in Service Area: 5

Total Population in Proposed Service Area: 6,090
Total Number of Households in Service Area: 3,316
Total Number of Businesses in Service Area: 137

Total Number of Community Anchor Institutions and Public Safety Entities in Proposed Funded Service

Area: 4 Unemployment Rate in the Service Area: 7



Submitted Date: Easygrants ID: 62	21
Funding Opportunity: Broadband	Applicant Organization:
Technology Opportunities Program	GOVNET LLC
Task: Submit Application - BTOP	Applicant Name:

Median Income in the Service Area: 29,890

Estimated Percentage of Households with Access to Broadband: 60 Estimated Percentage of Households Subscribing to Broadband: 34

Service Area Type: Middle Mile Service Area Name: Black Canyon

Rural Classification of the Last Mile Service Area: Rural

Service Status of the Last Mile Service Area: Underserved

If Service Status is "Underserved" please select at least one applicable option from this list.

The rate of broadband subscribership for the proposed funded service area is 40% of households or less.

Total Square Miles in Service Area: 20

Total Population in Proposed Service Area: 2,967
Total Number of Households in Service Area: 1,241
Total Number of Businesses in Service Area: 54

Total Number of Community Anchor Institutions and Public Safety Entities in Proposed Funded Service

Area: 1
Unemployment Rate in the Service Area: 9
Median Income in the Service Area: 27,620

Estimated Percentage of Households with Access to Broadband: 60 Estimated Percentage of Households Subscribing to Broadband: 34

Service Area Type: Middle Mile Service Area Name: Bowie

Rural Classification of the Last Mile Service Area: Rural

Service Status of the Last Mile Service Area: Unserved

If Service Status is "Underserved" please select at least one applicable option from this list.

Total Square Miles in Service Area: 290

Total Population in Proposed Service Area: 706
Total Number of Households in Service Area: 333
Total Number of Businesses in Service Area: 9



Submitted Date: Easygrants ID: 62	21
Funding Opportunity: Broadband	Applicant Organization:
Technology Opportunities Program	GOVNET LLC
Task: Submit Application - BTOP	Applicant Name:

Total Number of Community Anchor Institutions and Public Safety Entities in Proposed Funded Service

Area: 1
Unemployment Rate in the Service Area: 7
Median Income in the Service Area: 29,890

Estimated Percentage of Households with Access to Broadband: 10 Estimated Percentage of Households Subscribing to Broadband: 6

Service Area Type: Middle Mile Service Area Name: Camp Verde

Rural Classification of the Last Mile Service Area: Rural

Service Status of the Last Mile Service Area: Underserved

If Service Status is "Underserved" please select at least one applicable option from this list.

The rate of broadband subscribership for the proposed funded service area is 40% of households or less.

Total Square Miles in Service Area: 43

Total Population in Proposed Service Area: 9,451
Total Number of Households in Service Area: 3,969
Total Number of Businesses in Service Area: 129

Total Number of Community Anchor Institutions and Public Safety Entities in Proposed Funded Service

Area: 2
Unemployment Rate in the Service Area: 9
Median Income in the Service Area: 27,620

Estimated Percentage of Households with Access to Broadband: 60 Estimated Percentage of Households Subscribing to Broadband: 34

Service Area Type:Middle MileService Area Name:Clarkdale

Rural Classification of the Last Mile Service Area: Rural

Service Status of the Last Mile Service Area: Underserved

If Service Status is "Underserved" please select at least one applicable option from this list.

The rate of broadband subscribership for the proposed funded service area is 40% of households or less.



Submitted Date: Easygrants ID: 62	21
Funding Opportunity: Broadband	Applicant Organization:
Technology Opportunities Program	GOVNET LLC
Task: Submit Application - BTOP	Applicant Name:

Total Square Miles in Service Area: 8

Total Population in Proposed Service Area: 3,422
Total Number of Households in Service Area: 1,546
Total Number of Businesses in Service Area: 44

Total Number of Community Anchor Institutions and Public Safety Entities in Proposed Funded Service

Area: 1
Unemployment Rate in the Service Area: 9
Median Income in the Service Area: 27,620

Estimated Percentage of Households with Access to Broadband: 60 Estimated Percentage of Households Subscribing to Broadband: 34

Service Area Type:Middle MileService Area Name:Clay Springs

Rural Classification of the Last Mile Service Area: Rural

Service Status of the Last Mile Service Area: Unserved

If Service Status is "Underserved" please select at least one applicable option from this list.

Total Square Miles in Service Area: 79

Total Population in Proposed Service Area: 658
Total Number of Households in Service Area: 267
Total Number of Businesses in Service Area: 8

Total Number of Community Anchor Institutions and Public Safety Entities in Proposed Funded Service

Area: 1
Unemployment Rate in the Service Area: 15
Median Income in the Service Area: 20,369

Estimated Percentage of Households with Access to Broadband: 25 Estimated Percentage of Households Subscribing to Broadband: 14

Service Area Type: Middle Mile Service Area Name: Clifton

Rural Classification of the Last Mile Service Area: Rural

Service Status of the Last Mile Service Area: Underserved



Submitted Date: Easygrants ID: 62	21
Funding Opportunity: Broadband	Applicant Organization:
Technology Opportunities Program	GOVNET LLC
Task: Submit Application - BTOP	Applicant Name:

If Service Status is "Underserved" please select at least one applicable option from this list.

The rate of broadband subscribership for the proposed funded service area is 40% of households or less.

Total Square Miles in Service Area: 15

Total Population in Proposed Service Area: 2,596
Total Number of Households in Service Area: 1,087
Total Number of Businesses in Service Area: 13

Total Number of Community Anchor Institutions and Public Safety Entities in Proposed Funded Service

Area: 1
Unemployment Rate in the Service Area: 16
Median Income in the Service Area: 31,227

Estimated Percentage of Households with Access to Broadband: 60 Estimated Percentage of Households Subscribing to Broadband: 34

Service Area Type: Middle Mile Service Area Name: Colorado City

Rural Classification of the Last Mile Service Area: Rural

Service Status of the Last Mile Service Area: Underserved

If Service Status is "Underserved" please select at least one applicable option from this list.

No more than 50% of the households in the proposed funded service area have access to facilities-based, terrestrial broadband service at greater than the minimum broadband transmission speed;

Total Square Miles in Service Area: 11

Total Population in Proposed Service Area: 3,334
Total Number of Households in Service Area: 457
Total Number of Businesses in Service Area: 7

Total Number of Community Anchor Institutions and Public Safety Entities in Proposed Funded Service

Area: 2

Unemployment Rate in the Service Area: 10 Median Income in the Service Area: 23,908

Estimated Percentage of Households with Access to Broadband: 50 Estimated Percentage of Households Subscribing to Broadband: 29



Submitted Date: Easygrants ID: 62	21
Funding Opportunity: Broadband	Applicant Organization:
Technology Opportunities Program	GOVNET LLC
Task: Submit Application - BTOP	Applicant Name:

Service Area Type: Middle Mile Service Area Name: Congress

Rural Classification of the Last Mile Service Area: Rural

Service Status of the Last Mile Service Area: Underserved

If Service Status is "Underserved" please select at least one applicable option from this list.

The rate of broadband subscribership for the proposed funded service area is 40% of households or less.

Total Square Miles in Service Area: 38

Total Population in Proposed Service Area: 1,717
Total Number of Households in Service Area: 821
Total Number of Businesses in Service Area: 34

Total Number of Community Anchor Institutions and Public Safety Entities in Proposed Funded Service

Area: 1
Unemployment Rate in the Service Area: 9
Median Income in the Service Area: 27,620

Estimated Percentage of Households with Access to Broadband: 50 Estimated Percentage of Households Subscribing to Broadband: 29

Service Area Type: Middle Mile Service Area Name: Coolidge

Rural Classification of the Last Mile Service Area: Rural

Service Status of the Last Mile Service Area: Underserved

If Service Status is "Underserved" please select at least one applicable option from this list.

No more than 50% of the households in the proposed funded service area have access to facilities-based, terrestrial broadband service at greater than the minimum broadband transmission speed;

Total Square Miles in Service Area: 5

Total Population in Proposed Service Area: 7,786
Total Number of Households in Service Area: 3,212
Total Number of Businesses in Service Area: 110

Total Number of Community Anchor Institutions and Public Safety Entities in Proposed Funded Service

Area: 3 Unemployment Rate in the Service Area: 11



Submitted Date: Easygrants ID: 62	21
Funding Opportunity: Broadband	Applicant Organization:
Technology Opportunities Program	GOVNET LLC
Task: Submit Application - BTOP	Applicant Name

Median Income in the Service Area: 22,975

Estimated Percentage of Households with Access to Broadband: 70 Estimated Percentage of Households Subscribing to Broadband: 40

Service Area Type: Middle Mile Service Area Name: Cordes Lakes

Rural Classification of the Last Mile Service Area: Rural

Service Status of the Last Mile Service Area: Underserved

If Service Status is "Underserved" please select at least one applicable option from this list.

The rate of broadband subscribership for the proposed funded service area is 40% of households or less.

Total Square Miles in Service Area: 11

Total Population in Proposed Service Area: 2,058
Total Number of Households in Service Area: 866
Total Number of Businesses in Service Area: 28

Total Number of Community Anchor Institutions and Public Safety Entities in Proposed Funded Service

Area: 1
Unemployment Rate in the Service Area: 9
Median Income in the Service Area: 27,620

Estimated Percentage of Households with Access to Broadband: 50 Estimated Percentage of Households Subscribing to Broadband: 29

Service Area Type: Middle Mile Service Area Name: Cottonwood

Rural Classification of the Last Mile Service Area: Rural

Service Status of the Last Mile Service Area: Underserved

If Service Status is "Underserved" please select at least one applicable option from this list.

The rate of broadband subscribership for the proposed funded service area is 40% of households or less.

Total Square Miles in Service Area: 11

Total Population in Proposed Service Area: 9,179



Submitted Date: Easygrants ID: 62	21
Funding Opportunity: Broadband	Applicant Organization:
Technology Opportunities Program	GOVNET LLC
Task: Submit Application - BTOP	Applicant Name:

Total Number of Households in Service Area: 4,427 Total Number of Businesses in Service Area: 395

Total Number of Community Anchor Institutions and Public Safety Entities in Proposed Funded Service

Area: 4
Unemployment Rate in the Service Area: 9
Median Income in the Service Area: 27,620

Estimated Percentage of Households with Access to Broadband: 60 Estimated Percentage of Households Subscribing to Broadband: 34

Service Area Type: Middle Mile Service Area Name: Crown King

Rural Classification of the Last Mile Service Area: Rural

Service Status of the Last Mile Service Area: Unserved

If Service Status is "Underserved" please select at least one applicable option from this list.

Total Square Miles in Service Area: 65

Total Population in Proposed Service Area: 133
Total Number of Households in Service Area: 341
Total Number of Businesses in Service Area: 3

Total Number of Community Anchor Institutions and Public Safety Entities in Proposed Funded Service

Area: 1
Unemployment Rate in the Service Area: 9
Median Income in the Service Area: 27,620

Estimated Percentage of Households with Access to Broadband: 10 Estimated Percentage of Households Subscribing to Broadband: 6

Service Area Type:Middle MileService Area Name:Douglas

Rural Classification of the Last Mile Service Area: Rural

Service Status of the Last Mile Service Area: Underserved

If Service Status is "Underserved" please select at least one applicable option from this list.

No more than 50% of the households in the proposed funded service area have access to facilities-based, terrestrial broadband service at greater than the minimum broadband transmission speed;



Submitted Date: Easygrants ID: 62	21
Funding Opportunity: Broadband	Applicant Organization:
Technology Opportunities Program	GOVNET LLC
Task: Submit Application - BTOP	Applicant Name:

Total Square Miles in Service Area: 8

Total Population in Proposed Service Area: 14,312
Total Number of Households in Service Area: 5,186
Total Number of Businesses in Service Area: 187

Total Number of Community Anchor Institutions and Public Safety Entities in Proposed Funded Service

Area: 5
Unemployment Rate in the Service Area: 7
Median Income in the Service Area: 29,890

Estimated Percentage of Households with Access to Broadband: 60 Estimated Percentage of Households Subscribing to Broadband: 34

Service Area Type: Middle Mile Service Area Name: Duncan

Rural Classification of the Last Mile Service Area: Rural

Service Status of the Last Mile Service Area: Underserved

If Service Status is "Underserved" please select at least one applicable option from this list.

The rate of broadband subscribership for the proposed funded service area is 40% of households or less.

Total Square Miles in Service Area: 3

Total Population in Proposed Service Area: 812
Total Number of Households in Service Area: 384
Total Number of Businesses in Service Area: 51

Total Number of Community Anchor Institutions and Public Safety Entities in Proposed Funded Service

Area: 1
Unemployment Rate in the Service Area: 16
Median Income in the Service Area: 31,227

Estimated Percentage of Households with Access to Broadband: 50 Estimated Percentage of Households Subscribing to Broadband: 29

Service Area Type:Middle MileService Area Name:Eagar



Submitted Date: Easygrants ID: 62	21
Funding Opportunity: Broadband	Applicant Organization:
Technology Opportunities Program	GOVNET LLC
Task: Submit Application - BTOP	Applicant Name:

Rural Classification of the Last Mile Service Area: Rural

Service Status of the Last Mile Service Area: Underserved

If Service Status is "Underserved" please select at least one applicable option from this list.

The rate of broadband subscribership for the proposed funded service area is 40% of households or less.

Total Square Miles in Service Area: 11

Total Population in Proposed Service Area: 4,033
Total Number of Households in Service Area: 1,713
Total Number of Businesses in Service Area: 57

Total Number of Community Anchor Institutions and Public Safety Entities in Proposed Funded Service

Area: 2
Unemployment Rate in the Service Area: 15
Median Income in the Service Area: 20,689

Estimated Percentage of Households with Access to Broadband: 60 Estimated Percentage of Households Subscribing to Broadband: 34

Service Area Type: Middle Mile Service Area Name: Elfida

Rural Classification of the Last Mile Service Area: Rural

Service Status of the Last Mile Service Area: Unserved

If Service Status is "Underserved" please select at least one applicable option from this list.

Total Square Miles in Service Area: 335

Total Population in Proposed Service Area: 1,366
Total Number of Households in Service Area: 341
Total Number of Businesses in Service Area: 39

Total Number of Community Anchor Institutions and Public Safety Entities in Proposed Funded Service

Area: 1
Unemployment Rate in the Service Area: 7
Median Income in the Service Area: 29,890

Estimated Percentage of Households with Access to Broadband: 10 Estimated Percentage of Households Subscribing to Broadband: 6



Submitted Date: Easygrants ID: 62	21
Funding Opportunity: Broadband	Applicant Organization:
Technology Opportunities Program	GOVNET LLC
Task: Submit Application - BTOP	Applicant Name

Service Area Type: Middle Mile Service Area Name: Aguila

Rural Classification of the Last Mile Service Area: Rural

Service Status of the Last Mile Service Area: Unserved

If Service Status is "Underserved" please select at least one applicable option from this list.

Total Square Miles in Service Area: 167

Total Population in Proposed Service Area: 1,064
Total Number of Households in Service Area: 468
Total Number of Businesses in Service Area: 25

Total Number of Community Anchor Institutions and Public Safety Entities in Proposed Funded Service

Area: 2
Unemployment Rate in the Service Area: 8
Median Income in the Service Area: 36,135

Estimated Percentage of Households with Access to Broadband: 10 Estimated Percentage of Households Subscribing to Broadband: 6

Service Area Type: Middle Mile Service Area Name: Ajo

Rural Classification of the Last Mile Service Area: Rural

Service Status of the Last Mile Service Area: Underserved

If Service Status is "Underserved" please select at least one applicable option from this list.

The rate of broadband subscribership for the proposed funded service area is 40% of households or less.

Total Square Miles in Service Area: 28

Total Population in Proposed Service Area: 3,705
Total Number of Households in Service Area: 2,485
Total Number of Businesses in Service Area: 56

Total Number of Community Anchor Institutions and Public Safety Entities in Proposed Funded Service

Area: 2
Unemployment Rate in the Service Area: 8
Median Income in the Service Area: 31,755

Estimated Percentage of Households with Access to Broadband: 45 Estimated Percentage of Households Subscribing to Broadband: 26



Submitted Date: Easygrants ID: 62	21
Funding Opportunity: Broadband	Applicant Organization:
Technology Opportunities Program	GOVNET LLC
Task: Submit Application - BTOP	Applicant Name:

Service Area Type:

Service Area Name:

Alpine

Alpine

Rural Classification of the Last Mile Service Area: Rural

Service Status of the Last Mile Service Area: Underserved

If Service Status is "Underserved" please select at least one applicable option from this list.

No more than 50% of the households in the proposed funded service area have access to facilities-based, terrestrial broadband service at greater than the minimum broadband transmission speed;

Total Square Miles in Service Area: 87

Total Population in Proposed Service Area: 256
Total Number of Households in Service Area: 656
Total Number of Businesses in Service Area: 52

Total Number of Community Anchor Institutions and Public Safety Entities in Proposed Funded Service

Area: 1
Unemployment Rate in the Service Area: 15
Median Income in the Service Area: 20,689

Estimated Percentage of Households with Access to Broadband: 50 Estimated Percentage of Households Subscribing to Broadband: 29

Service Area Type: Middle Mile
Service Area Name: Apache Junction

Rural Classification of the Last Mile Service Area: Non-Rural Service Status of the Last Mile Service Area: Served

If Service Status is "Underserved" please select at least one applicable option from this list.

Total Square Miles in Service Area: 34

Total Population in Proposed Service Area: 31,541
Total Number of Households in Service Area: 22,443
Total Number of Businesses in Service Area: 327

Total Number of Community Anchor Institutions and Public Safety Entities in Proposed Funded Service

Area: 2



Submitted Date: Easygrants ID: 62	21
Funding Opportunity: Broadband	Applicant Organization:
Technology Opportunities Program	GOVNET LLC
Task: Submit Application - BTOP	Applicant Name:

Unemployment Rate in the Service Area: 11
Median Income in the Service Area: 22,975

Estimated Percentage of Households with Access to Broadband: 75
Estimated Percentage of Households Subscribing to Broadband: 43

Service Area Type: Middle Mile Service Area Name: Arlington

Rural Classification of the Last Mile Service Area: Rural

Service Status of the Last Mile Service Area: Underserved

If Service Status is "Underserved" please select at least one applicable option from this list.

The rate of broadband subscribership for the proposed funded service area is 40% of households or less.

Total Square Miles in Service Area: 132

Total Population in Proposed Service Area: 470
Total Number of Households in Service Area: 184
Total Number of Businesses in Service Area: 10

Total Number of Community Anchor Institutions and Public Safety Entities in Proposed Funded Service

Area: 1
Unemployment Rate in the Service Area: 8
Median Income in the Service Area: 36,135

Estimated Percentage of Households with Access to Broadband: 40 Estimated Percentage of Households Subscribing to Broadband: 23

Service Area Type: Middle Mile Service Area Name: Arivaca

Rural Classification of the Last Mile Service Area: Rural

Service Status of the Last Mile Service Area: Unserved

If Service Status is "Underserved" please select at least one applicable option from this list.

Total Square Miles in Service Area: 142

Total Population in Proposed Service Area: 909
Total Number of Households in Service Area: 550



Submitted Date: Easygrants ID: 62	21
Funding Opportunity: Broadband	Applicant Organization:
Technology Opportunities Program	GOVNET LLC
Task: Submit Application - BTOP	Applicant Name:

Total Number of Businesses in Service Area:

Total Number of Community Anchor Institutions and Public Safety Entities in Proposed Funded Service

Area: **Unemployment Rate in the Service Area: Median Income in the Service Area:** 31,755

Estimated Percentage of Households with Access to Broadband: 10 **Estimated Percentage of Households Subscribing to Broadband:**

Service Area Type: Middle Mile Service Area Name: Arizona City

Rural Classification of the Last Mile Service Area: Rural

Service Status of the Last Mile Service Area: Underserved

If Service Status is "Underserved" please select at least one applicable option from this list.

The rate of broadband subscribership for the proposed funded service area is 40% of households or less.

Total Square Miles in Service Area:

Total Population in Proposed Service Area: 4,385 **Total Number of Households in Service Area:** 1,770 **Total Number of Businesses in Service Area:**

Total Number of Community Anchor Institutions and Public Safety Entities in Proposed Funded Service

Area: 1 **Unemployment Rate in the Service Area:** 11 22,975 **Median Income in the Service Area:**

Estimated Percentage of Households with Access to Broadband: 50 Estimated Percentage of Households Subscribing to Broadband: 29

Service Area Type: Middle Mile Service Area Name: Ash Fork

Rural Classification of the Last Mile Service Area: Rural

Service Status of the Last Mile Service Area: Unserved

If Service Status is "Underserved" please select at least one applicable option from this list.



Submitted Date: Easygrants ID: 62	21
Funding Opportunity: Broadband	Applicant Organization:
Technology Opportunities Program	GOVNET LLC
Task: Submit Application - BTOP	Applicant Name

Total Square Miles in Service Area: 2

Total Population in Proposed Service Area: 457
Total Number of Households in Service Area: 109
Total Number of Businesses in Service Area: 10

Total Number of Community Anchor Institutions and Public Safety Entities in Proposed Funded Service

Area: 2
Unemployment Rate in the Service Area: 9
Median Income in the Service Area: 27,620

Estimated Percentage of Households with Access to Broadband: 10 Estimated Percentage of Households Subscribing to Broadband: 6

Service Area Type: Middle Mile Service Area Name: Avondale

Rural Classification of the Last Mile Service Area: Non-Rural Service Status of the Last Mile Service Area: Served

If Service Status is "Underserved" please select at least one applicable option from this list.

Total Square Miles in Service Area: 7

Total Population in Proposed Service Area: 5,995
Total Number of Households in Service Area: 1,941
Total Number of Businesses in Service Area: 40

Total Number of Community Anchor Institutions and Public Safety Entities in Proposed Funded Service

Area: 1
Unemployment Rate in the Service Area: 8

Unemployment Rate in the Service Area: 8
Median Income in the Service Area: 36,135

Estimated Percentage of Households with Access to Broadband: 100 Estimated Percentage of Households Subscribing to Broadband: 57

Service Area Type: Middle Mile Service Area Name: Bagdad

Rural Classification of the Last Mile Service Area: Rural

Service Status of the Last Mile Service Area: Underserved

If Service Status is "Underserved" please select at least one applicable option from this list.



Submitted Date: Easygrants ID: 62	21
Funding Opportunity: Broadband	Applicant Organization:
Technology Opportunities Program	GOVNET LLC
Task: Submit Application - BTOP	Applicant Name

The rate of broadband subscribership for the proposed funded service area is 40% of households or less.

Total Square Miles in Service Area: 8

Total Population in Proposed Service Area: 1,578
Total Number of Households in Service Area: 568
Total Number of Businesses in Service Area: 31

Total Number of Community Anchor Institutions and Public Safety Entities in Proposed Funded Service

Area: 2
Unemployment Rate in the Service Area: 9
Median Income in the Service Area: 27,620

Estimated Percentage of Households with Access to Broadband: 60 Estimated Percentage of Households Subscribing to Broadband: 34

Service Area Type: Middle Mile Service Area Name: Beaver Dam

Rural Classification of the Last Mile Service Area: Rural

Service Status of the Last Mile Service Area: Underserved

If Service Status is "Underserved" please select at least one applicable option from this list.

The rate of broadband subscribership for the proposed funded service area is 40% of households or less.

Total Square Miles in Service Area: 49

Total Population in Proposed Service Area: 1,053
Total Number of Households in Service Area: 696
Total Number of Businesses in Service Area: 32

Total Number of Community Anchor Institutions and Public Safety Entities in Proposed Funded Service

Area: 1
Unemployment Rate in the Service Area: 10
Median Income in the Service Area: 23,908

Estimated Percentage of Households with Access to Broadband: 50 Estimated Percentage of Households Subscribing to Broadband: 29

Service Area Type: Middle Mile



Submitted Date: Easygrants ID: 62	21
Funding Opportunity: Broadband	Applicant Organization:
Technology Opportunities Program	GOVNET LLC
Task: Submit Application - BTOP	Applicant Name:

Service Area Name: Benson

Rural Classification of the Last Mile Service Area: Rural

Service Status of the Last Mile Service Area: Underserved

If Service Status is "Underserved" please select at least one applicable option from this list.

The rate of broadband subscribership for the proposed funded service area is 40% of households or less.

Total Square Miles in Service Area: 36

Total Population in Proposed Service Area: 4,711
Total Number of Households in Service Area: 2,822
Total Number of Businesses in Service Area: 125

Total Number of Community Anchor Institutions and Public Safety Entities in Proposed Funded Service

Area: 5
Unemployment Rate in the Service Area: 7
Median Income in the Service Area: 29,890

Estimated Percentage of Households with Access to Broadband: 60 Estimated Percentage of Households Subscribing to Broadband: 34

Service Area Type: Middle Mile Service Area Name: Buckeye

Rural Classification of the Last Mile Service Area: Non-Rural Service Status of the Last Mile Service Area: Served

If Service Status is "Underserved" please select at least one applicable option from this list.

Total Square Miles in Service Area: 146

Total Population in Proposed Service Area: 6,537
Total Number of Households in Service Area: 2,344
Total Number of Businesses in Service Area: 84

Total Number of Community Anchor Institutions and Public Safety Entities in Proposed Funded Service

Area: 1
Unemployment Rate in the Service Area: 8
Median Income in the Service Area: 36,135

Estimated Percentage of Households with Access to Broadband: 100 Estimated Percentage of Households Subscribing to Broadband: 57



Submitted Date: Easygrants ID: 62	21
Funding Opportunity: Broadband	Applicant Organization:
Technology Opportunities Program	GOVNET LLC
Task: Submit Application - BTOP	Applicant Name:

Service Area Type: Middle Mile
Service Area Name: Bullhead City

Rural Classification of the Last Mile Service Area: Non-Rural Service Status of the Last Mile Service Area: Served

If Service Status is "Underserved" please select at least one applicable option from this list.

Total Square Miles in Service Area: 46

Total Population in Proposed Service Area: 33,769
Total Number of Households in Service Area: 18,430
Total Number of Businesses in Service Area: 503

Total Number of Community Anchor Institutions and Public Safety Entities in Proposed Funded Service

Area: 4
Unemployment Rate in the Service Area: 10
Median Income in the Service Area: 23,908

Estimated Percentage of Households with Access to Broadband: 70 Estimated Percentage of Households Subscribing to Broadband: 40

Service Area Type: Middle Mile Service Area Name: Casa Grande

Rural Classification of the Last Mile Service Area: Non-Rural

Service Status of the Last Mile Service Area: Underserved

If Service Status is "Underserved" please select at least one applicable option from this list.

The rate of broadband subscribership for the proposed funded service area is 40% of households or less.

Total Square Miles in Service Area: 48

Total Population in Proposed Service Area: 25,224
Total Number of Households in Service Area: 11,041
Total Number of Businesses in Service Area: 560

Total Number of Community Anchor Institutions and Public Safety Entities in Proposed Funded Service

Area: 4
Unemployment Rate in the Service Area: 11
Median Income in the Service Area: 22.975

Estimated Percentage of Households with Access to Broadband: 60



Submitted Date: Easygrants ID: 62	21
Funding Opportunity: Broadband	Applicant Organization:
Technology Opportunities Program	GOVNET LLC
Task: Submit Application - BTOP	Applicant Name:

Estimated Percentage of Households Subscribing to Broadband: 34

Service Area Type: Middle Mile Service Area Name: Chino Valley

Rural Classification of the Last Mile Service Area: Rural

Service Status of the Last Mile Service Area: Underserved

If Service Status is "Underserved" please select at least one applicable option from this list.

The rate of broadband subscribership for the proposed funded service area is 40% of households or less.

Total Square Miles in Service Area: 19

Total Population in Proposed Service Area: 7,835
Total Number of Households in Service Area: 3,256
Total Number of Businesses in Service Area: 131

Total Number of Community Anchor Institutions and Public Safety Entities in Proposed Funded Service

Area: 2
Unemployment Rate in the Service Area: 9
Median Income in the Service Area: 27.620

Estimated Percentage of Households with Access to Broadband: 70 Estimated Percentage of Households Subscribing to Broadband: 40

Service Area Type: Middle Mile Service Area Name: Dateland

Rural Classification of the Last Mile Service Area: Rural

Service Status of the Last Mile Service Area: Unserved

If Service Status is "Underserved" please select at least one applicable option from this list.

Total Square Miles in Service Area: 307

Total Population in Proposed Service Area: 852
Total Number of Households in Service Area: 334
Total Number of Businesses in Service Area: 53

Total Number of Community Anchor Institutions and Public Safety Entities in Proposed Funded Service

Area: 2



Submitted Date: Easygrants ID: 62	21
Funding Opportunity: Broadband	Applicant Organization:
Technology Opportunities Program	GOVNET LLC
Task: Submit Application - BTOP	Applicant Name:

Unemployment Rate in the Service Area: 20 Median Income in the Service Area: 21,925

Estimated Percentage of Households with Access to Broadband: 10 Estimated Percentage of Households Subscribing to Broadband: 6

Service Area Type: Middle Mile Service Area Name: Eloy

Rural Classification of the Last Mile Service Area: Rural

Service Status of the Last Mile Service Area: Underserved

If Service Status is "Underserved" please select at least one applicable option from this list.

The rate of broadband subscribership for the proposed funded service area is 40% of households or less.

Total Square Miles in Service Area: 72

Total Population in Proposed Service Area: 10,375
Total Number of Households in Service Area: 2,734
Total Number of Businesses in Service Area: 60

Total Number of Community Anchor Institutions and Public Safety Entities in Proposed Funded Service

Area: 2
Unemployment Rate in the Service Area: 11
Median Income in the Service Area: 22,975

Estimated Percentage of Households with Access to Broadband: 50 Estimated Percentage of Households Subscribing to Broadband: 29

Service Area Type: Middle Mile Service Area Name: Florence

Rural Classification of the Last Mile Service Area: Rural

Service Status of the Last Mile Service Area: Underserved

If Service Status is "Underserved" please select at least one applicable option from this list.

The rate of broadband subscribership for the proposed funded service area is 40% of households or less.

Total Square Miles in Service Area: 8



Submitted Date: Easygrants ID: 62	21
Funding Opportunity: Broadband	Applicant Organization:
Technology Opportunities Program	GOVNET LLC
Task: Submit Application - BTOP	Applicant Name:

Total Population in Proposed Service Area: 17,054
Total Number of Households in Service Area: 3,216
Total Number of Businesses in Service Area: 55

Total Number of Community Anchor Institutions and Public Safety Entities in Proposed Funded Service

Area: 4
Unemployment Rate in the Service Area: 11
Median Income in the Service Area: 22,975

Estimated Percentage of Households with Access to Broadband: 70 Estimated Percentage of Households Subscribing to Broadband: 40

Service Area Type:Middle MileService Area Name:Forest Lakes

Rural Classification of the Last Mile Service Area: Rural

Service Status of the Last Mile Service Area: Underserved

If Service Status is "Underserved" please select at least one applicable option from this list.

No more than 50% of the households in the proposed funded service area have access to facilities-based, terrestrial broadband service at greater than the minimum broadband transmission speed;

Total Square Miles in Service Area: 221

Total Population in Proposed Service Area: 226
Total Number of Households in Service Area: 916
Total Number of Businesses in Service Area: 7

Total Number of Community Anchor Institutions and Public Safety Entities in Proposed Funded Service

Area: 1
Unemployment Rate in the Service Area: 9
Median Income in the Service Area: 31.855

Estimated Percentage of Households with Access to Broadband: 50 Estimated Percentage of Households Subscribing to Broadband: 29

Service Area Type: Middle Mile Service Area Name: Fort Thomas

Rural Classification of the Last Mile Service Area: Rural

Service Status of the Last Mile Service Area: Underserved



Submitted Date: Easygrants ID: 62	21
Funding Opportunity: Broadband	Applicant Organization:
Technology Opportunities Program	GOVNET LLC
Task: Submit Application - BTOP	Applicant Name:

If Service Status is "Underserved" please select at least one applicable option from this list.

The rate of broadband subscribership for the proposed funded service area is 40% of households or less.

Total Square Miles in Service Area: 83

Total Population in Proposed Service Area: 443
Total Number of Households in Service Area: 181
Total Number of Businesses in Service Area: 5

Total Number of Community Anchor Institutions and Public Safety Entities in Proposed Funded Service

Area: 1
Unemployment Rate in the Service Area: 13

Median Income in the Service Area: 13

Median Income in the Service Area: 22,049

Estimated Percentage of Households with Access to Broadband: 50 Estimated Percentage of Households Subscribing to Broadband: 29

Service Area Type: Middle Mile Service Area Name: Fountain Hills

Rural Classification of the Last Mile Service Area: Non-Rural Service Status of the Last Mile Service Area: Served

If Service Status is "Underserved" please select at least one applicable option from this list.

Total Square Miles in Service Area: 18

Total Population in Proposed Service Area: 20,235
Total Number of Households in Service Area: 10,491
Total Number of Businesses in Service Area: 440

Total Number of Community Anchor Institutions and Public Safety Entities in Proposed Funded Service

Area:

Unemployment Rate in the Service Area: 8
Median Income in the Service Area: 36,135

Estimated Percentage of Households with Access to Broadband: 90 Estimated Percentage of Households Subscribing to Broadband: 51

Service Area Type: Middle Mile



Submitted Date: Easygrants ID: 62	21
Funding Opportunity: Broadband	Applicant Organization:
Technology Opportunities Program	GOVNET LLC
Task: Submit Application - BTOP	Applicant Name:

Service Area Name: Fredonia

Rural Classification of the Last Mile Service Area: Rural

Service Status of the Last Mile Service Area: Underserved

If Service Status is "Underserved" please select at least one applicable option from this list.

No more than 50% of the households in the proposed funded service area have access to facilities-based, terrestrial broadband service at greater than the minimum broadband transmission speed;

Total Square Miles in Service Area: 7

Total Population in Proposed Service Area: 1,036
Total Number of Households in Service Area: 455
Total Number of Businesses in Service Area: 41

Total Number of Community Anchor Institutions and Public Safety Entities in Proposed Funded Service

Area: 2
Unemployment Rate in the Service Area: 9
Median Income in the Service Area: 31,855

Estimated Percentage of Households with Access to Broadband: 50 Estimated Percentage of Households Subscribing to Broadband: 29

Service Area Type: Middle Mile Service Area Name: Ft. Mcdowell

Rural Classification of the Last Mile Service Area: Rural

Service Status of the Last Mile Service Area: Underserved

If Service Status is "Underserved" please select at least one applicable option from this list.

The rate of broadband subscribership for the proposed funded service area is 40% of households or less.

Total Square Miles in Service Area: 313

Total Population in Proposed Service Area: 935
Total Number of Households in Service Area: 2
Total Number of Businesses in Service Area: 320

Total Number of Community Anchor Institutions and Public Safety Entities in Proposed Funded Service

Area: 1
Unemployment Rate in the Service Area: 8
Median Income in the Service Area: 36.135

Estimated Percentage of Households with Access to Broadband: 50



Submitted Date: Easygrants ID: 62	21
Funding Opportunity: Broadband	Applicant Organization:
Technology Opportunities Program	GOVNET LLC
Task: Submit Application - BTOP	Applicant Name:

Estimated Percentage of Households Subscribing to Broadband: 29

Service Area Type: Middle Mile Service Area Name: Gila Bend

Rural Classification of the Last Mile Service Area: Rural

Service Status of the Last Mile Service Area: Underserved

If Service Status is "Underserved" please select at least one applicable option from this list.

The rate of broadband subscribership for the proposed funded service area is 40% of households or less.

Total Square Miles in Service Area: 23

Total Population in Proposed Service Area: 1,980
Total Number of Households in Service Area: 766
Total Number of Businesses in Service Area: 49

Total Number of Community Anchor Institutions and Public Safety Entities in Proposed Funded Service

Area: 3 Unemployment Rate in the Service Area: 8 Median Income in the Service Area: 36,135

Estimated Percentage of Households with Access to Broadband: 50 Estimated Percentage of Households Subscribing to Broadband: 29

Service Area Type: Middle Mile Service Area Name: Globe

Rural Classification of the Last Mile Service Area: Rural

Service Status of the Last Mile Service Area: Underserved

If Service Status is "Underserved" please select at least one applicable option from this list.

No more than 50% of the households in the proposed funded service area have access to facilities-based, terrestrial broadband service at greater than the minimum broadband transmission speed;

Total Square Miles in Service Area: 18

Total Population in Proposed Service Area: 7,486 Total Number of Households in Service Area: 3,172



Submitted Date: Easygrants ID: 62	21
Funding Opportunity: Broadband	Applicant Organization:
Technology Opportunities Program	GOVNET LLC
Task: Submit Application - BTOP	Applicant Name:

Total Number of Businesses in Service Area: 206

Total Number of Community Anchor Institutions and Public Safety Entities in Proposed Funded Service

Area: 5
Unemployment Rate in the Service Area: 10
Median Income in the Service Area: 26,227

Estimated Percentage of Households with Access to Broadband: 80 Estimated Percentage of Households Subscribing to Broadband: 46

Service Area Type: Middle Mile

Service Area Name: Grand Canyon Village

Rural Classification of the Last Mile Service Area: Rural

Service Status of the Last Mile Service Area: Underserved

If Service Status is "Underserved" please select at least one applicable option from this list.

The rate of broadband subscribership for the proposed funded service area is 40% of households or less.

Total Square Miles in Service Area: 13

Total Population in Proposed Service Area: 1,460
Total Number of Households in Service Area: 651
Total Number of Businesses in Service Area: 45

Total Number of Community Anchor Institutions and Public Safety Entities in Proposed Funded Service

Area: 2
Unemployment Rate in the Service Area: 9
Median Income in the Service Area: 31,855

Estimated Percentage of Households with Access to Broadband: 50 Estimated Percentage of Households Subscribing to Broadband: 29

Service Area Type: Middle Mile Service Area Name: Green Valley

Rural Classification of the Last Mile Service Area: Rural

Service Status of the Last Mile Service Area: Underserved

If Service Status is "Underserved" please select at least one applicable option from this list.

No more than 50% of the households in the proposed funded service area have access to facilities-based,



Submitted Date: Easygrants ID: 62	21
Funding Opportunity: Broadband	Applicant Organization:
Technology Opportunities Program	GOVNET LLC
Task: Submit Application - BTOP	Applicant Name:

terrestrial broadband service at greater than the minimum broadband transmission speed;

Total Square Miles in Service Area: 26

Total Population in Proposed Service Area: 17,283
Total Number of Households in Service Area: 13,263
Total Number of Businesses in Service Area: 360

Total Number of Community Anchor Institutions and Public Safety Entities in Proposed Funded Service

Area: 2
Unemployment Rate in the Service Area: 8
Median Income in the Service Area: 31,755

Estimated Percentage of Households with Access to Broadband: 60 Estimated Percentage of Households Subscribing to Broadband: 34

Service Area Type: Middle Mile Service Area Name: Hayden

Rural Classification of the Last Mile Service Area: Rural

Service Status of the Last Mile Service Area: Underserved

If Service Status is "Underserved" please select at least one applicable option from this list.

No more than 50% of the households in the proposed funded service area have access to facilities-based, terrestrial broadband service at greater than the minimum broadband transmission speed;

Total Square Miles in Service Area:

Total Population in Proposed Service Area: 892
Total Number of Households in Service Area: 334
Total Number of Businesses in Service Area: 13

Total Number of Community Anchor Institutions and Public Safety Entities in Proposed Funded Service

Area: 1
Unemployment Rate in the Service Area: 10
Median Income in the Service Area: 26,227

Estimated Percentage of Households with Access to Broadband: 50 Estimated Percentage of Households Subscribing to Broadband: 29



Submitted Date: Easygrants ID: 62	21
Funding Opportunity: Broadband	Applicant Organization:
Technology Opportunities Program	GOVNET LLC
Task: Submit Application - BTOP	Applicant Name:

Service Area Type: Middle Mile Service Area Name: Heber

Rural Classification of the Last Mile Service Area: Rural

Service Status of the Last Mile Service Area: Underserved

If Service Status is "Underserved" please select at least one applicable option from this list.

The rate of broadband subscribership for the proposed funded service area is 40% of households or less.

Total Square Miles in Service Area: 7

Total Population in Proposed Service Area: 2,722
Total Number of Households in Service Area: 1,154
Total Number of Businesses in Service Area: 82

Total Number of Community Anchor Institutions and Public Safety Entities in Proposed Funded Service

Area: 2
Unemployment Rate in the Service Area: 15
Median Income in the Service Area: 20,369

Estimated Percentage of Households with Access to Broadband: 65 Estimated Percentage of Households Subscribing to Broadband: 37

Service Area Type: Middle Mile Service Area Name: Holbrook

Rural Classification of the Last Mile Service Area: Rural

Service Status of the Last Mile Service Area: Underserved

If Service Status is "Underserved" please select at least one applicable option from this list.

The rate of broadband subscribership for the proposed funded service area is 40% of households or less.

Total Square Miles in Service Area: 15

Total Population in Proposed Service Area: 4,917
Total Number of Households in Service Area: 1,906
Total Number of Businesses in Service Area: 107

Total Number of Community Anchor Institutions and Public Safety Entities in Proposed Funded Service

Area: 3 Unemployment Rate in the Service Area: 15 Median Income in the Service Area: 20,369

Estimated Percentage of Households with Access to Broadband: 70



Submitted Date: Easygrants ID: 62	21
Funding Opportunity: Broadband	Applicant Organization:
Technology Opportunities Program	GOVNET LLC
Task: Submit Application - BTOP	Applicant Name:

Estimated Percentage of Households Subscribing to Broadband: 40

Service Area Type: Middle Mile
Service Area Name: Huachuca City

Rural Classification of the Last Mile Service Area: Rural

Service Status of the Last Mile Service Area: Underserved

If Service Status is "Underserved" please select at least one applicable option from this list.

The rate of broadband subscribership for the proposed funded service area is 40% of households or less.

Total Square Miles in Service Area: 3

Total Population in Proposed Service Area: 1,751
Total Number of Households in Service Area: 844
Total Number of Businesses in Service Area: 30

Total Number of Community Anchor Institutions and Public Safety Entities in Proposed Funded Service

Area: 1
Unemployment Rate in the Service Area: 7
Median Income in the Service Area: 29.890

Estimated Percentage of Households with Access to Broadband: 60 Estimated Percentage of Households Subscribing to Broadband: 34

Service Area Type: Middle Mile Service Area Name: Jerome

Rural Classification of the Last Mile Service Area: Rural

Service Status of the Last Mile Service Area: Underserved

If Service Status is "Underserved" please select at least one applicable option from this list.

The rate of broadband subscribership for the proposed funded service area is 40% of households or less.

Total Square Miles in Service Area: 1

Total Population in Proposed Service Area: 329
Total Number of Households in Service Area: 215
Total Number of Businesses in Service Area: 63



Submitted Date: Easygrants ID: 62	21
Funding Opportunity: Broadband	Applicant Organization:
Technology Opportunities Program	GOVNET LLC
Task: Submit Application - BTOP	Applicant Name:

Total Number of Community Anchor Institutions and Public Safety Entities in Proposed Funded Service

Area: 1
Unemployment Rate in the Service Area: 9
Median Income in the Service Area: 27,620

Estimated Percentage of Households with Access to Broadband: 60 Estimated Percentage of Households Subscribing to Broadband: 34

Service Area Type: Middle Mile Service Area Name: Joseph City

Rural Classification of the Last Mile Service Area: Rural

Service Status of the Last Mile Service Area: Unserved

If Service Status is "Underserved" please select at least one applicable option from this list.

Total Square Miles in Service Area: 243

Total Population in Proposed Service Area: 173
Total Number of Households in Service Area: 66
Total Number of Businesses in Service Area: 5

Total Number of Community Anchor Institutions and Public Safety Entities in Proposed Funded Service

Area: 1
Unemployment Rate in the Service Area: 15
Median Income in the Service Area: 20,369

Estimated Percentage of Households with Access to Broadband: 50 Estimated Percentage of Households Subscribing to Broadband: 29

Service Area Type: Middle Mile Service Area Name: Kearny

Rural Classification of the Last Mile Service Area: Rural

Service Status of the Last Mile Service Area: Underserved

If Service Status is "Underserved" please select at least one applicable option from this list.

The rate of broadband subscribership for the proposed funded service area is 40% of households or less.

Total Square Miles in Service Area: 3



Submitted Date: Easygrants ID: 62	21
Funding Opportunity: Broadband	Applicant Organization:
Technology Opportunities Program	GOVNET LLC
Task: Submit Application - BTOP	Applicant Name:

Total Population in Proposed Service Area: 2,249
Total Number of Households in Service Area: 873
Total Number of Businesses in Service Area: 50

Total Number of Community Anchor Institutions and Public Safety Entities in Proposed Funded Service

Area: 2
Unemployment Rate in the Service Area: 11
Median Income in the Service Area: 22,975

Estimated Percentage of Households with Access to Broadband: 50 Estimated Percentage of Households Subscribing to Broadband: 29

Service Area Type: Middle Mile Service Area Name: Kingman

Rural Classification of the Last Mile Service Area: Non-Rural Service Status of the Last Mile Service Area: Served

If Service Status is "Underserved" please select at least one applicable option from this list.

Total Square Miles in Service Area: 30

Total Population in Proposed Service Area:20,069Total Number of Households in Service Area:8,604Total Number of Businesses in Service Area:560

Total Number of Community Anchor Institutions and Public Safety Entities in Proposed Funded Service

Area: 5
Unemployment Rate in the Service Area: 10
Median Income in the Service Area: 23,908

Estimated Percentage of Households with Access to Broadband: 75
Estimated Percentage of Households Subscribing to Broadband: 43

Service Area Type: Middle Mile
Service Area Name: Lake Havasu City

Rural Classification of the Last Mile Service Area: Non-Rural Service Status of the Last Mile Service Area: Served

If Service Status is "Underserved" please select at least one applicable option from this list.



Submitted Date: Easygrants ID: 62	21
Funding Opportunity: Broadband	Applicant Organization:
Technology Opportunities Program	GOVNET LLC
Task: Submit Application - BTOP	Applicant Name:

Total Square Miles in Service Area: 43

Total Population in Proposed Service Area: 41,938
Total Number of Households in Service Area: 23,018
Total Number of Businesses in Service Area: 1,050

Total Number of Community Anchor Institutions and Public Safety Entities in Proposed Funded Service

Area: 4
Unemployment Rate in the Service Area: 10
Median Income in the Service Area: 23,908

Estimated Percentage of Households with Access to Broadband: 70 Estimated Percentage of Households Subscribing to Broadband: 40

Service Area Type: Middle Mile Service Area Name: Mammoth

Rural Classification of the Last Mile Service Area: Rural

Service Status of the Last Mile Service Area: Underserved

If Service Status is "Underserved" please select at least one applicable option from this list.

No more than 50% of the households in the proposed funded service area have access to facilities-based, terrestrial broadband service at greater than the minimum broadband transmission speed;

Total Square Miles in Service Area: 1

Total Population in Proposed Service Area: 1,762
Total Number of Households in Service Area: 697
Total Number of Businesses in Service Area: 25

Total Number of Community Anchor Institutions and Public Safety Entities in Proposed Funded Service

Area: 1
Unemployment Rate in the Service Area: 11
Median Income in the Service Area: 22,975

Estimated Percentage of Households with Access to Broadband: 50 Estimated Percentage of Households Subscribing to Broadband: 29

Service Area Type: Middle Mile Service Area Name: Marana

Rural Classification of the Last Mile Service Area: Rural



Submitted Date: Easygrants ID: 62	21
Funding Opportunity: Broadband	Applicant Organization:
Technology Opportunities Program	GOVNET LLC
Task: Submit Application - BTOP	Applicant Name:

Service Status of the Last Mile Service Area: Underserved

If Service Status is "Underserved" please select at least one applicable option from this list.

The rate of broadband subscribership for the proposed funded service area is 40% of households or less.

Total Square Miles in Service Area: 74

Total Population in Proposed Service Area: 13,556
Total Number of Households in Service Area: 5,702
Total Number of Businesses in Service Area: 338

Total Number of Community Anchor Institutions and Public Safety Entities in Proposed Funded Service

Area: 2

Unemployment Rate in the Service Area: 8
Median Income in the Service Area: 31,755

Estimated Percentage of Households with Access to Broadband: 10 Estimated Percentage of Households Subscribing to Broadband: 6

Service Area Type: Middle Mile Service Area Name: Maricopa

Rural Classification of the Last Mile Service Area: Rural

Service Status of the Last Mile Service Area: Underserved

If Service Status is "Underserved" please select at least one applicable option from this list.

The rate of broadband subscribership for the proposed funded service area is 40% of households or less.

Total Square Miles in Service Area: 4

Total Population in Proposed Service Area: 1,040
Total Number of Households in Service Area: 329
Total Number of Businesses in Service Area: 17

Total Number of Community Anchor Institutions and Public Safety Entities in Proposed Funded Service

Area: 2
Unemployment Rate in the Service Area: 11
Median Income in the Service Area: 22,975

Estimated Percentage of Households with Access to Broadband: 60 Estimated Percentage of Households Subscribing to Broadband: 34



Submitted Date: Easygrants ID: 62	21
Funding Opportunity: Broadband	Applicant Organization:
Technology Opportunities Program	GOVNET LLC
Task: Submit Application - BTOP	Applicant Name:

Service Area Type: Middle Mile Service Area Name: Mayer

Rural Classification of the Last Mile Service Area: Rural

Service Status of the Last Mile Service Area: Underserved

If Service Status is "Underserved" please select at least one applicable option from this list.

The rate of broadband subscribership for the proposed funded service area is 40% of households or less.

Total Square Miles in Service Area: 20

Total Population in Proposed Service Area: 1,408
Total Number of Households in Service Area: 585
Total Number of Businesses in Service Area: 26

Total Number of Community Anchor Institutions and Public Safety Entities in Proposed Funded Service

Area: 2
Unemployment Rate in the Service Area: 9
Median Income in the Service Area: 27,620

Estimated Percentage of Households with Access to Broadband: 60 Estimated Percentage of Households Subscribing to Broadband: 34

Service Area Type:Middle MileService Area Name:McNary

Rural Classification of the Last Mile Service Area: Rural

Service Status of the Last Mile Service Area: Underserved

If Service Status is "Underserved" please select at least one applicable option from this list.

The rate of broadband subscribership for the proposed funded service area is 40% of households or less.

Total Square Miles in Service Area: 191

Total Population in Proposed Service Area: 370
Total Number of Households in Service Area: 243
Total Number of Businesses in Service Area: 10

Total Number of Community Anchor Institutions and Public Safety Entities in Proposed Funded Service

Area: 1 Unemployment Rate in the Service Area: 16



Submitted Date: Easygrants ID: 62	21
Funding Opportunity: Broadband	Applicant Organization:
Technology Opportunities Program	GOVNET LLC
Task: Submit Application - BTOP	Applicant Name:

Median Income in the Service Area: 20,689

Estimated Percentage of Households with Access to Broadband: 40 Estimated Percentage of Households Subscribing to Broadband: 23

Service Area Type: Middle Mile Service Area Name: Miami

Rural Classification of the Last Mile Service Area: Rural

Service Status of the Last Mile Service Area: Underserved

If Service Status is "Underserved" please select at least one applicable option from this list.

The rate of broadband subscribership for the proposed funded service area is 40% of households or less.

Total Square Miles in Service Area: 1

Total Population in Proposed Service Area: 1,936
Total Number of Households in Service Area: 930
Total Number of Businesses in Service Area: 43

Total Number of Community Anchor Institutions and Public Safety Entities in Proposed Funded Service

Area: 2
Unemployment Rate in the Service Area: 10
Median Income in the Service Area: 26,227

Estimated Percentage of Households with Access to Broadband: 60 Estimated Percentage of Households Subscribing to Broadband: 34

Service Area Type: Middle Mile
Service Area Name: Mohave Valley

Rural Classification of the Last Mile Service Area: Rural

Service Status of the Last Mile Service Area: Underserved

If Service Status is "Underserved" please select at least one applicable option from this list.

The rate of broadband subscribership for the proposed funded service area is 40% of households or less.

Total Square Miles in Service Area: 35

Total Population in Proposed Service Area: 13,694



Submitted Date: Easygrants ID: 62	21
Funding Opportunity: Broadband	Applicant Organization:
Technology Opportunities Program	GOVNET LLC
Task: Submit Application - BTOP	Applicant Name

Total Number of Households in Service Area: 5,217 Total Number of Businesses in Service Area: 315

Total Number of Community Anchor Institutions and Public Safety Entities in Proposed Funded Service

Area: 2
Unemployment Rate in the Service Area: 10
Median Income in the Service Area: 23,908

Estimated Percentage of Households with Access to Broadband: 50 Estimated Percentage of Households Subscribing to Broadband: 29

Service Area Type: Middle Mile Service Area Name: Morenci

Rural Classification of the Last Mile Service Area: Rural

Service Status of the Last Mile Service Area: Underserved

If Service Status is "Underserved" please select at least one applicable option from this list.

The rate of broadband subscribership for the proposed funded service area is 40% of households or less.

Total Square Miles in Service Area: 1

Total Population in Proposed Service Area: 1,879
Total Number of Households in Service Area: 692
Total Number of Businesses in Service Area: 22

Total Number of Community Anchor Institutions and Public Safety Entities in Proposed Funded Service

Area: 1
Unemployment Rate in the Service Area: 16

Median Income in the Service Area: 16
31,227

Estimated Percentage of Households with Access to Broadband: 60 Estimated Percentage of Households Subscribing to Broadband: 34

Service Area Type: Middle Mile Service Area Name: Morristown

Rural Classification of the Last Mile Service Area: Rural

Service Status of the Last Mile Service Area: Underserved

If Service Status is "Underserved" please select at least one applicable option from this list.



Submitted Date: Easygrants ID: 62	21
Funding Opportunity: Broadband	Applicant Organization:
Technology Opportunities Program	GOVNET LLC
Task: Submit Application - BTOP	Applicant Name:

No more than 50% of the households in the proposed funded service area have access to facilities-based, terrestrial broadband service at greater than the minimum broadband transmission speed;

Total Square Miles in Service Area: 485

Total Population in Proposed Service Area: 1,402
Total Number of Households in Service Area: 753
Total Number of Businesses in Service Area: 16

Total Number of Community Anchor Institutions and Public Safety Entities in Proposed Funded Service

Area: 1
Unemployment Rate in the Service Area: 8
Median Income in the Service Area: 36,135

Estimated Percentage of Households with Access to Broadband: 50 Estimated Percentage of Households Subscribing to Broadband: 29

Service Area Type: Middle Mile
Service Area Name: Nogales
Rural Classification of the Last Mile Service Area: Non-Rural

Rural Classification of the Last Mile Service Area: Non-Rural Service Status of the Last Mile Service Area: Served

If Service Status is "Underserved" please select at least one applicable option from this list.

Total Square Miles in Service Area: 21

Total Population in Proposed Service Area:20,878Total Number of Households in Service Area:6,501Total Number of Businesses in Service Area:533

Total Number of Community Anchor Institutions and Public Safety Entities in Proposed Funded Service

Area: 4
Unemployment Rate in the Service Area: 15
Median Income in the Service Area: 23,744

Estimated Percentage of Households with Access to Broadband: 60 Estimated Percentage of Households Subscribing to Broadband: 34

Service Area Type: Middle Mile Service Area Name: Oracle



Submitted Date: Easygrants ID: 62	21
Funding Opportunity: Broadband	Applicant Organization:
Technology Opportunities Program	GOVNET LLC
Task: Submit Application - BTOP	Applicant Name:

Rural Classification of the Last Mile Service Area: Rural

Service Status of the Last Mile Service Area: Underserved

If Service Status is "Underserved" please select at least one applicable option from this list.

The rate of broadband subscribership for the proposed funded service area is 40% of households or less.

Total Square Miles in Service Area: 11

Total Population in Proposed Service Area: 3,563
Total Number of Households in Service Area: 1,384
Total Number of Businesses in Service Area: 42

Total Number of Community Anchor Institutions and Public Safety Entities in Proposed Funded Service

Area: 2
Unemployment Rate in the Service Area: 11
Median Income in the Service Area: 22,975

Estimated Percentage of Households with Access to Broadband: 25 Estimated Percentage of Households Subscribing to Broadband: 14

Service Area Type: Middle Mile Service Area Name: Oro Valley

Rural Classification of the Last Mile Service Area: Non-Rural Service Status of the Last Mile Service Area: Served

If Service Status is "Underserved" please select at least one applicable option from this list.

Total Square Miles in Service Area: 32

Total Population in Proposed Service Area: 29,700
Total Number of Households in Service Area: 13,946
Total Number of Businesses in Service Area: 311

Total Number of Community Anchor Institutions and Public Safety Entities in Proposed Funded Service

Area: 2
Unemployment Rate in the Service Area: 8
Median Income in the Service Area: 31,755

Estimated Percentage of Households with Access to Broadband: 75
Estimated Percentage of Households Subscribing to Broadband: 43



Submitted Date: Easygrants ID: 62	21
Funding Opportunity: Broadband	Applicant Organization:
Technology Opportunities Program	GOVNET LLC
Task: Submit Application - BTOP	Applicant Name:

Service Area Type: Middle Mile Service Area Name: Page

Rural Classification of the Last Mile Service Area: Rural

Service Status of the Last Mile Service Area: Underserved

If Service Status is "Underserved" please select at least one applicable option from this list.

The rate of broadband subscribership for the proposed funded service area is 40% of households or less.

Total Square Miles in Service Area:

Total Population in Proposed Service Area: 6,809 Total Number of Households in Service Area: 2,606 **Total Number of Businesses in Service Area:** 238

Total Number of Community Anchor Institutions and Public Safety Entities in Proposed Funded Service

Area: **Unemployment Rate in the Service Area: Median Income in the Service Area:** 31,855

Estimated Percentage of Households with Access to Broadband: 50 **Estimated Percentage of Households Subscribing to Broadband:**

Service Area Type: Middle Mile Service Area Name: Chandler

Rural Classification of the Last Mile Service Area: Non-Rural

Service Status of the Last Mile Service Area: Served

If Service Status is "Underserved" please select at least one applicable option from this list.

Total Square Miles in Service Area:

Total Population in Proposed Service Area: 5,595 **Total Number of Households in Service Area:** 1,998 **Total Number of Businesses in Service Area: 78**

Total Number of Community Anchor Institutions and Public Safety Entities in Proposed Funded Service

Area: **Unemployment Rate in the Service Area: Median Income in the Service Area:** 36,135

Estimated Percentage of Households with Access to Broadband: 100 **Estimated Percentage of Households Subscribing to Broadband:** 57



Submitted Date: Easygrants ID: 62	21
Funding Opportunity: Broadband	Applicant Organization:
Technology Opportunities Program	GOVNET LLC
Task: Submit Application - BTOP	Applicant Name:

Service Area Type: Middle Mile Service Area Name: Flagstaff

Rural Classification of the Last Mile Service Area: Non-Rural Service Status of the Last Mile Service Area: Served

If Service Status is "Underserved" please select at least one applicable option from this list.

Total Square Miles in Service Area: 30

Total Population in Proposed Service Area: 26,090 **Total Number of Households in Service Area:** 10,484 **Total Number of Businesses in Service Area:** 838

Total Number of Community Anchor Institutions and Public Safety Entities in Proposed Funded Service

Area: 6 **Unemployment Rate in the Service Area: Median Income in the Service Area:** 31.855

Estimated Percentage of Households with Access to Broadband: 85 **Estimated Percentage of Households Subscribing to Broadband:** 48

Service Area Type: Middle Mile Service Area Name: Gilbert Rural Classification of the Last Mile Service Area: Non-Rural Service Status of the Last Mile Service Area:

If Service Status is "Underserved" please select at least one applicable option from this list.

Total Square Miles in Service Area:

Total Population in Proposed Service Area: 5,089 **Total Number of Households in Service Area:** 1,850 **Total Number of Businesses in Service Area:**

Total Number of Community Anchor Institutions and Public Safety Entities in Proposed Funded Service

Area:

1 **Unemployment Rate in the Service Area: Median Income in the Service Area:** 36,135

Estimated Percentage of Households with Access to Broadband: 100



Submitted Date: Easygrants ID: 62	21
Funding Opportunity: Broadband	Applicant Organization:
Technology Opportunities Program	GOVNET LLC
Task: Submit Application - BTOP	Applicant Name:

Estimated Percentage of Households Subscribing to Broadband:

Service Area Type: Middle Mile Service Area Name: Glendale

Rural Classification of the Last Mile Service Area: Non-Rural Service Status of the Last Mile Service Area:

If Service Status is "Underserved" please select at least one applicable option from this list.

Total Square Miles in Service Area:

Total Population in Proposed Service Area: 4,185 **Total Number of Households in Service Area:** 1,593 **Total Number of Businesses in Service Area:** 58

Total Number of Community Anchor Institutions and Public Safety Entities in Proposed Funded Service

Area:

1 8

Unemployment Rate in the Service Area: Median Income in the Service Area:

36,135 100

Estimated Percentage of Households with Access to Broadband: Estimated Percentage of Households Subscribing to Broadband: 57

Service Area Type: Middle Mile Service Area Name: Mesa Rural Classification of the Last Mile Service Area: Non-Rural Service Status of the Last Mile Service Area:

If Service Status is "Underserved" please select at least one applicable option from this list.

Total Square Miles in Service Area:

Total Population in Proposed Service Area: 2,864 **Total Number of Households in Service Area:** 1,757 **Total Number of Businesses in Service Area:** 63

Total Number of Community Anchor Institutions and Public Safety Entities in Proposed Funded Service

Unemployment Rate in the Service Area: 8 **Median Income in the Service Area:** 36,135



Submitted Date: Easygrants ID: 62	21
Funding Opportunity: Broadband	Applicant Organization:
Technology Opportunities Program	GOVNET LLC
Task: Submit Application - BTOP	Applicant Name:

Estimated Percentage of Households with Access to Broadband: 100 Estimated Percentage of Households Subscribing to Broadband: 57

Service Area Type: Middle Mile Service Area Name: Palo Verde

Rural Classification of the Last Mile Service Area: Rural

Service Status of the Last Mile Service Area: Underserved

If Service Status is "Underserved" please select at least one applicable option from this list.

The rate of broadband subscribership for the proposed funded service area is 40% of households or less.

Total Square Miles in Service Area: 40

Total Population in Proposed Service Area: 4,838
Total Number of Households in Service Area: 1,673
Total Number of Businesses in Service Area: 88

Total Number of Community Anchor Institutions and Public Safety Entities in Proposed Funded Service

Area: 1
Unemployment Rate in the Service Area: 8
Median Income in the Service Area: 36,135

Estimated Percentage of Households with Access to Broadband: 40 Estimated Percentage of Households Subscribing to Broadband: 23

Service Area Type: Middle Mile Service Area Name: Parker

Rural Classification of the Last Mile Service Area: Rural

Service Status of the Last Mile Service Area:

Underserved

If Service Status is "Underserved" please select at least one applicable option from this list.

No more than 50% of the households in the proposed funded service area have access to facilities-based, terrestrial broadband service at greater than the minimum broadband transmission speed;

Total Square Miles in Service Area: 22

Total Population in Proposed Service Area: 3,140



Submitted Date: Easygrants ID: 62	21
Funding Opportunity: Broadband	Applicant Organization:
Technology Opportunities Program	GOVNET LLC
Task: Submit Application - BTOP	Applicant Name:

Total Number of Households in Service Area: 1,157
Total Number of Businesses in Service Area: 140

Total Number of Community Anchor Institutions and Public Safety Entities in Proposed Funded Service

Area: 2
Unemployment Rate in the Service Area: 9
Median Income in the Service Area: 23,744

Estimated Percentage of Households with Access to Broadband: 85 Estimated Percentage of Households Subscribing to Broadband: 48

Service Area Type: Middle Mile Service Area Name: Patagonia

Rural Classification of the Last Mile Service Area: Rural

Service Status of the Last Mile Service Area: Underserved

If Service Status is "Underserved" please select at least one applicable option from this list.

The rate of broadband subscribership for the proposed funded service area is 40% of households or less.

Total Square Miles in Service Area: 1

Total Population in Proposed Service Area: 881
Total Number of Households in Service Area: 498
Total Number of Businesses in Service Area: 33

Total Number of Community Anchor Institutions and Public Safety Entities in Proposed Funded Service

Area: 2

Unemployment Rate in the Service Area: 15
Median Income in the Service Area: 23,744

Estimated Percentage of Households with Access to Broadband: 50 Estimated Percentage of Households Subscribing to Broadband: 29

Service Area Type: Middle Mile Service Area Name: Payson

Rural Classification of the Last Mile Service Area: Rural

Service Status of the Last Mile Service Area: Underserved

If Service Status is "Underserved" please select at least one applicable option from this list.



Submitted Date: Easygrants ID: 62	21
Funding Opportunity: Broadband	Applicant Organization:
Technology Opportunities Program	GOVNET LLC
Task: Submit Application - BTOP	Applicant Name:

The rate of broadband subscribership for the proposed funded service area is 40% of households or less.

Total Square Miles in Service Area: 20

Total Population in Proposed Service Area: 13,620
Total Number of Households in Service Area: 7,033
Total Number of Businesses in Service Area: 376

Total Number of Community Anchor Institutions and Public Safety Entities in Proposed Funded Service

Area: 4
Unemployment Rate in the Service Area: 10
Median Income in the Service Area: 26,227

Estimated Percentage of Households with Access to Broadband: 80 Estimated Percentage of Households Subscribing to Broadband: 46

Service Area Type: Middle Mile Service Area Name: Pearce

Rural Classification of the Last Mile Service Area: Rural

Service Status of the Last Mile Service Area: Underserved

If Service Status is "Underserved" please select at least one applicable option from this list.

The rate of broadband subscribership for the proposed funded service area is 40% of households or less.

Total Square Miles in Service Area: 535

Total Population in Proposed Service Area: 2,104
Total Number of Households in Service Area: 1,306
Total Number of Businesses in Service Area: 60

Total Number of Community Anchor Institutions and Public Safety Entities in Proposed Funded Service

Area: 1
Unemployment Rate in the Service Area: 7
Median Income in the Service Area: 29,890

Estimated Percentage of Households with Access to Broadband: 60 Estimated Percentage of Households Subscribing to Broadband: 34

Service Area Type: Middle Mile



Submitted Date: Easygrants ID: 62	21
Funding Opportunity: Broadband	Applicant Organization:
Technology Opportunities Program	GOVNET LLC
Task: Submit Application - BTOP	Applicant Name:

Service Area Name: Peoria
Rural Classification of the Last Mile Service Area: Non-Rural
Service Status of the Last Mile Service Area: Served

If Service Status is "Underserved" please select at least one applicable option from this list.

Total Square Miles in Service Area: 5

Total Population in Proposed Service Area: 5,204
Total Number of Households in Service Area: 1,702
Total Number of Businesses in Service Area: 46

Total Number of Community Anchor Institutions and Public Safety Entities in Proposed Funded Service

Area:

Unemployment Rate in the Service Area: 8
Median Income in the Service Area: 36,135

Estimated Percentage of Households with Access to Broadband: 100 Estimated Percentage of Households Subscribing to Broadband: 57

Service Area Type: Middle Mile Service Area Name: Phoenix

Rural Classification of the Last Mile Service Area: Non-Rural Service Status of the Last Mile Service Area: Served

If Service Status is "Underserved" please select at least one applicable option from this list.

Total Square Miles in Service Area: 1

Total Population in Proposed Service Area: 1,615
Total Number of Households in Service Area: 496
Total Number of Businesses in Service Area: 25

Total Number of Community Anchor Institutions and Public Safety Entities in Proposed Funded Service

Area: 2

Unemployment Rate in the Service Area: 8
Median Income in the Service Area: 36,135

Estimated Percentage of Households with Access to Broadband: 100 Estimated Percentage of Households Subscribing to Broadband: 57



Submitted Date: Easygrants ID: 62	21
Funding Opportunity: Broadband	Applicant Organization:
Technology Opportunities Program	GOVNET LLC
Task: Submit Application - BTOP	Applicant Name:

Service Area Type: Middle Mile Service Area Name: Pima

Rural Classification of the Last Mile Service Area: Rural

Service Status of the Last Mile Service Area: Underserved

If Service Status is "Underserved" please select at least one applicable option from this list.

The rate of broadband subscribership for the proposed funded service area is 40% of households or less.

Total Square Miles in Service Area: 3

Total Population in Proposed Service Area: 1,989
Total Number of Households in Service Area: 735
Total Number of Businesses in Service Area: 29

Total Number of Community Anchor Institutions and Public Safety Entities in Proposed Funded Service

Area: 2
Unemployment Rate in the Service Area: 13
Median Income in the Service Area: 22,049

Estimated Percentage of Households with Access to Broadband: 50 Estimated Percentage of Households Subscribing to Broadband: 29

Service Area Type: Middle Mile Service Area Name: Pine

Rural Classification of the Last Mile Service Area: Rural

Service Status of the Last Mile Service Area: Underserved

If Service Status is "Underserved" please select at least one applicable option from this list.

The rate of broadband subscribership for the proposed funded service area is 40% of households or less.

Total Square Miles in Service Area: 32

Total Population in Proposed Service Area: 1,931
Total Number of Households in Service Area: 882
Total Number of Businesses in Service Area: 36

Total Number of Community Anchor Institutions and Public Safety Entities in Proposed Funded Service

Area: 1
Unemployment Rate in the Service Area: 10
Median Income in the Service Area: 26,227

Estimated Percentage of Households with Access to Broadband: 60



Submitted Date: Easygrants ID: 62	21
Funding Opportunity: Broadband	Applicant Organization:
Technology Opportunities Program	GOVNET LLC
Task: Submit Application - BTOP	Applicant Name:

Estimated Percentage of Households Subscribing to Broadband: 34

Service Area Type: Middle Mile
Service Area Name: Pinetop-Lakeside

Rural Classification of the Last Mile Service Area: Rural

Service Status of the Last Mile Service Area: Underserved

If Service Status is "Underserved" please select at least one applicable option from this list.

The rate of broadband subscribership for the proposed funded service area is 40% of households or less.

Total Square Miles in Service Area: 11

Total Population in Proposed Service Area: 3,582
Total Number of Households in Service Area: 1,436
Total Number of Businesses in Service Area: 155

Total Number of Community Anchor Institutions and Public Safety Entities in Proposed Funded Service

Area: 2
Unemployment Rate in the Service Area: 15
Median Income in the Service Area: 20,369

Estimated Percentage of Households with Access to Broadband: 65 Estimated Percentage of Households Subscribing to Broadband: 37

Service Area Type: Middle Mile Service Area Name: Prescott

Rural Classification of the Last Mile Service Area: Non-Rural Service Status of the Last Mile Service Area: Served

If Service Status is "Underserved" please select at least one applicable option from this list.

Total Square Miles in Service Area: 37

Total Population in Proposed Service Area: 33,938
Total Number of Households in Service Area: 17,144
Total Number of Businesses in Service Area: 1,464

Total Number of Community Anchor Institutions and Public Safety Entities in Proposed Funded Service

Area: 7



Submitted Date: Easygrants ID: 62	21
Funding Opportunity: Broadband	Applicant Organization:
Technology Opportunities Program	GOVNET LLC
Task: Submit Application - BTOP	Applicant Name:

Unemployment Rate in the Service Area: 9
Median Income in the Service Area: 27,620

Estimated Percentage of Households with Access to Broadband: 80 Estimated Percentage of Households Subscribing to Broadband: 46

Service Area Type: Middle Mile
Service Area Name: Prescott Valley

Rural Classification of the Last Mile Service Area: Non-Rural Service Status of the Last Mile Service Area: Served

If Service Status is "Underserved" please select at least one applicable option from this list.

Total Square Miles in Service Area: 32

Total Population in Proposed Service Area: 23,535
Total Number of Households in Service Area: 9,484
Total Number of Businesses in Service Area: 410

Total Number of Community Anchor Institutions and Public Safety Entities in Proposed Funded Service

Area: 5
Unemployment Rate in the Service Area: 9
Median Income in the Service Area: 27,620

Estimated Percentage of Households with Access to Broadband: 70 Estimated Percentage of Households Subscribing to Broadband: 40

Service Area Type: Middle Mile Service Area Name: Quartzsite

Rural Classification of the Last Mile Service Area: Rural

Service Status of the Last Mile Service Area: Underserved

If Service Status is "Underserved" please select at least one applicable option from this list.

No more than 50% of the households in the proposed funded service area have access to facilities-based, terrestrial broadband service at greater than the minimum broadband transmission speed;

Total Square Miles in Service Area: 36

Total Population in Proposed Service Area: 3,354



Submitted Date: Easygrants ID: 62	21
Funding Opportunity: Broadband	Applicant Organization:
Technology Opportunities Program	GOVNET LLC
Task: Submit Application - BTOP	Applicant Name:

Total Number of Households in Service Area: 3,186
Total Number of Businesses in Service Area: 40

Total Number of Community Anchor Institutions and Public Safety Entities in Proposed Funded Service

Area: 1
Unemployment Rate in the Service Area: 9
Median Income in the Service Area: 23,610

Estimated Percentage of Households with Access to Broadband: 25 Estimated Percentage of Households Subscribing to Broadband: 14

Service Area Type: Middle Mile Service Area Name: Rio Rico

Rural Classification of the Last Mile Service Area: Rural

Service Status of the Last Mile Service Area: Underserved

If Service Status is "Underserved" please select at least one applicable option from this list.

The rate of broadband subscribership for the proposed funded service area is 40% of households or less.

Total Square Miles in Service Area: 32

Total Population in Proposed Service Area: 3,164
Total Number of Households in Service Area: 1,013
Total Number of Businesses in Service Area: 53

Total Number of Community Anchor Institutions and Public Safety Entities in Proposed Funded Service

Area: 2
Unemployment Rate in the Service Area: 15

Median Income in the Service Area: 23,744
Estimated Percentage of Households with Access to Broadband: 50

Estimated Percentage of Households Subscribing to Broadband: 29

Service Area Type: Middle Mile Service Area Name: Safford

Rural Classification of the Last Mile Service Area: Rural

Service Status of the Last Mile Service Area: Underserved

If Service Status is "Underserved" please select at least one applicable option from this list.



Submitted Date: Easygrants ID: 62	21
Funding Opportunity: Broadband	Applicant Organization:
Technology Opportunities Program	GOVNET LLC
Task: Submit Application - BTOP	Applicant Name:

No more than 50% of the households in the proposed funded service area have access to facilities-based, terrestrial broadband service at greater than the minimum broadband transmission speed;

Total Square Miles in Service Area: 8

Total Population in Proposed Service Area: 9,232
Total Number of Households in Service Area: 3,718
Total Number of Businesses in Service Area: 238

Total Number of Community Anchor Institutions and Public Safety Entities in Proposed Funded Service

Area: 4
Unemployment Rate in the Service Area: 13
Median Income in the Service Area: 22,049

Estimated Percentage of Households with Access to Broadband: 90 Estimated Percentage of Households Subscribing to Broadband: 51

Service Area Type:Middle MileService Area Name:Sahuarita

Rural Classification of the Last Mile Service Area: Rural

Service Status of the Last Mile Service Area: Underserved

If Service Status is "Underserved" please select at least one applicable option from this list.

The rate of broadband subscribership for the proposed funded service area is 40% of households or less.

Total Square Miles in Service Area: 15

Total Population in Proposed Service Area: 3,242
Total Number of Households in Service Area: 1,247
Total Number of Businesses in Service Area: 61

Total Number of Community Anchor Institutions and Public Safety Entities in Proposed Funded Service

Area: 1
Unemployment Rate in the Service Area: 8
Median Income in the Service Area: 31,755

Estimated Percentage of Households with Access to Broadband: 50 Estimated Percentage of Households Subscribing to Broadband: 29



Submitted Date: Easygrants ID: 62	21
Funding Opportunity: Broadband	Applicant Organization:
Technology Opportunities Program	GOVNET LLC
Task: Submit Application - BTOP	Applicant Name:

Service Area Type: Middle Mile Service Area Name: Salome

Rural Classification of the Last Mile Service Area: Rural

Service Status of the Last Mile Service Area: Underserved

If Service Status is "Underserved" please select at least one applicable option from this list.

The rate of broadband subscribership for the proposed funded service area is 40% of households or less.

Total Square Miles in Service Area: 27

Total Population in Proposed Service Area: 1,690
Total Number of Households in Service Area: 780
Total Number of Businesses in Service Area: 34

Total Number of Community Anchor Institutions and Public Safety Entities in Proposed Funded Service

Area: 2
Unemployment Rate in the Service Area: 9
Median Income in the Service Area: 23,610

Estimated Percentage of Households with Access to Broadband: 50 Estimated Percentage of Households Subscribing to Broadband: 29

Service Area Type: Middle Mile Service Area Name: San Carlos

Rural Classification of the Last Mile Service Area: Rural

Service Status of the Last Mile Service Area: Underserved

If Service Status is "Underserved" please select at least one applicable option from this list.

No more than 50% of the households in the proposed funded service area have access to facilities-based, terrestrial broadband service at greater than the minimum broadband transmission speed;

Total Square Miles in Service Area: 9

Total Population in Proposed Service Area: 3,716
Total Number of Households in Service Area: 994
Total Number of Businesses in Service Area: 14

Total Number of Community Anchor Institutions and Public Safety Entities in Proposed Funded Service

Area: 1
Unemployment Rate in the Service Area: 10
Median Income in the Service Area: 26,227



Submitted Date: Easygrants ID: 62	21
Funding Opportunity: Broadband	Applicant Organization:
Technology Opportunities Program	GOVNET LLC
Task: Submit Application - BTOP	Applicant Name:

Estimated Percentage of Households with Access to Broadband: 60 Estimated Percentage of Households Subscribing to Broadband: 34

Service Area Type: Middle Mile Service Area Name: San Luis

Rural Classification of the Last Mile Service Area: Rural

Service Status of the Last Mile Service Area: Underserved

If Service Status is "Underserved" please select at least one applicable option from this list.

The rate of broadband subscribership for the proposed funded service area is 40% of households or less.

Total Square Miles in Service Area: 26

Total Population in Proposed Service Area: 15,322
Total Number of Households in Service Area: 3,325
Total Number of Businesses in Service Area: 242

Total Number of Community Anchor Institutions and Public Safety Entities in Proposed Funded Service

Area: 2
Unemployment Rate in the Service Area: 20
Median Income in the Service Area: 21,925

Estimated Percentage of Households with Access to Broadband: 60 Estimated Percentage of Households Subscribing to Broadband: 34

Service Area Type: Middle Mile Service Area Name: San Manuel

Rural Classification of the Last Mile Service Area: Rural

Service Status of the Last Mile Service Area: Underserved

If Service Status is "Underserved" please select at least one applicable option from this list.

The rate of broadband subscribership for the proposed funded service area is 40% of households or less.

Total Square Miles in Service Area: 21

Total Population in Proposed Service Area: 4,375 Total Number of Households in Service Area: 1,458



Submitted Date: Easygrants ID: 62	21
Funding Opportunity: Broadband	Applicant Organization:
Technology Opportunities Program	GOVNET LLC
Task: Submit Application - BTOP	Applicant Name:

Total Number of Businesses in Service Area: 53

Total Number of Community Anchor Institutions and Public Safety Entities in Proposed Funded Service

Area: 2
Unemployment Rate in the Service Area: 9
Median Income in the Service Area: 22,975

Estimated Percentage of Households with Access to Broadband: 40 Estimated Percentage of Households Subscribing to Broadband: 23

Service Area Type: Middle Mile Service Area Name: San Simon

Rural Classification of the Last Mile Service Area: Rural

Service Status of the Last Mile Service Area: Underserved

If Service Status is "Underserved" please select at least one applicable option from this list.

The rate of broadband subscribership for the proposed funded service area is 40% of households or less.

Total Square Miles in Service Area: 784

Total Population in Proposed Service Area: 831
Total Number of Households in Service Area: 521
Total Number of Businesses in Service Area: 23

Total Number of Community Anchor Institutions and Public Safety Entities in Proposed Funded Service

Area: 1
Unemployment Rate in the Service Area: 7
Median Income in the Service Area: 29.890

Estimated Percentage of Households with Access to Broadband: 60 Estimated Percentage of Households Subscribing to Broadband: 34

Service Area Type: Middle Mile Service Area Name: Sanders

Rural Classification of the Last Mile Service Area: Rural

Service Status of the Last Mile Service Area: Underserved

If Service Status is "Underserved" please select at least one applicable option from this list.

The rate of broadband subscribership for the proposed funded service area is 40% of households or less.



Submitted Date: Easygrants ID: 62	21
Funding Opportunity: Broadband	Applicant Organization:
Technology Opportunities Program	GOVNET LLC
Task: Submit Application - BTOP	Applicant Name:

Total Square Miles in Service Area: 572

Total Population in Proposed Service Area: 2,245
Total Number of Households in Service Area: 937
Total Number of Businesses in Service Area: 57

Total Number of Community Anchor Institutions and Public Safety Entities in Proposed Funded Service

Area: 2
Unemployment Rate in the Service Area: 16
Median Income in the Service Area: 20,689

Estimated Percentage of Households with Access to Broadband: 40 Estimated Percentage of Households Subscribing to Broadband: 23

Service Area Type: Middle Mile Service Area Name: Scottsdale

Rural Classification of the Last Mile Service Area: Non-Rural Service Status of the Last Mile Service Area: Served

If Service Status is "Underserved" please select at least one applicable option from this list.

Total Square Miles in Service Area: 1

Total Population in Proposed Service Area: 856
Total Number of Households in Service Area: 420
Total Number of Businesses in Service Area: 31

Total Number of Community Anchor Institutions and Public Safety Entities in Proposed Funded Service

Area: 1
Unemployment Rate in the Service Area: 8
Median Income in the Service Area: 36,135

Estimated Percentage of Households with Access to Broadband: 100 Estimated Percentage of Households Subscribing to Broadband: 57

Service Area Type:Middle MileService Area Name:Sedona

Rural Classification of the Last Mile Service Area: Rural

Service Status of the Last Mile Service Area: Underserved



Submitted Date: Easygrants ID: 62	21
Funding Opportunity: Broadband	Applicant Organization:
Technology Opportunities Program	GOVNET LLC
Task: Submit Application - BTOP	Applicant Name:

If Service Status is "Underserved" please select at least one applicable option from this list.

The rate of broadband subscribership for the proposed funded service area is 40% of households or less.

Total Square Miles in Service Area: 19

Total Population in Proposed Service Area: 10,192
Total Number of Households in Service Area: 2,863
Total Number of Businesses in Service Area: 607

Total Number of Community Anchor Institutions and Public Safety Entities in Proposed Funded Service

Area: 4

Unemployment Rate in the Service Area: 9
Median Income in the Service Area: 27,620

Estimated Percentage of Households with Access to Broadband: 60 Estimated Percentage of Households Subscribing to Broadband: 34

Service Area Type:Middle MileService Area Name:Seligman

Rural Classification of the Last Mile Service Area: Rural

Service Status of the Last Mile Service Area: Underserved

If Service Status is "Underserved" please select at least one applicable option from this list.

The rate of broadband subscribership for the proposed funded service area is 40% of households or less.

Total Square Miles in Service Area: 6

Total Population in Proposed Service Area: 456
Total Number of Households in Service Area: 205
Total Number of Businesses in Service Area: 10

Total Number of Community Anchor Institutions and Public Safety Entities in Proposed Funded Service

Area: 2
Unemployment Rate in the Service Area: 9
Median Income in the Service Area: 27,620

Estimated Percentage of Households with Access to Broadband: 60 Estimated Percentage of Households Subscribing to Broadband: 34



Submitted Date: Easygrants ID: 62	21
Funding Opportunity: Broadband	Applicant Organization:
Technology Opportunities Program	GOVNET LLC
Task: Submit Application - BTOP	Applicant Name:

Service Area Type: Middle Mile Service Area Name: Sells

Rural Classification of the Last Mile Service Area: Rural

Service Status of the Last Mile Service Area: Underserved

If Service Status is "Underserved" please select at least one applicable option from this list.

The rate of broadband subscribership for the proposed funded service area is 40% of households or less.

Total Square Miles in Service Area: 9

Total Population in Proposed Service Area: 2,799
Total Number of Households in Service Area: 810
Total Number of Businesses in Service Area: 85

Total Number of Community Anchor Institutions and Public Safety Entities in Proposed Funded Service

Area: 1
Unemployment Rate in the Service Area: 8
Median Income in the Service Area: 31,755

Estimated Percentage of Households with Access to Broadband: 40 Estimated Percentage of Households Subscribing to Broadband: 23

Service Area Type: Middle Mile Service Area Name: Show Low

Rural Classification of the Last Mile Service Area: Rural

Service Status of the Last Mile Service Area: Underserved

If Service Status is "Underserved" please select at least one applicable option from this list.

The rate of broadband subscribership for the proposed funded service area is 40% of households or less.

Total Square Miles in Service Area: 28

Total Population in Proposed Service Area: 7,695
Total Number of Households in Service Area: 4,337
Total Number of Businesses in Service Area: 296

Total Number of Community Anchor Institutions and Public Safety Entities in Proposed Funded Service

Area: 5
Unemployment Rate in the Service Area: 15
Median Income in the Service Area: 20,369



Submitted Date: Easygrants ID: 62	21
Funding Opportunity: Broadband	Applicant Organization:
Technology Opportunities Program	GOVNET LLC
Task: Submit Application - BTOP	Applicant Name:

Estimated Percentage of Households with Access to Broadband: 65 Estimated Percentage of Households Subscribing to Broadband: 37

Service Area Type:Middle MileService Area Name:Sierra Vista

Rural Classification of the Last Mile Service Area: Non-Rural Service Status of the Last Mile Service Area: Served

If Service Status is "Underserved" please select at least one applicable option from this list.

Total Square Miles in Service Area: 153

Total Population in Proposed Service Area: 37,775
Total Number of Households in Service Area: 15,685
Total Number of Businesses in Service Area: 657

Total Number of Community Anchor Institutions and Public Safety Entities in Proposed Funded Service

Area: 4
Unemployment Rate in the Service Area: 7
Median Income in the Service Area: 29,890

Estimated Percentage of Households with Access to Broadband: 90 Estimated Percentage of Households Subscribing to Broadband: 51

Service Area Type:Middle MileService Area Name:Snowflake

Rural Classification of the Last Mile Service Area: Rural

Service Status of the Last Mile Service Area: Underserved

If Service Status is "Underserved" please select at least one applicable option from this list.

No more than 50% of the households in the proposed funded service area have access to facilities-based, terrestrial broadband service at greater than the minimum broadband transmission speed;

Total Square Miles in Service Area: 31

Total Population in Proposed Service Area: 4,460
Total Number of Households in Service Area: 1,536
Total Number of Businesses in Service Area: 75



Submitted Date: Easygrants ID: 62	21
Funding Opportunity: Broadband	Applicant Organization:
Technology Opportunities Program	GOVNET LLC
Task: Submit Application - BTOP	Applicant Name:

Total Number of Community Anchor Institutions and Public Safety Entities in Proposed Funded Service

Area: 2
Unemployment Rate in the Service Area: 15
Median Income in the Service Area: 20,369

Estimated Percentage of Households with Access to Broadband: 80 Estimated Percentage of Households Subscribing to Broadband: 46

Service Area Type: Middle Mile Service Area Name: Somerton

Rural Classification of the Last Mile Service Area: Rural

Service Status of the Last Mile Service Area: Underserved

If Service Status is "Underserved" please select at least one applicable option from this list.

No more than 50% of the households in the proposed funded service area have access to facilities-based, terrestrial broadband service at greater than the minimum broadband transmission speed;

Total Square Miles in Service Area: 1

Total Population in Proposed Service Area: 7,266
Total Number of Households in Service Area: 1,967
Total Number of Businesses in Service Area: 115

Total Number of Community Anchor Institutions and Public Safety Entities in Proposed Funded Service

Area: 4
Unemployment Rate in the Service Area: 20
Median Income in the Service Area: 21,925

Estimated Percentage of Households with Access to Broadband: 60 Estimated Percentage of Households Subscribing to Broadband: 34

Service Area Type: Middle Mile Service Area Name: Sonoita

Rural Classification of the Last Mile Service Area: Rural

Service Status of the Last Mile Service Area: Underserved

If Service Status is "Underserved" please select at least one applicable option from this list.

No more than 50% of the households in the proposed funded service area have access to facilities-based,



Submitted Date: Easygrants ID: 62	21
Funding Opportunity: Broadband	Applicant Organization:
Technology Opportunities Program	GOVNET LLC
Task: Submit Application - BTOP	Applicant Name:

terrestrial broadband service at greater than the minimum broadband transmission speed;

Total Square Miles in Service Area: 46

Total Population in Proposed Service Area: 826
Total Number of Households in Service Area: 401
Total Number of Businesses in Service Area: 50

Total Number of Community Anchor Institutions and Public Safety Entities in Proposed Funded Service

Area: 1
Unemployment Rate in the Service Area: 9
Median Income in the Service Area: 23,610

Estimated Percentage of Households with Access to Broadband: 60 Estimated Percentage of Households Subscribing to Broadband: 34

Service Area Type: Middle Mile Service Area Name: Springerville

Rural Classification of the Last Mile Service Area: Rural

Service Status of the Last Mile Service Area: Underserved

If Service Status is "Underserved" please select at least one applicable option from this list.

The rate of broadband subscribership for the proposed funded service area is 40% of households or less.

Total Square Miles in Service Area: 12

Total Population in Proposed Service Area: 1,972
Total Number of Households in Service Area: 896
Total Number of Businesses in Service Area: 55

Total Number of Community Anchor Institutions and Public Safety Entities in Proposed Funded Service

Area: 1
Unemployment Rate in the Service Area: 15
Median Income in the Service Area: 20,689

Estimated Percentage of Households with Access to Broadband: 60 Estimated Percentage of Households Subscribing to Broadband: 34

Service Area Type: Middle Mile



Submitted Date: Easygrants ID: 62	21
Funding Opportunity: Broadband	Applicant Organization:
Technology Opportunities Program	GOVNET LLC
Task: Submit Application - BTOP	Applicant Name

Service Area Name: St. David

Rural Classification of the Last Mile Service Area: Rural

Service Status of the Last Mile Service Area: Underserved

If Service Status is "Underserved" please select at least one applicable option from this list.

The rate of broadband subscribership for the proposed funded service area is 40% of households or less.

Total Square Miles in Service Area: 5

Total Population in Proposed Service Area: 1,744
Total Number of Households in Service Area: 666
Total Number of Businesses in Service Area: 37

Total Number of Community Anchor Institutions and Public Safety Entities in Proposed Funded Service

Area: 1
Unemployment Rate in the Service Area: 7
Median Income in the Service Area: 29,890

Estimated Percentage of Households with Access to Broadband: 60 Estimated Percentage of Households Subscribing to Broadband: 34

Service Area Type: Middle Mile Service Area Name: St. Johns

Rural Classification of the Last Mile Service Area: Rural

Service Status of the Last Mile Service Area: Underserved

If Service Status is "Underserved" please select at least one applicable option from this list.

The rate of broadband subscribership for the proposed funded service area is 40% of households or less.

Total Square Miles in Service Area: 7

Total Population in Proposed Service Area: 3,269
Total Number of Households in Service Area: 1,392
Total Number of Businesses in Service Area: 47

Total Number of Community Anchor Institutions and Public Safety Entities in Proposed Funded Service

Area: 2
Unemployment Rate in the Service Area: 16
Median Income in the Service Area: 20,689

Estimated Percentage of Households with Access to Broadband: 40 Estimated Percentage of Households Subscribing to Broadband: 23



Submitted Date: Easygrants ID: 62	21
Funding Opportunity: Broadband	Applicant Organization:
Technology Opportunities Program	GOVNET LLC
Task: Submit Application - BTOP	Applicant Name:

Service Area Type: Middle Mile Service Area Name: Superior

Rural Classification of the Last Mile Service Area: Rural

Service Status of the Last Mile Service Area: Underserved

If Service Status is "Underserved" please select at least one applicable option from this list.

The rate of broadband subscribership for the proposed funded service area is 40% of households or less.

Total Square Miles in Service Area: 2

Total Population in Proposed Service Area: 3,254
Total Number of Households in Service Area: 1,470
Total Number of Businesses in Service Area: 21

Total Number of Community Anchor Institutions and Public Safety Entities in Proposed Funded Service

Area: 2 Unemployment Rate in the Service Area: 10

Median Income in the Service Area: 26,227

Estimated Percentage of Households with Access to Broadband: 50 Estimated Percentage of Households Subscribing to Broadband: 23

Service Area Type: Middle Mile
Service Area Name: Tempe
Rural Classification of the Last Mile Service Area: Non-Rural
Service Status of the Last Mile Service Area: Served

If Service Status is "Underserved" please select at least one applicable option from this list.

Total Square Miles in Service Area: 1

Unemployment Rate in the Service Area:

Total Population in Proposed Service Area: 3,823
Total Number of Households in Service Area: 1,266
Total Number of Businesses in Service Area: 102

Total Number of Community Anchor Institutions and Public Safety Entities in Proposed Funded Service

Area:



Submitted Date: Easygrants ID: 62	21
Funding Opportunity: Broadband	Applicant Organization:
Technology Opportunities Program	GOVNET LLC
Task: Submit Application - BTOP	Applicant Name:

Median Income in the Service Area: 36,135

Estimated Percentage of Households with Access to Broadband: 100 Estimated Percentage of Households Subscribing to Broadband: 57

Service Area Type: Middle Mile Service Area Name: Thatcher

Rural Classification of the Last Mile Service Area: Rural

Service Status of the Last Mile Service Area: Underserved

If Service Status is "Underserved" please select at least one applicable option from this list.

The rate of broadband subscribership for the proposed funded service area is 40% of households or less.

Total Square Miles in Service Area: 4

Total Population in Proposed Service Area: 4,022
Total Number of Households in Service Area: 1,427
Total Number of Businesses in Service Area: 61

Total Number of Community Anchor Institutions and Public Safety Entities in Proposed Funded Service

Area: 2
Unemployment Rate in the Service Area: 13
Median Income in the Service Area: 22,049

Estimated Percentage of Households with Access to Broadband: 70 Estimated Percentage of Households Subscribing to Broadband: 40

Service Area Type: Middle Mile Service Area Name: Tombstone

Rural Classification of the Last Mile Service Area: Rural

Service Status of the Last Mile Service Area: Underserved

If Service Status is "Underserved" please select at least one applicable option from this list.

No more than 50% of the households in the proposed funded service area have access to facilities-based, terrestrial broadband service at greater than the minimum broadband transmission speed;

Total Square Miles in Service Area: 4



Submitted Date: Easygrants ID: 62	21
Funding Opportunity: Broadband	Applicant Organization:
Technology Opportunities Program	GOVNET LLC
Task: Submit Application - BTOP	Applicant Name:

Total Population in Proposed Service Area: 1,504
Total Number of Households in Service Area: 839
Total Number of Businesses in Service Area: 54

Total Number of Community Anchor Institutions and Public Safety Entities in Proposed Funded Service

Area: 2
Unemployment Rate in the Service Area: 7
Median Income in the Service Area: 29,890

Estimated Percentage of Households with Access to Broadband: 60 Estimated Percentage of Households Subscribing to Broadband: 34

Service Area Type: Middle Mile Service Area Name: Tonto Basin

Rural Classification of the Last Mile Service Area: Rural

Service Status of the Last Mile Service Area: Unserved

If Service Status is "Underserved" please select at least one applicable option from this list.

Total Square Miles in Service Area: 31

Total Population in Proposed Service Area: 840
Total Number of Households in Service Area: 439
Total Number of Businesses in Service Area: 15

Total Number of Community Anchor Institutions and Public Safety Entities in Proposed Funded Service

Area: 1
Unemployment Rate in the Service Area: 10
Median Income in the Service Area: 26,227

Estimated Percentage of Households with Access to Broadband: 10 Estimated Percentage of Households Subscribing to Broadband: 6

Service Area Type: Middle Mile Service Area Name: Topock

Rural Classification of the Last Mile Service Area: Rural

Service Status of the Last Mile Service Area: Underserved

If Service Status is "Underserved" please select at least one applicable option from this list.

No more than 50% of the households in the proposed funded service area have access to facilities-based,



Submitted Date: Easygrants ID: 62	21
Funding Opportunity: Broadband	Applicant Organization:
Technology Opportunities Program	GOVNET LLC
Task: Submit Application - BTOP	Applicant Name:

terrestrial broadband service at greater than the minimum broadband transmission speed;

Total Square Miles in Service Area: 81

Total Population in Proposed Service Area: 1,790
Total Number of Households in Service Area: 1,311
Total Number of Businesses in Service Area: 20

Total Number of Community Anchor Institutions and Public Safety Entities in Proposed Funded Service

Area: 1
Unemployment Rate in the Service Area: 10
Median Income in the Service Area: 23,908

Estimated Percentage of Households with Access to Broadband: 50 Estimated Percentage of Households Subscribing to Broadband: 29

Service Area Type: Middle Mile Service Area Name: Tuba City

Rural Classification of the Last Mile Service Area: Rural

Service Status of the Last Mile Service Area: Underserved

If Service Status is "Underserved" please select at least one applicable option from this list.

No more than 50% of the households in the proposed funded service area have access to facilities-based, terrestrial broadband service at greater than the minimum broadband transmission speed;

Total Square Miles in Service Area: 9

Total Population in Proposed Service Area: 8,225
Total Number of Households in Service Area: 2,445
Total Number of Businesses in Service Area: 145

Total Number of Community Anchor Institutions and Public Safety Entities in Proposed Funded Service

Area: 2
Unemployment Rate in the Service Area: 9
Median Income in the Service Area: 31,855

Estimated Percentage of Households with Access to Broadband: 50 Estimated Percentage of Households Subscribing to Broadband: 29



Submitted Date: Easygrants ID: 62	21
Funding Opportunity: Broadband	Applicant Organization:
Technology Opportunities Program	GOVNET LLC
Task: Submit Application - BTOP	Applicant Name:

Service Area Type: Middle Mile Service Area Name: Tubas

Rural Classification of the Last Mile Service Area: Rural

Service Status of the Last Mile Service Area: Underserved

If Service Status is "Underserved" please select at least one applicable option from this list.

No more than 50% of the households in the proposed funded service area have access to facilities-based, terrestrial broadband service at greater than the minimum broadband transmission speed;

Total Square Miles in Service Area: 8

Total Population in Proposed Service Area: 949
Total Number of Households in Service Area: 569
Total Number of Businesses in Service Area: 24

Total Number of Community Anchor Institutions and Public Safety Entities in Proposed Funded Service

Area: 1
Unemployment Rate in the Service Area: 9
Median Income in the Service Area: 23,610

Estimated Percentage of Households with Access to Broadband: 60 Estimated Percentage of Households Subscribing to Broadband: 34

Service Area Type: Middle Mile
Service Area Name: Tucson
Rural Classification of the Last Mile Service Area: Non-Rural
Service Status of the Last Mile Service Area: Served

If Service Status is "Underserved" please select at least one applicable option from this list.

Total Square Miles in Service Area: 2

Total Population in Proposed Service Area: 5,350
Total Number of Households in Service Area: 1,928
Total Number of Businesses in Service Area: 103

Total Number of Community Anchor Institutions and Public Safety Entities in Proposed Funded Service

Area: 2
Unemployment Rate in the Service Area: 8
Median Income in the Service Area: 31,755

Estimated Percentage of Households with Access to Broadband: 90 Estimated Percentage of Households Subscribing to Broadband: 51



Submitted Date: Easygrants ID: 62	21
Funding Opportunity: Broadband	Applicant Organization:
Technology Opportunities Program	GOVNET LLC
Task: Submit Application - BTOP	Applicant Name:

Service Area Type: Middle Mile Service Area Name: Vail

Rural Classification of the Last Mile Service Area: Rural

Service Status of the Last Mile Service Area: Underserved

If Service Status is "Underserved" please select at least one applicable option from this list.

The rate of broadband subscribership for the proposed funded service area is 40% of households or less.

Total Square Miles in Service Area: 18

Total Population in Proposed Service Area: 2,484
Total Number of Households in Service Area: 842
Total Number of Businesses in Service Area: 65

Total Number of Community Anchor Institutions and Public Safety Entities in Proposed Funded Service

Area: 1
Unemployment Rate in the Service Area: 8

Median Income in the Service Area: 31,755

Estimated Percentage of Households with Access to Broadband: 40 Estimated Percentage of Households Subscribing to Broadband: 23

Service Area Type: Middle Mile Service Area Name: Vernon

Rural Classification of the Last Mile Service Area: Rural

Service Status of the Last Mile Service Area: Underserved

If Service Status is "Underserved" please select at least one applicable option from this list.

No more than 50% of the households in the proposed funded service area have access to facilities-based, terrestrial broadband service at greater than the minimum broadband transmission speed;

Total Square Miles in Service Area: 266

Total Population in Proposed Service Area: 720
Total Number of Households in Service Area: 598
Total Number of Businesses in Service Area: 10



Submitted Date: Easygrants ID: 62	21
Funding Opportunity: Broadband	Applicant Organization:
Technology Opportunities Program	GOVNET LLC
Task: Submit Application - BTOP	Applicant Name:

Total Number of Community Anchor Institutions and Public Safety Entities in Proposed Funded Service

Area: 1
Unemployment Rate in the Service Area: 16
Median Income in the Service Area: 20,689

Estimated Percentage of Households with Access to Broadband: 60 Estimated Percentage of Households Subscribing to Broadband: 34

Service Area Type: Middle Mile Service Area Name: Waddell

Rural Classification of the Last Mile Service Area: Rural

Service Status of the Last Mile Service Area: Underserved

If Service Status is "Underserved" please select at least one applicable option from this list.

The rate of broadband subscribership for the proposed funded service area is 40% of households or less.

Total Square Miles in Service Area: 74

Total Population in Proposed Service Area: 3,356
Total Number of Households in Service Area: 1,034
Total Number of Businesses in Service Area: 26

Total Number of Community Anchor Institutions and Public Safety Entities in Proposed Funded Service

Area: 1
Unemployment Rate in the Service Area: 8
Median Income in the Service Area: 36,135

Estimated Percentage of Households with Access to Broadband: 50 Estimated Percentage of Households Subscribing to Broadband: 29

Service Area Type: Middle Mile Service Area Name: Wellton

Rural Classification of the Last Mile Service Area: Rural

Service Status of the Last Mile Service Area: Underserved

If Service Status is "Underserved" please select at least one applicable option from this list.

The rate of broadband subscribership for the proposed funded service area is 40% of households or less.



Submitted Date: Easygrants ID: 62	21
Funding Opportunity: Broadband	Applicant Organization:
Technology Opportunities Program	GOVNET LLC
Task: Submit Application - BTOP	Applicant Name:

Total Square Miles in Service Area: 3

Total Population in Proposed Service Area: 1,829
Total Number of Households in Service Area: 1,144
Total Number of Businesses in Service Area: 14

Total Number of Community Anchor Institutions and Public Safety Entities in Proposed Funded Service

Area: 1 Unemployment Rate in the Service Area: 20

Median Income in the Service Area: 21,925

Estimated Percentage of Households with Access to Broadband: 60 Estimated Percentage of Households Subscribing to Broadband: 34

Service Area Type: Middle Mile Service Area Name: Whiteriver

Rural Classification of the Last Mile Service Area: Rural

Service Status of the Last Mile Service Area: Underserved

If Service Status is "Underserved" please select at least one applicable option from this list.

No more than 50% of the households in the proposed funded service area have access to facilities-based, terrestrial broadband service at greater than the minimum broadband transmission speed;

Total Square Miles in Service Area: 18

Total Population in Proposed Service Area: 5,220
Total Number of Households in Service Area: 1,330
Total Number of Businesses in Service Area: 14

Total Number of Community Anchor Institutions and Public Safety Entities in Proposed Funded Service

Area: 1
Unemployment Rate in the Service Area: 15
Median Income in the Service Area: 20,369

Estimated Percentage of Households with Access to Broadband: 45 Estimated Percentage of Households Subscribing to Broadband: 26

Service Area Type: Middle Mile Service Area Name: Wickenburg



Submitted Date: Easygrants ID: 62	21
Funding Opportunity: Broadband	Applicant Organization:
Technology Opportunities Program	GOVNET LLC
Task: Submit Application - BTOP	Applicant Name:

Rural Classification of the Last Mile Service Area: Rural

Service Status of the Last Mile Service Area: Underserved

If Service Status is "Underserved" please select at least one applicable option from this list.

The rate of broadband subscribership for the proposed funded service area is 40% of households or less.

Total Square Miles in Service Area: 12

Total Population in Proposed Service Area: 5,082
Total Number of Households in Service Area: 2,691
Total Number of Businesses in Service Area: 183

Total Number of Community Anchor Institutions and Public Safety Entities in Proposed Funded Service

Area: 3
Unemployment Rate in the Service Area: 8
Median Income in the Service Area: 36,135

Estimated Percentage of Households with Access to Broadband: 60 Estimated Percentage of Households Subscribing to Broadband: 34

Service Area Type: Middle Mile Service Area Name: Willcox

Rural Classification of the Last Mile Service Area: Rural

Service Status of the Last Mile Service Area: Underserved

If Service Status is "Underserved" please select at least one applicable option from this list.

The rate of broadband subscribership for the proposed funded service area is 40% of households or less.

Total Square Miles in Service Area: 6

Total Population in Proposed Service Area: 3,733
Total Number of Households in Service Area: 1,652
Total Number of Businesses in Service Area: 118

Total Number of Community Anchor Institutions and Public Safety Entities in Proposed Funded Service

Area: 5
Unemployment Rate in the Service Area: 7
Median Income in the Service Area: 29.890

Estimated Percentage of Households with Access to Broadband: 60 Estimated Percentage of Households Subscribing to Broadband: 34



Submitted Date: Easygrants ID: 62	21
Funding Opportunity: Broadband	Applicant Organization:
Technology Opportunities Program	GOVNET LLC
Task: Submit Application - BTOP	Applicant Name:

Service Area Type: Middle Mile Service Area Name: Williams

Rural Classification of the Last Mile Service Area: Rural

Service Status of the Last Mile Service Area: Unserved

If Service Status is "Underserved" please select at least one applicable option from this list.

Total Square Miles in Service Area: 44

Total Population in Proposed Service Area: 2,842
Total Number of Households in Service Area: 1,204
Total Number of Businesses in Service Area: 93

Total Number of Community Anchor Institutions and Public Safety Entities in Proposed Funded Service

Area: 3 Unemployment Rate in the Service Area: 9 Median Income in the Service Area: 31,855

Estimated Percentage of Households with Access to Broadband: 10 Estimated Percentage of Households Subscribing to Broadband: 6

Service Area Type: Middle Mile Service Area Name: Winkelman

Rural Classification of the Last Mile Service Area: Rural

Service Status of the Last Mile Service Area: Underserved

If Service Status is "Underserved" please select at least one applicable option from this list.

No more than 50% of the households in the proposed funded service area have access to facilities-based, terrestrial broadband service at greater than the minimum broadband transmission speed;

Total Square Miles in Service Area: 1

Total Population in Proposed Service Area: 443
Total Number of Households in Service Area: 194
Total Number of Businesses in Service Area: 3

Total Number of Community Anchor Institutions and Public Safety Entities in Proposed Funded Service

Area:

Unemployment Rate in the Service Area: 10



Submitted Date: Easygrants ID: 62	21
Funding Opportunity: Broadband	Applicant Organization:
Technology Opportunities Program	GOVNET LLC
Task: Submit Application - BTOP	Applicant Name:

Median Income in the Service Area: 26,227

Estimated Percentage of Households with Access to Broadband: 60 Estimated Percentage of Households Subscribing to Broadband: 34

Service Area Type: Middle Mile Service Area Name: Winslow

Rural Classification of the Last Mile Service Area: Rural

Service Status of the Last Mile Service Area: Underserved

If Service Status is "Underserved" please select at least one applicable option from this list.

No more than 50% of the households in the proposed funded service area have access to facilities-based, terrestrial broadband service at greater than the minimum broadband transmission speed;

Total Square Miles in Service Area: 12

Total Population in Proposed Service Area: 9,520
Total Number of Households in Service Area: 3,198
Total Number of Businesses in Service Area: 155

Total Number of Community Anchor Institutions and Public Safety Entities in Proposed Funded Service

Area: 3 Unemployment Rate in the Service Area: 15 Median Income in the Service Area: 20,369

Estimated Percentage of Households with Access to Broadband: 60 Estimated Percentage of Households Subscribing to Broadband: 34

Service Area Type: Middle Mile Service Area Name: Woodruff

Rural Classification of the Last Mile Service Area: Rural

Service Status of the Last Mile Service Area: Underserved

If Service Status is "Underserved" please select at least one applicable option from this list.

The rate of broadband subscribership for the proposed funded service area is 40% of households or less.

Total Square Miles in Service Area: 123



Submitted Date: Easygrants ID: 62	21
Funding Opportunity: Broadband	Applicant Organization:
Technology Opportunities Program	GOVNET LLC
Task: Submit Application - BTOP	Applicant Name:

Total Population in Proposed Service Area: 143
Total Number of Households in Service Area: 57
Total Number of Businesses in Service Area: 5

Total Number of Community Anchor Institutions and Public Safety Entities in Proposed Funded Service

Area: 1
Unemployment Rate in the Service Area: 15
Median Income in the Service Area: 20,369

Estimated Percentage of Households with Access to Broadband: 60 Estimated Percentage of Households Subscribing to Broadband: 34

Service Area Type: Middle Mile Service Area Name: Yarnell

Rural Classification of the Last Mile Service Area: Rural

Service Status of the Last Mile Service Area: Unserved

If Service Status is "Underserved" please select at least one applicable option from this list.

Total Square Miles in Service Area: 9

Total Population in Proposed Service Area: 645
Total Number of Households in Service Area: 359
Total Number of Businesses in Service Area: 12

Total Number of Community Anchor Institutions and Public Safety Entities in Proposed Funded Service

Area: 1
Unemployment Rate in the Service Area: 9
Median Income in the Service Area: 27,620

Estimated Percentage of Households with Access to Broadband: 10 Estimated Percentage of Households Subscribing to Broadband: 6

Service Area Type: Middle Mile Service Area Name: Young

Rural Classification of the Last Mile Service Area: Rural

Service Status of the Last Mile Service Area: Unserved

If Service Status is "Underserved" please select at least one applicable option from this list.



Submitted Date: Easygrants ID: 62	21
Funding Opportunity: Broadband	Applicant Organization:
Technology Opportunities Program	GOVNET LLC
Task: Submit Application - BTOP	Applicant Name:

Total Square Miles in Service Area: 42

Total Population in Proposed Service Area: 561
Total Number of Households in Service Area: 250
Total Number of Businesses in Service Area: 4

Total Number of Community Anchor Institutions and Public Safety Entities in Proposed Funded Service

Area: 2
Unemployment Rate in the Service Area: 10
Median Income in the Service Area: 26,227

Estimated Percentage of Households with Access to Broadband: 10 Estimated Percentage of Households Subscribing to Broadband: 6

Service Area Type: Middle Mile Service Area Name: Youngtown

Rural Classification of the Last Mile Service Area: Rural

Service Status of the Last Mile Service Area: Underserved

If Service Status is "Underserved" please select at least one applicable option from this list.

The rate of broadband subscribership for the proposed funded service area is 40% of households or less.

Total Square Miles in Service Area: 1

Total Population in Proposed Service Area: 3,010
Total Number of Households in Service Area: 1,783
Total Number of Businesses in Service Area: 90

Total Number of Community Anchor Institutions and Public Safety Entities in Proposed Funded Service

Area: 1
Unemployment Rate in the Service Area: 8
Median Income in the Service Area: 36.135

Estimated Percentage of Households with Access to Broadband: 67 Estimated Percentage of Households Subscribing to Broadband: 38

Service Area Type: Middle Mile
Service Area Name: Yuma
Rural Classification of the Last Mile Service Area: Non-Rural

Service Status of the Last Mile Service Area: Served



Submitted Date: Easygrants ID: 62	21
Funding Opportunity: Broadband	Applicant Organization:
Technology Opportunities Program	GOVNET LLC
Task: Submit Application - BTOP	Applicant Name:

If Service Status is "Underserved" please select at least one applicable option from this list.

Total Square Miles in Service Area: 107

Total Population in Proposed Service Area: 77,515
Total Number of Households in Service Area: 26,496
Total Number of Businesses in Service Area: 1,417

Total Number of Community Anchor Institutions and Public Safety Entities in Proposed Funded Service

Area: 4
Unemployment Rate in the Service Area: 20
Median Income in the Service Area: 21,925

Estimated Percentage of Households with Access to Broadband: 80 Estimated Percentage of Households Subscribing to Broadband: 46

F. Community Anchor Summary

Community Anchor Summary	
Schools (k-12)	82
Libraries	115
Medical and Healthcare Providers	26
Public Safety Entities	15
Community Colleges	14
Public Housing	0
Other Institutions of Higher Education	3
Other Community Support Organization	0
Other Government Facilities	26
TOTAL COMMUNITY ANCHOR	281



Submitted Date: Easygrants ID: 62	21
Funding Opportunity: Broadband	Applicant Organization:
Technology Opportunities Program	GOVNET LLC
Task: Submit Application - BTOP	Applicant Name:

INSTITUTIONS	
Historically Black colleges and Universities	0
Tribal Colleges and Universities	0
Alaska Native Serving Institutions	0
Hispanic Serving Institutions	0
Native Hawaiian Serving Institutions	0
TOTAL MINORITY SERVING INSTITUTIONS	0

G. Project Benefits

Demographics

Jobs	
How many direct jobs-years will be created from this project?	90
How many indirect jobs will be created from this project?	265
How many jobs will be induced from this project?	200

Methodology used to estimate jobs:

Methodology: www.whitehouse.gov/administration/eop/cea/Estimate-of-job-creation Every \$ 92,000.00 spent will create one (1) job-year; 64% of the job-years represent direct and indirect effects. 36% of the job-years are induced effects. Estimate of jobs for \$51 Million spent = \$17 million per year over 3 years.

Year	Spent Metho	d Number of Direct and Indirect Jobs Nur	nber of Induced Jobs
1	\$17,000,000	\$ 17,000,000/92,000=184.78 184.78*.64=118.25	5 184.78*.36= 66.53
2	\$17,000,000	\$ 17,000,000/92,000=184.78 184.78*.64=118.25	5 184.78*.36= 66.53



Submitted Date: Easygrants ID: 62	21
Funding Opportunity: Broadband	Applicant Organization:
Technology Opportunities Program	GOVNET LLC
Task: Submit Application - BTOP	Applicant Name:

3 \$17,000,000 \$17,000,000/92,000=184.78 184.78*.64=118.25 184.78*.36=66.53 Total \$51,000,000 \$51,000,000/92,000=554.34354.75199.59

(=30 Direct & 88 Indirect Job-Years Annually; or TOTAL = 90 Direct, 264 Indirect & 200 Induced)

Both indirect jobs and induced jobs are entirely in the private sector. Some direct jobs may represent workers hired directly by the government. But, for the American Recovery and Reinvestment Act, we anticipate that the vast majority of these are private sector jobs at firms working under contract on government projects or receiving grants or tax incentives for particular activities, such as weatherization.

Project Impact:

The potential impact of the SACCNet project is that it changes lives – possibly saving save them as well. Originally conceived almost 8 years ago, the vision was a connected Arizona: one where anyone in this rugged State (whether rural or urban) would have access to a network that improved public safety, education, government and ultimately, the quality of life for its citizens. Technological advances, governmental partnerships, and this funding opportunity have now created the perfect storm for Arizona.

While the Phoenix and Tucson

urban areas encompass 80% of the entire state population within just 10% of the land area, 90% of the state struggles for services and attention. Most all business transacted, commercial or government, flows to and from these urban areas. Unfortunately, the communication capabilities between the 'urban' and 'rural' in Arizona is often not well developed, nor is it able to provide high capacity broadband to these smaller areas. Thus, the population is forced to go to the larger cities for services and often employment. Until a broadband network is available to serve these rural areas in a cost-effective manner, they will continue to lag behind. A funding award for capital investment in the SACCNet project to assist these broadband deficient and economically depressed areas will provide untold future benefit to each community at large.



Submitted Date: Easygrants ID: 62	21
Funding Opportunity: Broadband	Applicant Organization:
Technology Opportunities Program	GOVNET LLC
Task: Submit Application - BTOP	Applicant Name:



Delivery of broadband will positively affect these communities. Community anchor institutions, including schools, libraries, and hospitals, will have an increased level of access and service. It is a cycle that feeds itself: high school students can access online classes and college credit courses; teachers can access better continuing education opportunity; libraries can increase the number of computers available for public use, including job seekers; county governments can utilize video-conferencing for seminars and resource sharing; consumers can access broadband for personal use and new small business creation.

A strategic initiative of the State of Arizona Government Information Technology Agency (GITA) is focused on creating a statewide infrastructure and developing "off ramps" to bring broadband to un-served & underserved service areas to stimulate economic development. In many towns and rural areas in Arizona, local providers can NOT expand their market or market share due to lack of facilities available and/or because the wholesale access service price offered does not support a business case.





Submitted Date: Easygrants ID: 62	21
Funding Opportunity: Broadband	Applicant Organization:
Technology Opportunities Program	GOVNET LLC
Task: Submit Application - BTOP	Applicant Name:

Task: Submit Application - BTOP	Applicant Name:
	ce areas, will allow for greatly reduced monthly ximizing broadband assimilation, expansion and
changed their network design after learning at in half. Another Last Mile provider near the N plan is dependent upon our success because, a	an Arizona Last Mile applicant completely bout the project because it cut their operating costs Mexican border has stated that his entire business to current wholesale prices and inconsistent quality ler, he cannot make a sustainable business case.
now adjust and improve their business model	SACCNet is pleased to work with all Last Milevices, especially current RUS borrowers that can because of more affordable Middle Mile facilities.
rugged beauty and untouched deserts. "Untou expansion in rural areas is a public safety prio Grand Canyon receives over 5,000,000 annual	in the US. Outside of the main Visitor Centers at
	The SACCNet project will provide both vide cellular backhaul to bring commercial service or Need & Support from Ms. Maureen Jackson



Submitted Date: Easygrants ID: 62	21
Funding Opportunity: Broadband	Applicant Organization:
Technology Opportunities Program	GOVNET LLC
Task: Submit Application - BTOP	Applicant Name:

CIO of Coconino County, detailing the issues with current service (or lack of) and the need for broadband to such a heavily traveled remote destination.

Thus, just as funding for the interstate highway system did decades ago, funding the SACCNet project will provide the capital investment needed to provide the infrastructure for broadband service that will facilitate collaboration among many public and private entities for the advancement of public safety, education, and health as well as provide greater service to state governments

Vulnerable Populations:

The SACCNet project will reach many vulnerable populations within the State of Arizona boundaries. 106 of the proposed service areas are classified rural in population (less than 20,000 people) and location. Citizens in these areas are at-risk for higher unemployment and fewer educational opportunities. By connecting the local community colleges and state universities, the local schools and libraries are able to help close the digital divide and offer new avenues for development.

A cooperative relationship provides the tribal areas with direct access to government agencies and a shared platform to access the critical public safety and educational resources available via SACCNet.

Level of Need:

SACCNet represents a statewide Middle Mile infrastructure proposing to connect 130 service areas and provide critical communication services to over 281 strategic community anchor institutions in Arizona. Currently, there is no such infrastructure in the state, only smaller commercial service providers that offer single-path fiber lines near the surface subject to accidental cuts that can sever entire communities – even down to dial tone.

ł


The town of Safford, Arizona – County Seat of Graham County, population 6,999 is serviced by a single fiber path and has experienced several fiber cuts. County government operations come to a halt as many services are provided online and their phone system is voice-over internet (VOIP) service. Credit cards become useless, forcing people to leave shopping carts in aisles. Online selling/buying of copper cannot be performed by the largest mine operator in the world.



Submitted Date: Easygrants ID: 62	21
Funding Opportunity: Broadband	Applicant Organization:
Technology Opportunities Program	GOVNET LLC
Task: Submit Application - BTOP	Applicant Name:

911 calls cannot be made. The hospital loses internal communication with ambulances and inbound helicopters. The town and surrounding community are essentially shut down for six hours or more. Sounds archaic? This fiber has been cut three times in the last year alone.

SACCNet will provide a primary source of high capacity broadband access to many anchor institutions; for some, it will supply a more cost-effective option in areas with no competition; and for public safety agencies, it is an absolutely critical alternate fail-safe source that has not been available previously. In times of emergency, public safety is placed at risk by relying on one sole method of communication, which could easily be affected by the incident causing the emergency situation.



access very expensive satellite broadband service and has connection challenges, so they operate as if broadband did not exist.



Submitted Date: Easygrants ID: 62	21
Funding Opportunity: Broadband	Applicant Organization:
Technology Opportunities Program	GOVNET LLC
Task: Submit Application - BTOP	Applicant Name:

Through long-term telecom relationships that have developed over time in the state, discussions have occurred with the existing service providers.
The flexible capacity of 100-300Mbps of service availability on SACCNet allows anchor institutions the ability to take advantage of the latest technology to improve their productivity, rather than be limited by current capacity of a T1 line. Voice, video and data applications will elevate the performance of public safety agencies and first responders.
GovNET is committed to developing SACCNet to provide the latest in technology and security for public safety.

106 of the 130 proposed service areas in Arizona are un-served or underserved by current definition. 14 qualify as un-served, and 92 as underserved areas. Per GITA, it is estimated that up to 1 Million citizens in Arizona do not have access to even FCC definitions of Broadband (download at 768k and upload at 200k). Specifically, of Arizona's 225 communities of greater than 500 people, roughly 45 have NO broadband availability and almost 20% are un-served. Though Providers indicate that over 80% of Arizona's rural communities have access to DSL, such reported coverage is mainly in the more dense population centers of those communities, leaving as many as 50% of the population outside of DSL coverage areas. This nets to a more



Submitted Date: Easygrants ID: 62	21
Funding Opportunity: Broadband	Applicant Organization:
Technology Opportunities Program	GOVNET LLC
Task: Submit Application - BTOP	Applicant Name:

realistic 40% of the entire area HAVING access, and even closer to a net 20% of the population that SUBSCRIBES to broadband (using average 57% of people subscribe). More accurate access availability measurements is available for the larger rural areas, thus with most locations qualifying as "underserved" for LESS than 40% subscription rate. The Department of Education has reported that 20% of Arizona"s School Districts have schools within the district with only Dial-up (56k) connection to the Internet.

The State of Arizona is struggling economically, as its citizens are losing employment and homes at unprecedented record levels. The latest data available from the Bureau of Labor and Bureau of Economic Analysis highlights that 12 of 15 Arizona counties are labeled "economically distressed" with average income and unemployment higher than the national averages. Consumers are cutting expenses from their household budgets and Internet subscription is dramatically declining in the rural areas. Conversely, the State Libraries have never been busier and unable to keep up with the patron demand to access the Internet at no charge as most job applications needed to be filled out online. Cost of service limits broadband access and expansion for those that need it most.

Preliminary findings by the FCC, s National Broadband Plan Task Force indicate that broadband service in un-served and underserved areas is limited due to insufficient capacity and to significantly higher costs of deploying Middle Mile services in many areas. Insufficient Middle Mile broadband service not only limits the availability and affordability of last mile broadband connectivity for consumers and businesses, but it also diminishes the effectiveness of community anchor institutions in fulfilling their missions.

H. Technology

Technology Type

Indicate the technology that will be used to deliver last mile services. The following items were selected:

Wireless - Terrestrial Fixed

Other:

Technology Questions

Methodology for Area Status:



Submitted Date: Easygrants ID: 62	21
Funding Opportunity: Broadband	Applicant Organization:
Technology Opportunities Program	GOVNET LLC
Task: Submit Application - BTOP	Applicant Name:

Arizona is a mostly rural state, with only three major population centers that hold 90% of the state state sesidents. The remaining 10% of people are spread out over 80% of the surface area. Consequently, the SACCNet project has mostly rural markets, many considered "remote rural" in Round 1 NOFA, so current data collection is spotty at best.

e began our market research with data Arizona

Government Information Technology Agency (GITA), who was awarded a BTOP State Mapping. While their data collection is still in process, we used the information provided and refined it further based on our intimate market knowledge and grass roots service discussions with Anchor Institution throughout the state. Arizona has an average" internet service adoption rate of 57% among the state population, which is skewed urban. In rural areas that are more challenging to obtain accurate subscriber information, we often applied the average rate to the percent of broadband availability in each market – although in rural markets, the adoption rate is much lower due to cost per income ratio and higher unemployment rates in the smaller markets. Per GITA, it is estimated that up to 1 Million citizens in Arizona are unserved. Specifically, of Arizona's 225 communities of greater than 500 people, roughly 45 have NO broadband availability. Though Providers indicate that 80% of Arizona's rural communities have access to DSL, such reported coverage is mainly in the more dense centers of those communities, leaving as many as 50% of the town outside of DSL areas. This nets to a more realistic 40% of the entire area HAVING access, and even closer to a net 20% of the population that SUBSCRIBES to broadband (using average 57% of people subscribe). More accurate access availability is available for the larger rural areas, thus with most locations qualifying as "underserved" for LESS than 40% subscription rate. The Department of Education has reported that 20% of Arizona's School Districts have schools within the district with only Dial-up (56k) connection to the Internet. GovNET also utilized a color-coded Zip Code Map created by BroadbandBreakfast.com to overlay onto our project Service Areas to determine broadband availability in each location per their use of FCC Form 477 data. This information allowed us to confirm areas "with Households and NO access to Broadband" and thus, labeled such locations as "unserved" areas. We also utilized our personal, direct market knowledge for actual access to broadband. As a Middle Mile project, we talk extensively with multiple Last Mile providers and Anchor Institutions in these markets and intimately understand the challenges they face accessing cost-effective broadband.

Description of Network Openness:



Submitted Date: Easygrants ID: 62	21
Funding Opportunity: Broadband	Applicant Organization:
Technology Opportunities Program	GOVNET LLC
Task: Submit Application - BTOP	Applicant Name:

GovNET,,s and as such, normal practice is network openness, application of neutral bandwidth, flexible

interconnection and fair treatment to all. GovNET is regulated under the SONET and Native IP Transport Standard: FCC 47 CFR Part 101, as a Fixed Microwave Service, Subpart I Common Carrier Fixed Point-to-Point Microwave Service Provider. Under these rules, GovNET is not categorized as a broadband provider but has set its own guidelines to follow non-discrimination and interconnection practices. Please see www.govnet.net for public display of policies.

GovNET commits to the following Nondiscrimination and Interconnection Obligations with regard to its statewide Arizona Middle Mile network:

GovNET will:

- Adhere to the principles contained in the FCC,,s Internet Policy Statement;
- Not show favoritism to any lawful Internet applications and content over others;
- Display any network management policies in a prominent location on the service providers web page (www.govnet.net) and provide notice to customers on any changes to these policies;
- Connect to the public Internet directly or indirectly, such that the project is not an entirely private closed network;
- Offer interconnection, where technically feasible without exceeding current or reasonably anticipated capacity limitations, on reasonable rates and terms to be negotiated with requesting parties;
- GovNET will offer wholesale access of available network services to Last Mile Providers to assist the expansion of end-user broadband access;
- GovNET will negotiate in good faith with all parties making a bona fide request for interconnection, and will not discriminate; and
- GovNET agrees to go to binding private arbitration should a valid dispute for interconnection obligation occur.

All of the requirements shall be subject to the needs of law enforcement and reasonable network management, in fact, law enforcement will be direct users of our network. GovNET will enact greater-than-required standards for network security, as the highest levels are demanded for our clients/users.

System Design:



Submitted Date: Easygrants ID: 62	21
Funding Opportunity: Broadband	Applicant Organization:
Technology Opportunities Program	GOVNET LLC
Task: Submit Application - BTOP	Applicant Name:





Submitted Date: Easygrants ID: 62	21
Funding Opportunity: Broadband	Applicant Organization:
Technology Opportunities Program	GOVNET LLC
Task: Submit Application - BTOP	Applicant Name:





Submitted Date: Easygrants ID: 62	21
Funding Opportunity: Broadband	Applicant Organization:
Technology Opportunities Program	GOVNET LLC
Task: Submit Application - BTOP	Applicant Name:



Is the applicant seeking a waiver pursuant to section IX.C of the NOFA so as to sell or lease portions of the award-funded broadband facilities during their life?

No

I. Project Budget

Project Budget		
	Federal Grant Request	Match
Last Mile	0	0
Middle Mile	39,274,877	12,664,258
Total	39,274,877	12,664,258

Project Budget Total: \$51,939,135

Match Percent: 24.4%


Projects Outside Recommended Funding Range:

▶

Outside Leverage	
Applicant is providing matching funds of at least 20% towards the total eligible project costs?	Yes
Matching cost detail	GovNET, and its partners, are providing a 24% cost match for this project, totaling \$12,664,258.



Submitted Date: Easygrants ID: 62	21
Funding Opportunity: Broadband	Applicant Organization:
Technology Opportunities Program	GOVNET LLC
Task: Submit Application - BTOP	Applicant Name:



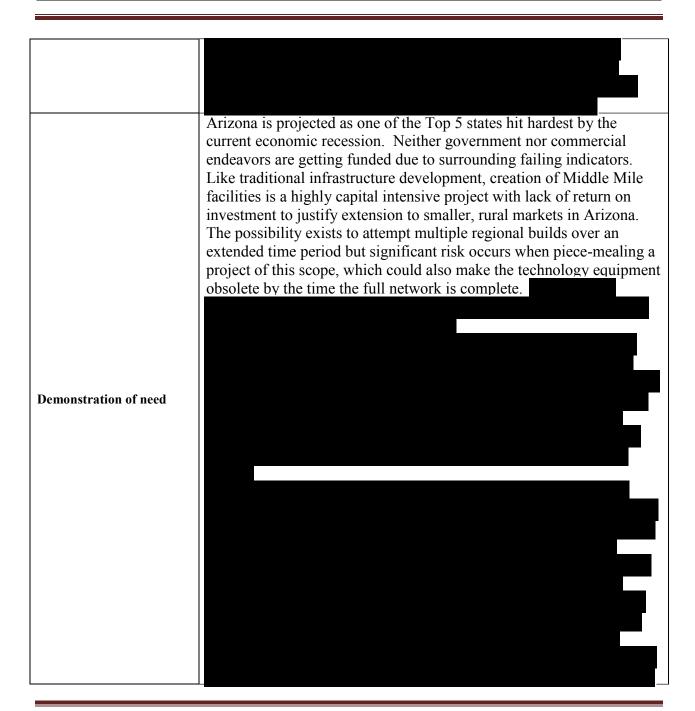


Submitted Date: Easygrants ID: 62	21
Funding Opportunity: Broadband	Applicant Organization:
Technology Opportunities Program	GOVNET LLC
Task: Submit Application - BTOP	Applicant Name:

	GovNET is not receiving, nor as it applied for, any federal support in the same
Unjust enrichment	proposed funded service area as the proposed BTOP project.
Disclosure of federal and/or state funding sources	
Budget reasonableness	The costs proposed by the SACCNet project are extremely reasonable and thoroughly researched. The intent is to make a statewide sustainable network for long-term use by the comprehensive community. GovNET intimately knows the pricing of other Middle Mile competitors and feels it can offer an innovative network that significantly reduces cost to the user. The cost savings from reduced community institution/state and county agencies expenditures benefits the community as whole.



Submitted Date: Easygrants ID: 62	21
Funding Opportunity: Broadband	Applicant Organization:
Technology Opportunities Program	GOVNET LLC
Task: Submit Application - BTOP	Applicant Name:





Submitted Date: Easygrants ID: 62	21
Funding Opportunity: Broadband	Applicant Organization:
Technology Opportunities Program	GOVNET LLC
Task: Submit Application - BTOP	Applicant Name:



Funds to States/Territories

States	Amount of Federal Grant Request	
Arizona	39,274,877	

Funds to States/Territories Total: \$39,274,877

J. Historical Financials

Matching Funds			
	2007	2008	2009
Revenue			
Expenditures			
Net Assets			
Change in Net Assets from Prior Year			
Bond Rating (if applicable)			



Submitted Date: Easygrants ID: 62	21
Funding Opportunity: Broadband	Applicant Organization:
Technology Opportunities Program	GOVNET LLC
Task: Submit Application - BTOP	Applicant Name:

K. Project Readiness

BTOP Organizational Readiness






Submitted Date: Easygrants ID: 62	21
Funding Opportunity: Broadband	Applicant Organization:
Technology Opportunities Program	GOVNET LLC
Task: Submit Application - BTOP	Applicant Name:

GovNET is already working with a professional information technology staffing agency to find the best available manpower to join a spirited and innovative environment. In addition, GovNET has also allocated internal personnel as well as external consultants to work with the local government agencies, utilities, and relevant organizations to effect the network deployment. GovNET has worked through these procedures and processes with various entities during the concept and implementation of this network, and has become very familiar with such mechanisms.

Construction and Vendor Contracts





Submitted Date: Easygrants ID: 62	21
Funding Opportunity: Broadband	Applicant Organization:
Technology Opportunities Program	GOVNET LLC
Task: Submit Application - BTOP	Applicant Name

SPIN Number

Applicant (GovNET) SPIN #: 143033848

Approved 11/16/2009

GovNET received a SPIN number from USAC in the Fall 2009 in anticipation of Round 1 loan funding via RUS/BIP. Due to timing of learning the fate of the BIP application which was after the E-Rate Form 471 closing date, GovNET was unable to respond to any Form 470's for July 2010 service start date.

L. Environmental Questionnaire

Project Description



Submitted Date: Easygrants ID: 62	21
Funding Opportunity: Broadband	Applicant Organization:
Technology Opportunities Program	GOVNET LLC
Task: Submit Application - BTOP	Applicant Name:



Property Changes



Buildings



Wetlands

There are no wetlands present on any of the backbone or community interconnection points.

Critical Habitats

A link to each applicable County's site endangered species list and appropriate specie accounts per site is provided in 18.18 Supplement.

Floodplain



Submitted Date: Easygrants ID: 62	21
Funding Opportunity: Broadband	Applicant Organization:
Technology Opportunities Program	GOVNET LLC
Task: Submit Application - BTOP	Applicant Name:

Please see Section 18.18 Supplement for specific breakdown of floodplain determination per site.

Protected Land

There is no network construction activity located on any historic properties or on cultural resources

Coastal Area

There are no coastal areas present on any of the backbone or community interconnection points.

Brownfield

There are no brownfields present on any of the backbone or community interconnection points.



Submitted Date: Easygrants ID: 62	21
Funding Opportunity: Broadband	Applicant Organization:
Technology Opportunities Program	GOVNET LLC
Task: Submit Application - BTOP	Applicant Name

Uploads

The following pages contain the following uploads provided by the applicant:

Upload Name	File Name	Uploaded By	Uploaded Date
Service Offerings and Competitor Data			03/26/2010
Network Diagram			03/26/2010
Build Out Timeline			03/26/2010
List of Community Anchors and Points of Interest			03/26/2010
Management Team Resumes and Organization Chart			03/26/2010
Government and Key Partnerships			03/25/2010



Submitted Date: Easygrants ID: 62	21
Funding Opportunity: Broadband	Applicant Organization:
Technology Opportunities Program	GOVNET LLC
Task: Submit Application - BTOP	Applicant Name:

Government and Key Partnerships		03/25/2010
Government and Key Partnerships		03/25/2010
Government and Key Partnerships		25/2010
Government and Key Partnerships		03/25/2010
Government and Key Partnerships		03/25/2010



Submitted Date: Easygrants ID: 62	21
Funding Opportunity: Broadband	Applicant Organization:
Technology Opportunities Program	GOVNET LLC
Task: Submit Application - BTOP	Applicant Name:

Government and Key Partnerships		03/25/2010
Government and Key Partnerships		03/25/2010
Government and Key Partnerships		03/26/2010
Government and Key Partnerships		03/26/2010
Government and Key Partnerships		03/26/2010



Submitted Date: Easygrants ID: 62	21
Funding Opportunity: Broadband	Applicant Organization:
Technology Opportunities Program	GOVNET LLC
Task: Submit Application - BTOP	Applicant Name

Government and Key Partnerships		03/26/2010
Government and Key Partnerships		03/26/2010
Government and Key Partnerships		03/26/2010
Historical Financial Statements		03/26/2010
Budget Narrative		03/26/2010
Detailed Budget		03/26/2010
Pro-forma Forecast		03/26/2010
Subscriber Estimates		03/26/2010
Dashboard Metrics		03/26/2010



Submitted Date: Easygrants ID: 62	21
Funding Opportunity: Broadband	Applicant Organization:
Technology Opportunities Program	GOVNET LLC
Task: Submit Application - BTOP	Applicant Name:

Service Area Data		03/26/2010
Network Maps		03/26/2010
BTOP Certifications		03/26/2010
SF-424 C and D		03/26/2010
Supplemental Information		03/26/2010