



March 25, 2010

Pat Lien Systems Manager Opportunity Florida

Subject: Protected Ring and Internet Access - Opportunity Florida

Dear Pat,

Here is some network information and deal terms for the "Opportunity Florida" project. The "Opportunity Florida" ring will be fully protected with 2 nodes each having 1,000 Mbps of transport capacity. Each handoff will be Gig-E. These locations will be connected and backhauled to the closest Level 3 core router for Internet connectivity.

We will establish an Aggregate Committed Data Rate (ACDR) billing arrangement. This allows both locations to contribute to a single IP commitment. The ACDR commitment for this project is 200 Mbps with the ability to burst in aggregate of 2,000 Mbps. The total IRU price for IP is \$300,000. The price per megabit beyond the 200 Mbps ACDR is \$10/Mbps. This IP pricing will not change.

We are in the final stages of completing the Hard Cost Estimates (HCE) for the 2 node ring. The HCE's will be completed within the next 3-4 weeks. Although the pricing is still in a budgetary phase we feel that the final price should be within 10% of the proposed price. The current proposed IRU price is \$1,900,000.00. The approximate timeline for implementation is 120 days from the time Level 3 has a fully executed contract and receipt of funds.

The total budgetary estimate for 5 year IRU of Level 3: IP Services and Transport Connectivity equal \$2,200,000.00

I will follow up with the final figures as soon as possible. Please contact me with any questions.

Best Regards,

## **Douglas James**

Level 3 Communications, LLC 380 South Lake Destiny Drive Orlando, FL 32810-6226 www.Level3.com



March 25, 2010

Pat Lien Systems Manager Florida's Heartland REDI, Inc

Subject: Protected Ring and Internet Access - FHREDI

Dear Pat,

Here is some network information and deal terms for the FHREDI project. The FHREDI ring will be fully protected with 3 nodes each having 1,000 Mbps of transport capacity. Each handoff will be Gig-E. These locations will be connected and backhauled to the closest Level 3 core router for Internet connectivity.

We will establish an Aggregate Committed Data Rate (ACDR) billing arrangement. This allows all 3 locations to contribute to a single IP commitment. The ACDR commitment for this project is 300 Mbps with the ability to burst in aggregate of 3,000 Mbps. The total IRU price for IP is \$450,000. The price per megabit beyond the 300 Mbps ACDR is \$10/Mbps. This IP pricing will not change.

We are in the final stages of completing the Hard Cost Estimates (HCE) for the 3 node ring. The HCE's will be completed within the next 3-4 weeks. Although the pricing is still in a budgetary phase we feel that the final price should be within 10% of the proposed price. The current proposed IRU price is \$2,850,000.00. The approximate timeline for implementation is 120 days from the time Level 3 has a fully executed contract and receipt of funds.

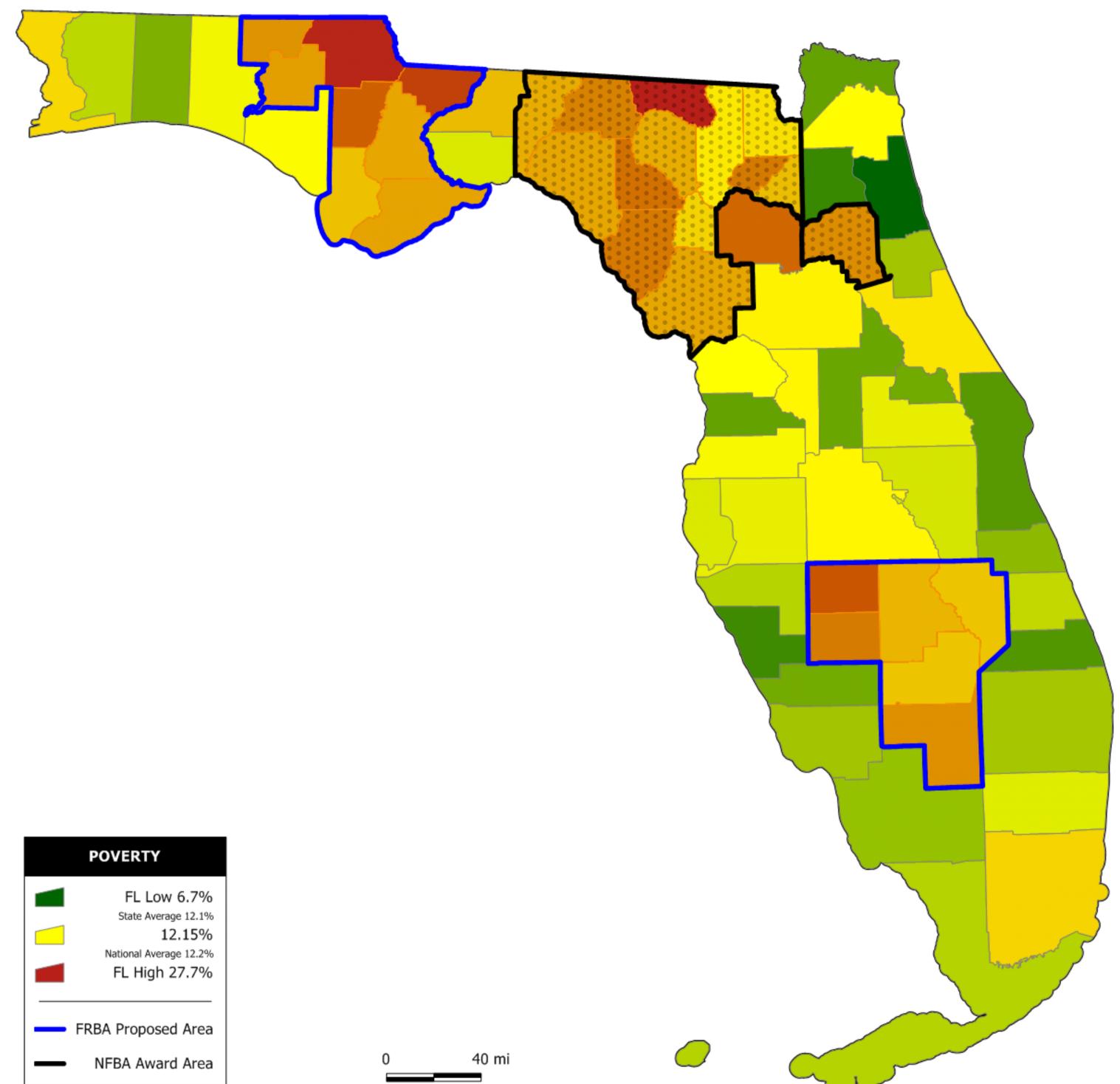
The total budgetary estimate for 5 year IRU of Level 3: IP Services and Transport Connectivity equal \$3,300,000.00

I will follow up with the final figures as soon as possible. Please contact me with any questions.

Best Regards,

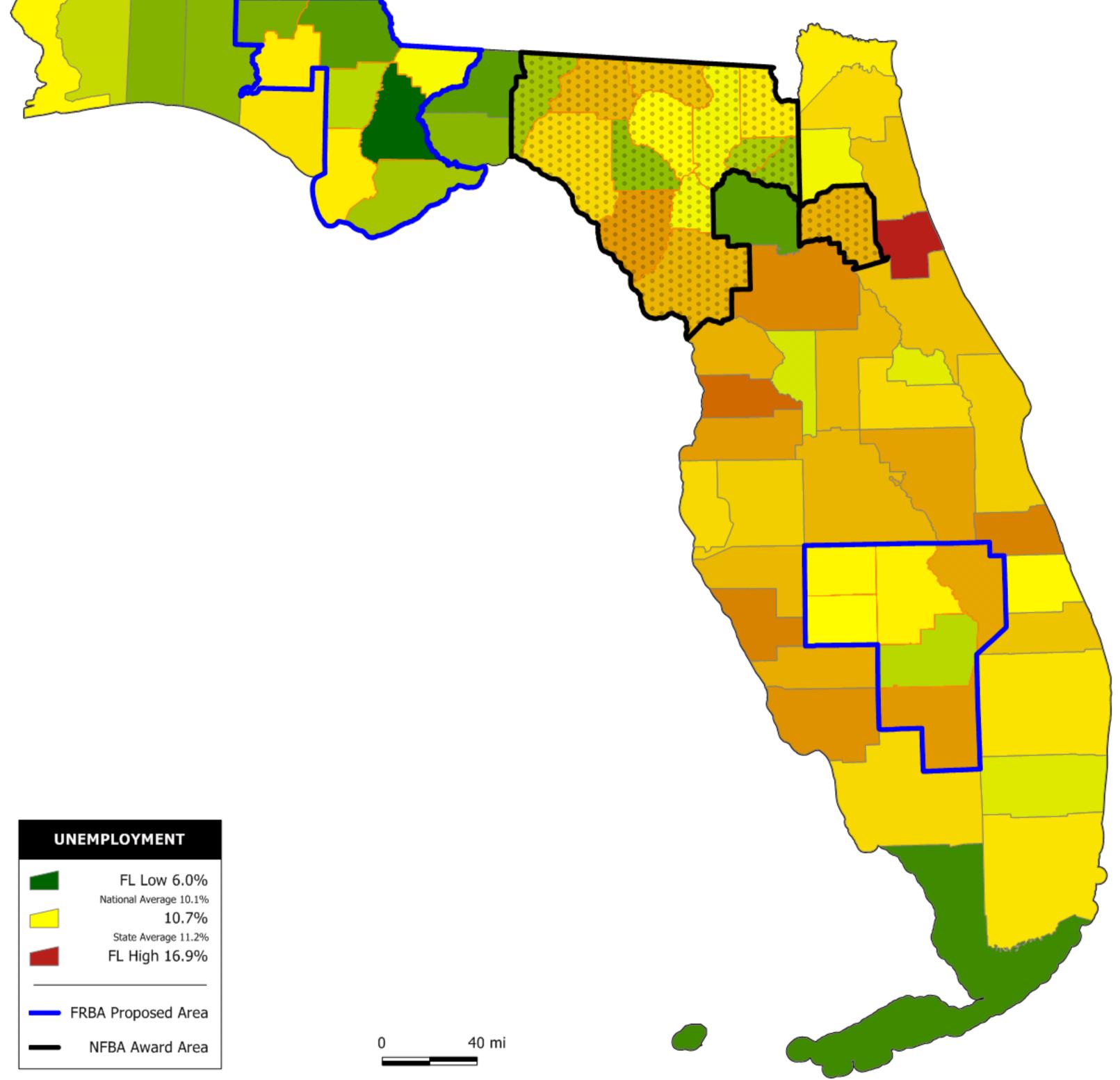
## **Douglas James**

Level 3 Communications, LLC 380 South Lake Destiny Drive Orlando, FL 32810-6226 www.Level3.com

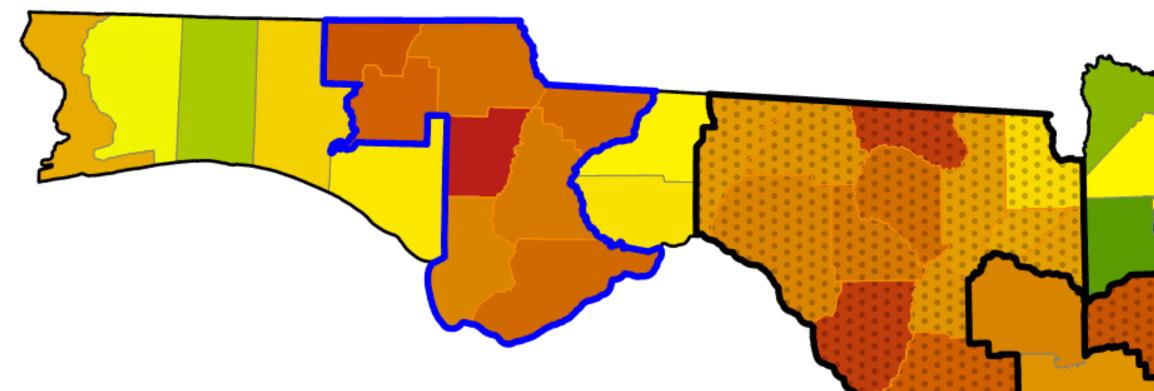




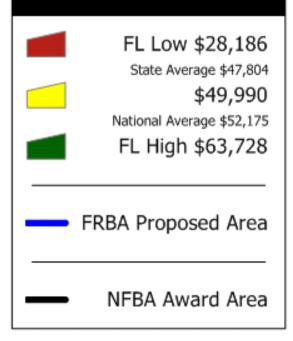








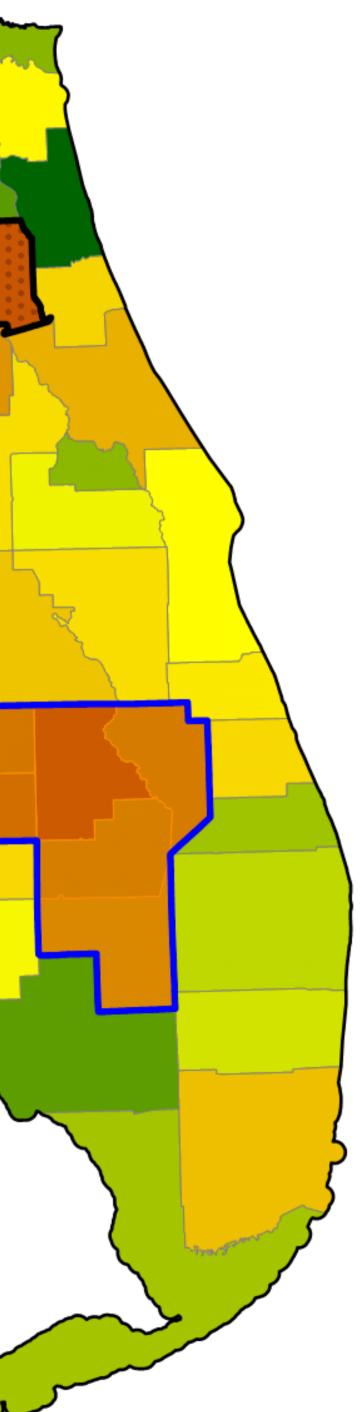
## MEDIAN HH INCOME

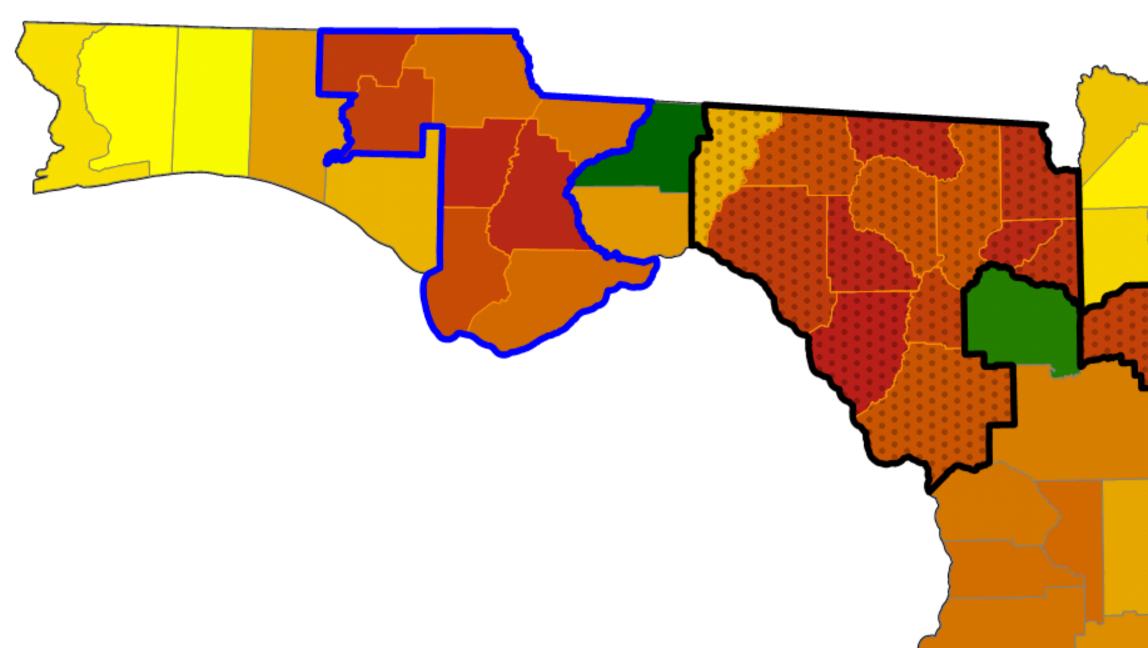


40 mi

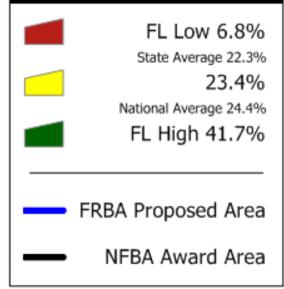
0





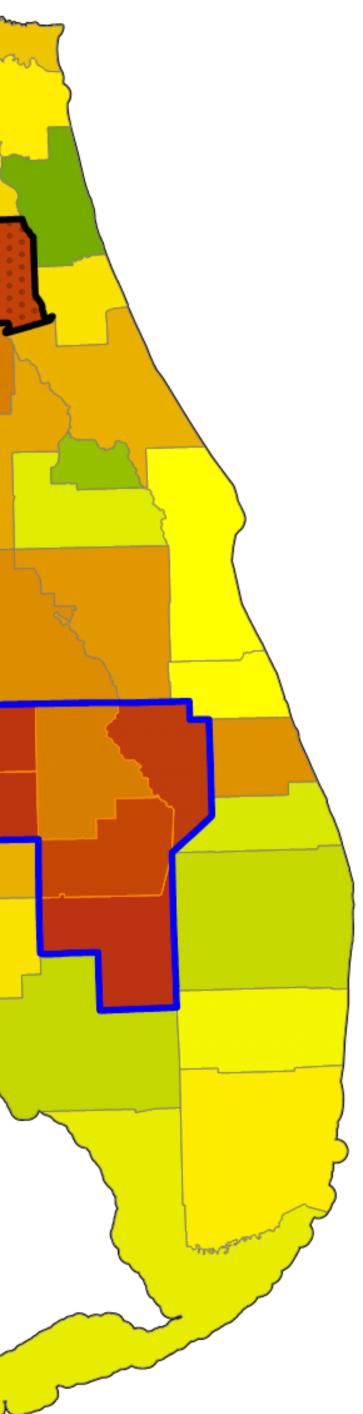


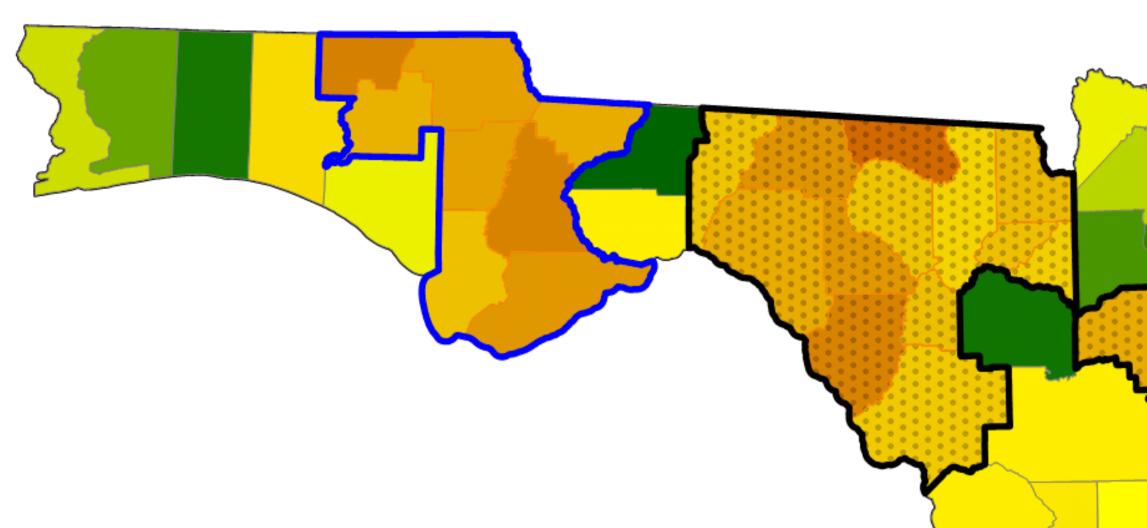
# EDUCATION BA/BS



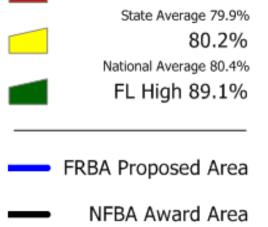
0 40 mi





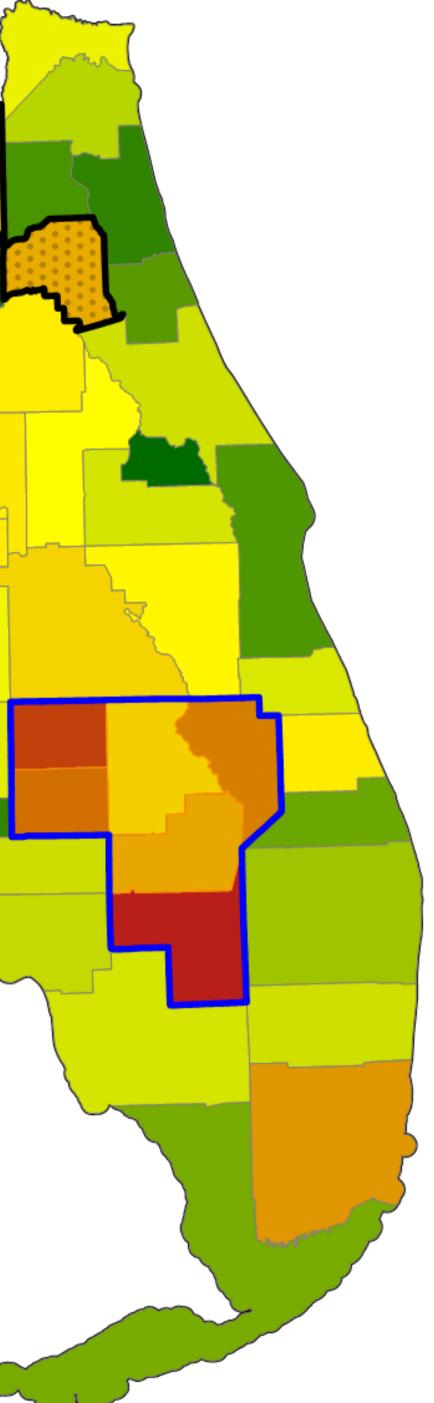


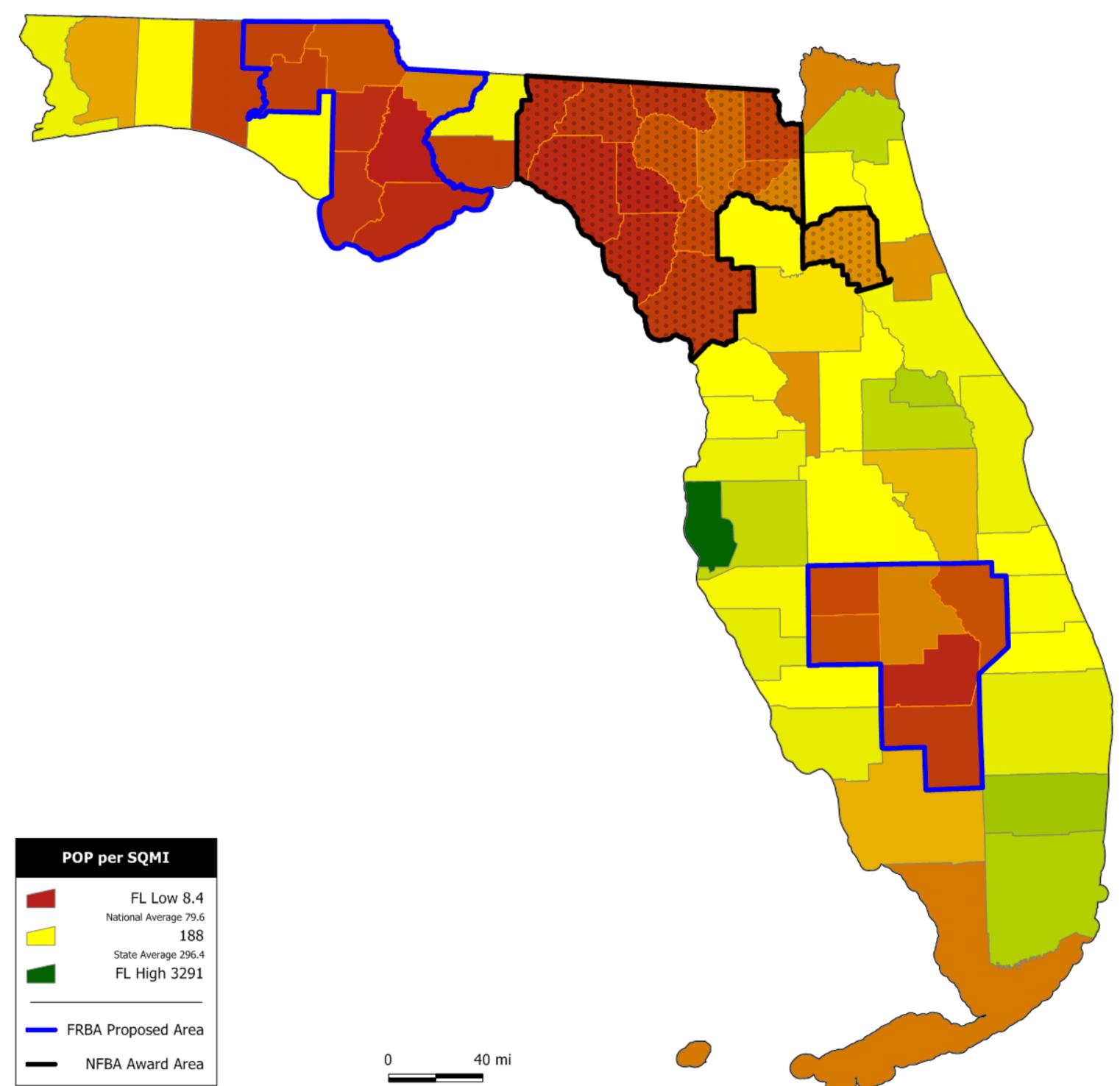
# FL Low 54.2%

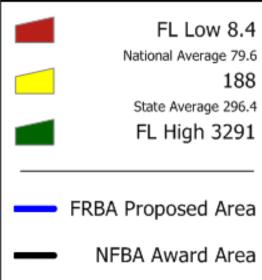


0\_\_\_\_\_40 mi

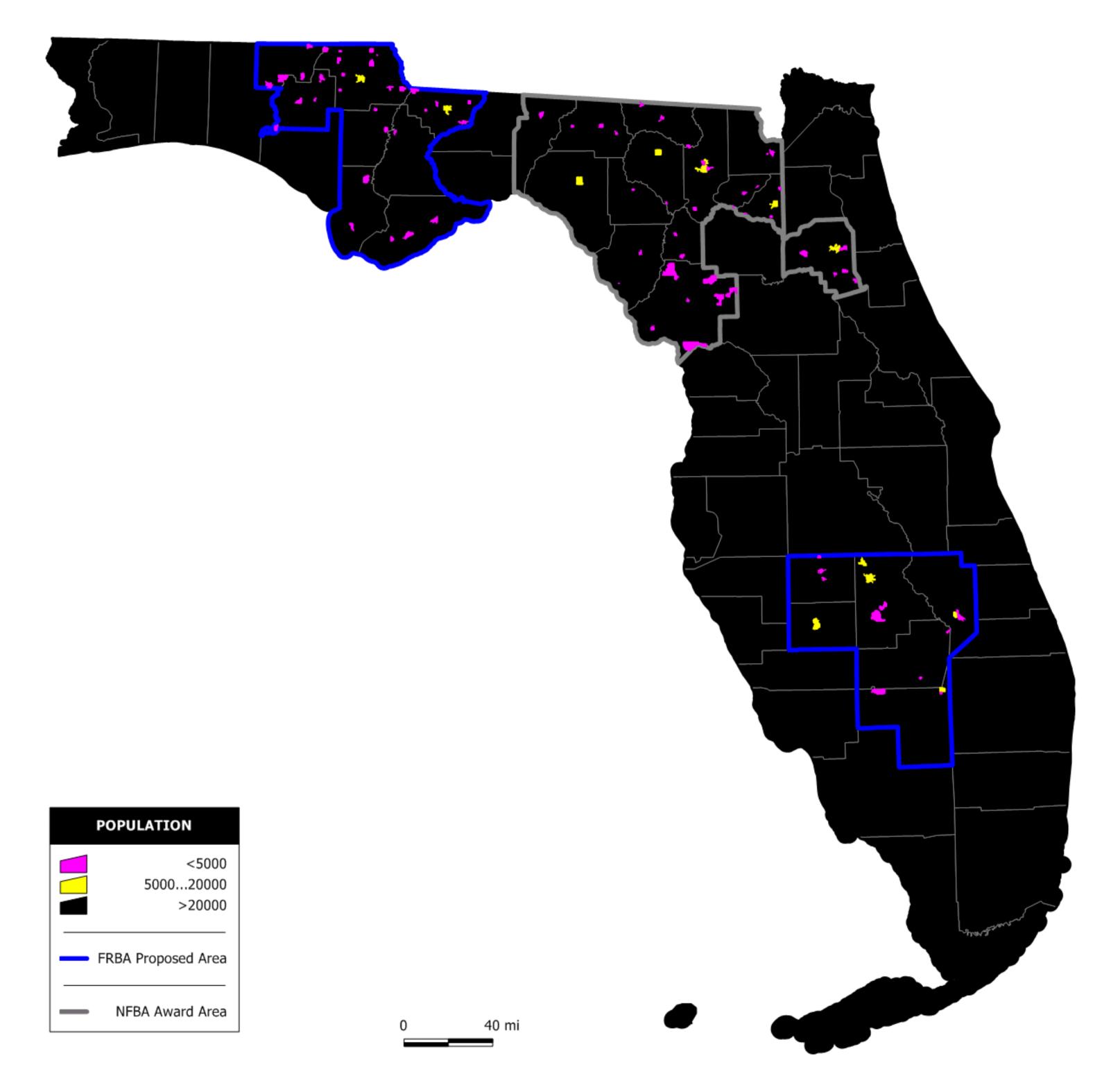


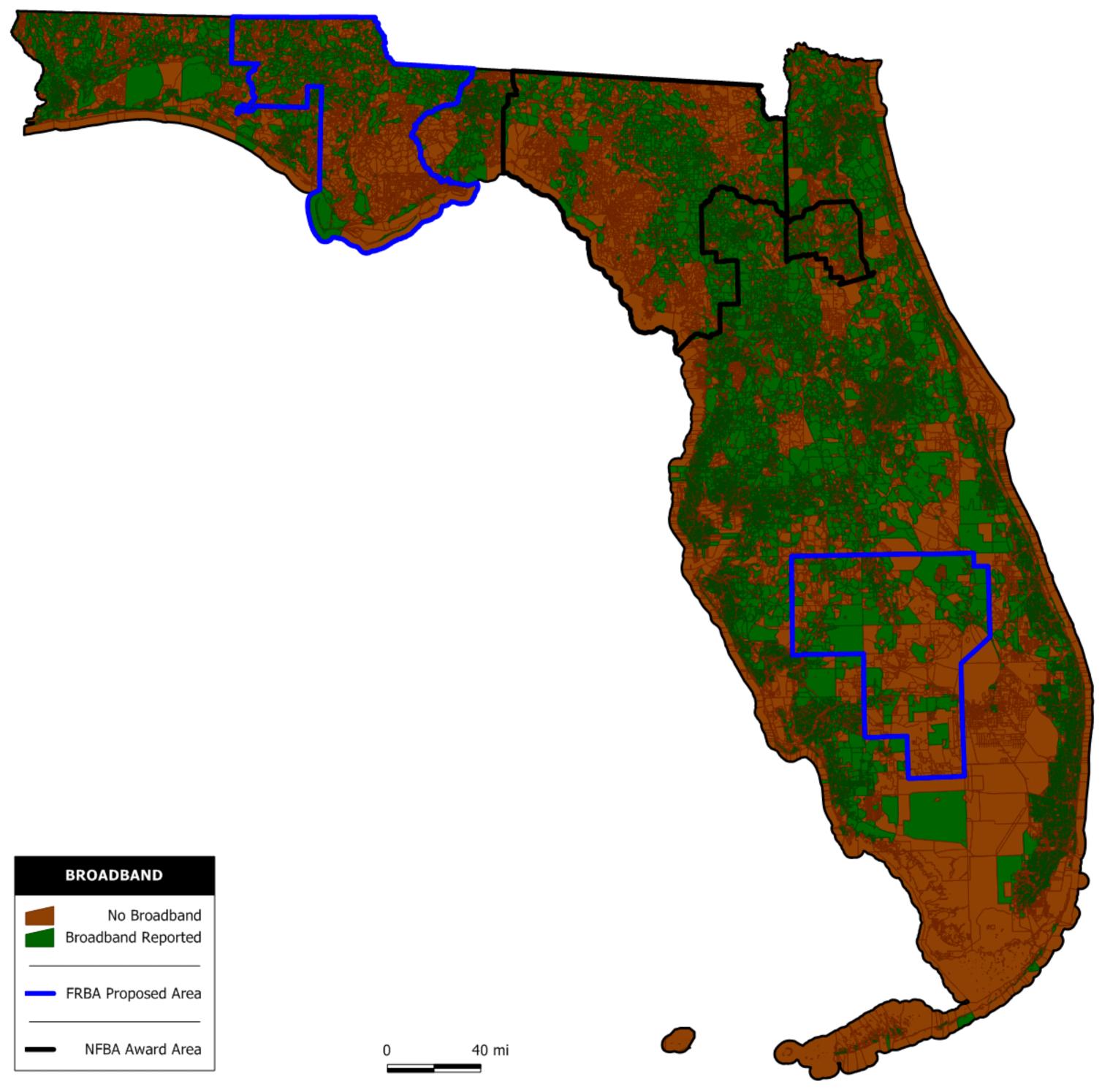







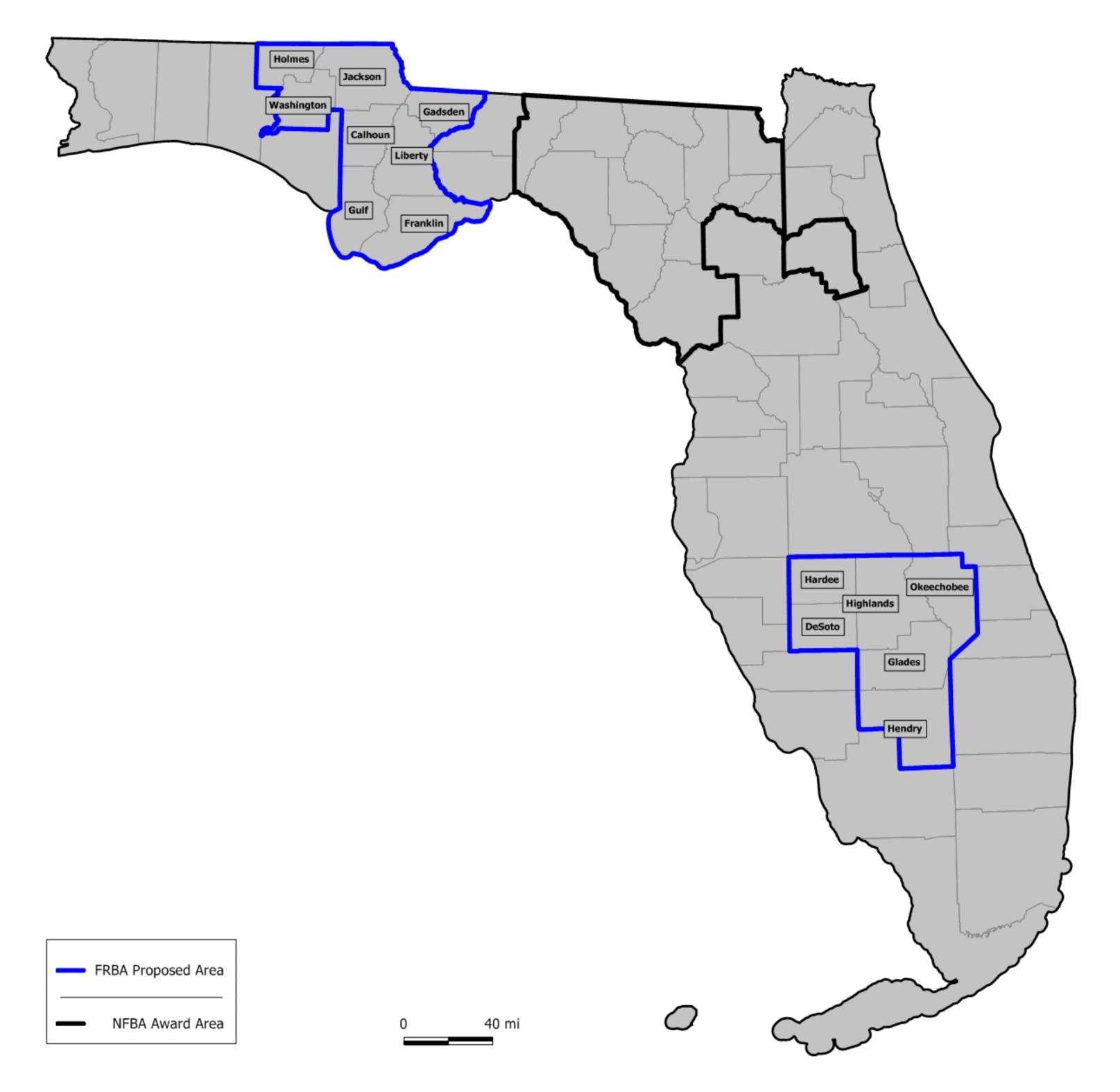












#### Quote for Keenwire

Program: ARRA Broadband Type: Modular Price Quote Quote by: Steve Wells, Regional Government Sales Director

Product ASR1002-5G/K9 ASR1002-PWR-AC CAB-AC-RA MEMUSB-1024FT SFP-GE-S ASR1000-ESP5 SASR1R1-AESK9-24SR CON-SNT-ASR1KESP CON-SNT-ASR1KESP CON-SNT-25GK9 CON-SNT-R1AE24S	Description ASR1002 w/ESP-5G,AESK9,4GB DRAM Cisco ASR1002 AC Power Supply Power Cord,110V, Right Angle 1GB USB Flash Token 1000BASE-SX SFP (DOM) ASR1K Embedded Services Processor,5Gbps,Crypto,ASR1002 only Cisco ASR 1000 Series RP1 ADVANCED ENTERPRISE SERVICES SMARTNET 8X5XNBD ASR1K Embedded Services Processor,5Gbps SMARTNET 8X5XNBD ASR1K Embedded Services Processor,5Gbps SMARTNET 8X5XNBD ASR1002 w/ESP-5G,AESK9 SMARTNET 8X5XNBD Cisco ASR 1000 Series	Quantity 1 2 2 1 4 1 1 1 1 1	0 0 0 Parts Total 0 0	\$ \$ \$	e 40,000.00 - 850.00 2,200.00 - 43,050.00 768.00 1,152.00 640.00 2,560.00
Product ASR1002-10G-HA/K9 SPA-8X1GE-V2 SFP-GE-S ASR1002-PWR-AC CAB-AC-RA MEMUSB-1024FT ASR1000-SPA ASR1000-ESP10 FLASR1-IOSRED-RTU SASR1R1-AESK9-24SR	Description ASR1002 HA Bundle w/ ESP-10G,AESK9,License,4GB DRAM Cisco 8-Port Gigabit Ethernet Shared Port Adapter 1000BASE-SX SFP (DOM) Cisco ASR1002 AC Power Supply Power Cord,110V, Right Angle 1GB USB Flash Token SPA for ASR1000; No Physical Part; For Tracking Only Cisco ASR1000 Embedded Services Processor, 10G,Crypto SW Redundancy Right-To-Use Feat Lic for ASR1000 Series Cisco ASR 1000 Series RP1 ADVANCED ENTERPRISE SERVICES	Quantity 1 16 2 2 1 1 1 1 1 1	60000 25000 550 0 0 850	<u>Pric</u>	e 60,000.00 50,000.00 8,800.00 0.00 850.00 0.00 0.00 0.00 0.00 0
CON-SNTE-ASRESP10 CON-SNTE-210GHAK9 CON-SNTE-ASR1IOS CON-SNTE-R1AE24S CON-SNTE-8X1GEV2	SMARTNET 8X5X4 Cisco ASR1000 Embedded Services Processo SMARTNET 8X5X4 ASR1002 HA Bundle w/ESP-10G,AESK9,Lic SMARTNET 8X5X4 SW Redundancy Right-To-Use Feat Lic SMARTNET 8X5X4 Cisco ASR 1000 Series SMARTNET 8X5X4 8-Port Gigabit Enet Shared Pt Adptr	1 1 1 1 2	1,670.00 320 640		119,650.00 2506 1670 320 640 2900 8036

Product Description Quantity Discount Unit Price **Extended Price** CRS-4/S Cisco CRS-1 Series 4 Slots Carrier Routing System 0 90,000.00 \$ 90,000.00 \$ 1 CRS-4-DC-KIT CRS-1 4 Slot System DC Kit 1 0 \$ \$ -CRS-4-DOOR-KIT CRS-1 4 Slot System Door Kit 0 \$ \_ 1 -\$ CRS-8-RP Cisco CRS-1 Series 8 Slots Route Processor 1 0 \$ \$ XC-RPK9-03.08 Cisco IOS XR IP/MPLS Core Software 3DES 0 \$ 12,500.00 \$ 12,500.00 1 CRS-FLASH-DISK-4G CRS-1 4GB Flash Disk 1 0 \$ \$ 4-10GE-ITU/C Cisco CRS-1 4x10GE (C-band) DWDM PLIM 0 160,000.00 \$ 160,000.00 \$ 1 CRS-MSC-40G-B Cisco CRS-1 Series Modular Services Card revision B 40G 0 \$ 270,000.00 270,000.00 1 \$ \$ \$ 42-1GE Cisco CRS-1 Series 42X1GE Interface Module 0 50,000.00 50,000.00 \$ 1 SFP-GE-S 1000BASE-SX SFP (DOM) 0 \$ 550.00 550.00 1 \$ \$ CRS-FP40 Cisco CRS-1 Series Forwarding Processor 40G 1 0 \$ 45,000.00 45,000.00 XC-ADV-IP Cisco CRS-1 Series Advanced IP License 0 10,000.00 1 \$ 10,000.00 CRS-4-DC-INPUT CRS-1 4 Slot System DC Input Shelf 1 0 \$ \$ --CRS-4-DC-PIM Cisco CRS-1 Series 4 Slot DC Power Input Module 0 \$ 1 \$ CRS-4-DC-SUPPLY Cisco CRS-1 Series DC Supply for CRS-4 0 \$ 1 \$ \_ -GLC-LH-SM GE SFP, LC connector LX/LH transceiver 0 \$ 1 \$ CRS-MSC-B Cisco CRS-1 Modular Services Card Rev B 0 \$ 1 \$ XC-LC40G Cisco CRS-1 Series MSC 40G license 1 0 \$ \$ CRS-4-CH Cisco CRS-1 Series 4 Slots Chassis 0 \$ \$ 1 \_ CRS-4-FAN-TR Cisco CRS-1 Series Fan Tray for CRS-4 0 \$ 1 \$ CRS-4-FC Cisco CRS-1 Series Fabric Card for CRS-4 0 \$ \_ \$ 1 CRS-4-FC-BLANK Cisco CRS-1 blank impedence cover for CRS-1/4 fabric card 1 0 \$ \$ CRS-8-RP-BLANK Cisco CRS-1 Series 8 Slot Route Processor Blank 1 0 \$ \_ \$ CRS-INT-IMPEDANCE Cisco CRS-1 Series impedence cover for Interface slot 0 \$ \$ 1 CRS-MSC-IMPEDANCE Cisco CRS-1 Series Impedence cover for MSC Slot 0 \$ 1 \$ XC-PAK-CRS1 CRS1 software license PAK 1 0 \$ \$

CON-SNTP-410GEI	SMARTNET 24X7X4 Cisco CRS-1 4 port 10GE (C-band) DWDM PL	1	0	16,000.00 \$	16,000.00
CON-SNTP-410GEI	SMARTNET 24X7X4 Cisco CRS-1 4 port 10GE (C-band) DWDM PL	1	0	16,000.00 \$	16,000.00
CON-SNTP-421GE	SMARTNET 24X7X4 Cisco CRS-1 Series 42X1GE Interface Modu	1	0	3,200.00 \$	3,200.00
CON-SNTP-CRS4S	SMARTNET 24X7X4 Csc CRS-1 Series 4 Slots Carrier Rtg Sys	1	0	19,080.00 \$	19,080.00
CON-SNTP-CRSFP40	SMARTNET 24X7X4 Cisco CRS-1 Series Forwarding Processor	1	0	2,880.00 \$	2,880.00
CON-SNTP-CRS40GB	SMARTNET 24X7X4 Cisco CRS-1 Series Modular Services Card	1	0	0 \$	-
CON-SNTP-CRS40GB	SMARTNET 24X7X4 Cisco CRS-1 Series Modular Services Card	1	0	0 \$	-
CON-SNTP-CRSMSCB	SMARTNET 24X7X4 Cisco CRS-1 Modular	1	0	5,120.00 \$	5,120.00
CON-SNTP-CRSMSCB	SMARTNET 24X7X4 Cisco CRS-1 Modular	1	0	5,120.00 \$	5,120.00

SMARTNET Total \$ 67,400.00

Product	Description	Quantity Discount	Unit	Price Extended Price
S523AIK9L-12233SXI	Cisco ME 6524 IOS ADVANCED IP SERVICES SSH LAN ONLY this is a modular switch	1	0	10000
PWR-C49M-1000DC	4900M DC power supply 1000 watts stackable	1	0	1000
PWR-C49M-1000AC	4900M AC power supply, 1000 watts	1	0	1500
S49ESK9-12250SG	Cisco CAT4900 IOS ENTERPRISE SERVICES SSH needed for each 4900 switch	1	0	4000

# Quotation ID: DW83010 Quotation Date: March 8, 2010 This quotation is valid for 30 days

Project Code ARRA Customer: Keenwire Address: 1235 State Street Suite 300 Hood River, OR 97031

Phone: 970.274.3070 Attn: Scott Stevens

Part Number	Description	Quantity	MSRP
	Horizon Compact Options		
	Standard Power Systems (18 and 23 Ghz) - per pair		
HC-010-SP-18-B2-00-C-R1	Horizon Compact 10;SP;18 GHz Band 2;Copper 100/1000bT;Rel 1	1	\$9,500
HC-050-SP-18-B2-00-C-R1	Horizon Compact 50;SP;18 GHz Band 2;Copper 100/1000bT;Rel 1	1	\$10,500
HC-100-SP-18-B2-00-C-R1	Horizon Compact 100;SP;18 GHz Band 2;Copper 100/1000bT;Rel 1	1	\$11,500
HC-200-SP-18-B2-00-C-R1	Horizon Compact 200;SP;18 GHz Band 2;Copper 100/1000bT;Rel 1	1	\$12,500
HC-300-SP-18-B2-00-C-R1	Horizon Compact 300;SP;18 GHz Band 2;Copper 100/1000bT;Rel 1	1	\$13,000
HC-350-SP-18-B2-00-C-R1	Horizon Compact 350;SP;18 GHz Band 2;Copper 100/1000bT;Rel 1	1	\$13,250
HC-400-SP-18-B2-00-C-R1	Horizon Compact 400;SP;18 GHz Band 2;Copper 100/1000bT;Rel 1	1	\$13,500
	High Power Systems 11 Ghz (18 and 23 Ghz also available) - per pair		
HC-010-HP-11-B1-00-C-R1	Horizon Compact 10;HP;11 GHz Band 1;Copper 100/1000bT;Rel 1	1	\$10,000
HC-050-HP-11-B1-00-C-R1	Horizon Compact 50;HP;11 GHz Band 1;Copper 100/1000bT;Rel 1	1	\$11,000
HC-100-HP-11-B1-00-C-R1	Horizon Compact 100;HP;11 GHz Band 1;Copper 100/1000bT;Rel 1	1	\$12,000
HC-200-HP-11-B1-00-C-R1	Horizon Compact 200;HP;11 GHz Band 1;Copper 100/1000bT;Rel 1	1	\$13,000
HC-300-HP-11-B1-00-C-R1	Horizon Compact 300;HP;11 GHz Band 1;Copper 100/1000bT;Rel 1	1	\$13,500
	Antenna Pricing (11, 18 and 23 Ghz) - per end		
A ANIT 220 42 0	Antenna:23GHz:1' Antenna:Clip Mount	1	¢500
A-ANT-23G-12-C	Antenna;23GHz;2' Antenna;Clip Mount	1	\$500
A-ANT-23G-24-C	Antenna;23GHz;2.5' Antenna;Clip Mount Antenna;23GHz;2.5' Antenna;Clip Mount	1 1	\$850
A-ANT-23G-30-C A-ANT-23G-36-C	Antenna;23GHz;3' Antenna;Clip Mount	1	\$1,500 \$1,500
A-ANT-23G-36-C A-ANT-23G-48-C	Antenna;23GHz;4' Antenna;Clip Mount	1	\$2,250
A-ANT-23G-72-C	Antenna:23GHz:6' Antenna:Clip Mount	1	\$4,000
AANT-200-72-0		•	\$1,000
	Install Kits 1 Required per link If cables are ordered, order NO Connectors Install Kits		
A-INK-HCN-AC-NA-R1	Horizon Compact, No CAT5E connectors AC Install Kit (N. America)	1	\$1,000
A-INK-HCC-AC-NA-R1	Horizon Compact, CAT5E Connectors AC Install Kit (N. America)	1	\$1,200
	Horizon Quantum Options		
	Quatum Single Radio/Single IDU 1 RF Channel Mode 11 Ghz		
OC HD 11 B1 S B1 100 N00	Horizon Quantum 100, Single Channel, Single Radio; 48V DC, 11 GHz Band 1, No BW Accelerator, No Advanced Features	1	\$13,000
QC-HP-11-B1-S-R1-100-N00 QC-HP-11-B1-S-R1-200-N00	Horizon Quantum 200,Single Channel, Single Radio;48V DC,11 GHz Band 1,No BW Accelerator,No Advanced Features	1	\$15,000
QC-HP-11-B1-S-R1-200-N00 QC-HP-11-B1-S-R1-300-N00	Horizon Quantum 300, Single Channel, Single Radio;48V DC,11 GHz Band 1,No BW Accelerator, No Advanced Features	1	\$16,000
		1	\$10,000
	Quatum Single Radio/Single IDU 2 RF Channel Mode 11 Ghz		
QC-HP-11-B1-D-R1-400-N00	Horizon Quantum 400, Dual Channel, Single Radio;48V DC,11 GHz Band 1, No BW Accelerator, No Advanced Features	1	\$20,000
QC-HP-11-B1-D-R1-600-N00	Horizon Quantum 600, Dual Channel, Single Radio; 48V DC, 11 GHz Band 1, No BW Accelerator, No Advanced Features	1	\$21,000
	Adding in Options (with original radio purchase)		
	Link Upgrade, Quantum Feature, Bandwidth Accelerator	1	\$5,000
	Link Upgrade, Quantum Feature, Automatic Adaptive Modulation	1	\$1,000
	Link Upgrade, Quantum Feature, XPIC	1	\$1,000
	Link Upgrade, Quantum Feature, Advanced Ethernet Link Upgrade, Quantum Feature, Bundle (AAM, XPIC and Advanced Ethernet)	1 1	\$1,000 \$2,000
		1	\$2,000
	Adding in Options (after original radio purchase software upgrades)		
A-UPG-QFT-BWA	Link Upgrade, Quantum Feature, Bandwidth Accelerator	1	\$6,000
A-UPG-QFT-AAM	Link Upgrade, Quantum Feature, Automatic Adaptive Modulation	1	\$1,500
A-UPG-QFT-XPC	Link Upgrade, Quantum Feature, XPIC Link Upgrade, Quantum Feature, Advanced Ethernet	1	\$1,500 \$1,500
A-UPG-QFT-AET A-UPG-QFT-BUN	Link Upgrade, Quantum Feature, Advanced Ethernet Link Upgrade, Quantum Feature, Bundle (AAM, XPIC and Advanced Ethernet)	1 1	\$1,500 \$3,000
		í	φ0,000
	Install Kits – 1 Required per link		
A-INK-HQS-AC-NA-R1	Horizon Quantum, Single Radio AC Install Kit (N. America)		\$1,700



1000 E. William Street, Suite 204 Carson City, NV 89701 USA Phone:408 441 0100 www.rgnets.com

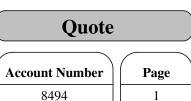
#### **Billing Address:**

3389 Cherry Drive Hood River, OR 97031, OR 97031 USA

Customer Name Keenwire Green Technologies, LLC **Issue Date** 24-03-2010

Valid Till 30-04-2010

Contact Name
Stevens Scott



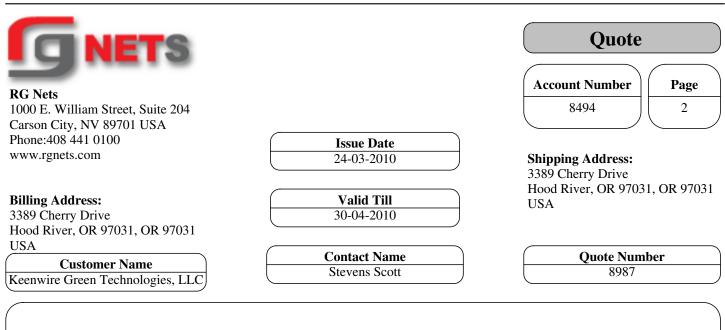
Shipping Address: 3389 Cherry Drive Hood River, OR 97031, OR 97031 USA

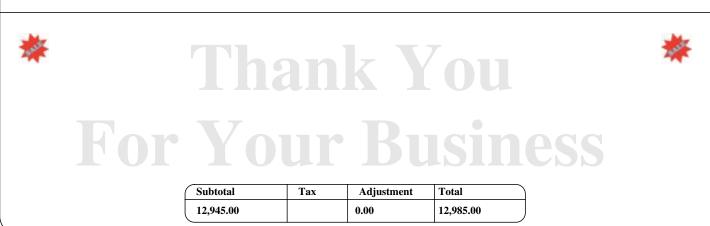
> Quote Number 8987

Product Code	Product Name	Qty	Price	Discount	Total
RXG-A8-500	rXg A8 revenue eXtraction gateway RG Nets 8-port turn-key revenue eXtraction gateway, 1-U rack		9,995.00	0.00	9,995.00
	RG Nets 8-port turn-key revenue eXtraction gateway. 1-U rack mount, 19 inch depth, 29 lbs, single 250W power supply. 8 x 1000 BaseTX ports. Total support for 50 Mbps sustained throughput, 400 Mbps peak throughput and 30k TCP/UDP states. 4 CPU cores supporting up to 1000 simultaneous user sessions, 60 web proxy transactions per second and 50 web portal transactions per second. A8 includes 500 Simultaneous User Licenses (SUL). Upgradable in increments of 50, 100, 250 and 500 SUL increments (remotely.				
RXG-A8-BMS	rXg A8 Basic OSA	1.000	2,950.00	0.00	2,950.00
	A8 Basic Annual Operator Support Agreement. Valid through expiration date from the date of purchase. Support requests must be initiated via web form. Four hour response time on critical requests. Next business day response on non-critical requests. Hardware repairs require return to factory. RG Nets approved RMA required for all hardware repairs. Support includes access to all scheduled updates and upgrade revisions.				
		Net Tota	<u> </u> մի։		12,945.00
		Discoun	t:		0.00
		Shipping	g & Handling	g Charges:	40.00
		Taxes fo	or S&H: (0.0	0 %)	0.00
		Adjustm	ent:		0.00
$\backslash$		Grand T	otal:(in \$)		12,985.00



#### **Terms & Conditions**





For gateways, controllers, software licenses, support and
professional services payment terms are pre-paid in full prior to shipment or activation. For support agreements, service commences upon receipt of payment. If settlement is by electronic transfer, purchaser is responsible for all transactions fees. Purchaser agrees with all terms and conditions as stated in the RG Nets EULA and Operator Support Agreement. All sales are final.

1000 E. William Street, Suite 204 Carson City, NV 89701 USA Phone: 408 441 0100 Fax: 408 852 3457 www.rgnets.com

#### Billing Address:

3389 Cherry Drive Hood River, OR 97031, OR 97031 USA

_	Total Due	
	Subtotal:	12,945.00
	Tax:	
	Adjustment:	0.00
	Total:	12,985.00

#### Instructions

Detach on above line and send a check, money order or cashiers check in the provided envelope



1000 E. William Street, Suite 204 Carson City, NV 89701 USA Phone:408 441 0100 www.rgnets.com

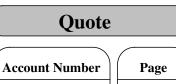
#### **Billing Address:**

3389 Cherry Drive Hood River, OR 97031, OR 97031 USA

Customer Name Keenwire Green Technologies, LLC **Issue Date** 24-03-2010

Valid Till 30-04-2010

Contact Name
Stevens Scott



8494

**Page** 1

Shipping Address: 3389 Cherry Drive Hood River, OR 97031, OR 97031 USA

> Quote Number 8988

Product Code	Product Name	Qty	Price	Discount	Total
RXG-A8-500	rXg A8 revenue eXtraction gateway	1.000	9,995.00	0.00	9,995.00
	RG Nets 8-port turn-key revenue eXtraction gateway. 1-U rack mount, 19 inch depth, 29 lbs, single 250W power supply. 8 x 1000 BaseTX ports. Total support for 50 Mbps sustained throughput, 400 Mbps peak throughput and 30k TCP/UDP states. 4 CPU cores supporting up to 1000 simultaneous user sessions, 60 web proxy transactions per second and 50 web portal transactions per second. A8 includes 500 Simultaneous User Licenses (SUL). Upgradable in increments of 50, 100, 250 and 500 SUL increments (remotely.				
RXG-500 SUL	500 rXg Simultaneous User License	1.000	6,000.00	0.00	6,000.00
	rXg 500 Simultaneous User License. Factory or remote installable rXg SUL enables 250 Simultaneous Users to have active sessions on rXg enabled platform. Platform requires Firmware License. Requires active OSA on target rXg. 250 SUL is locked to specific rXg platform. License is not transferable.				
RXG-A8-EMS	rXg A8 Enhanced OSA	1.000	3,500.00	0.00	3,500.00
	A8 Enhanced Operator Support Agreement includes A8 Basic OSA and provides customers with Advanced Replacement (AR) support and unlimited help desk procedural inquires for Operators requiring periodic assistance in performing system administration functions. Service is for one year.		և:		23,295.00
			Discount:		
	autimistration functions. Service is for one year.	Shipping	g & Handling	g Charges:	40.00
		Taxes fo	or S&H: (0.0	0 %)	0.00
		Adjustm	ent:		0.00
<		Grand T	otal:(in \$)		23,335.00

Description			

#### **Terms & Conditions**



1000 E. William Street, Suite 204 Carson City, NV 89701 USA Phone:408 441 0100 www.rgnets.com

#### **Billing Address:**

3389 Cherry Drive Hood River, OR 97031, OR 97031 USA

Customer Name Keenwire Green Technologies, LLC **Issue Date** 24-03-2010

Valid Till 30-04-2010

Contact Name
Stevens Scott




8494

Page 2

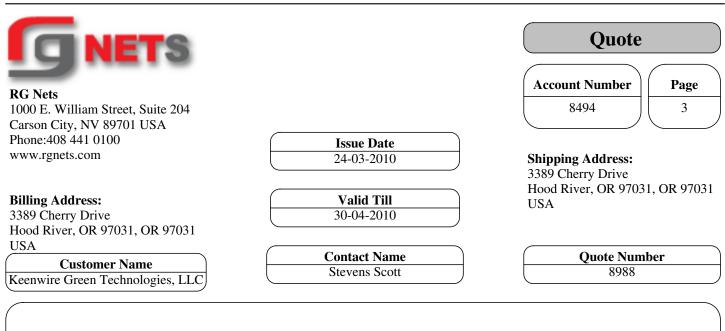
Shipping Address: 3389 Cherry Drive Hood River, OR 97031, OR 97031 USA

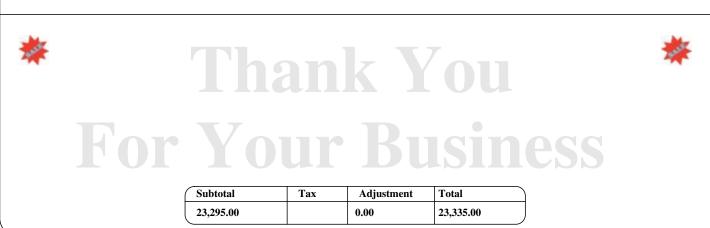
> Quote Number 8988

Product Code	Product Name	Qty	Price	Discount	Total
RXG-A8 ICBT	rXg A8 ICBT		1,600.00	0.00	1,600.00
	RG Nets, Inc assisted A8 ICBT Installation ensures proper LAN / WAN setup. Configuration ensures proper console and captive portal preparation. Basic Training ensures operators are capable of post installation and configuration rXg administration. ICBT may be provided remote via a web-based VNC shared desktop interface or on-site. On-site requires travel expense and Per Diem. Approximately 8 hours.				
RXG-TE-L48	Domestic Air Travel Expense	1.000	1,500.00	0.00	1,500.00
	Travel to and from operator site for on-site ICBT, Training or Virtual Administration engagements, and covers air travel expenses required for RG Nets personnel to get to and return from engagement site.				
RXG-PD-L48	Domestic Per Diem	2.000	350.00	0.00	700.00
	Domestic Per Diem charges apply to: ICBT, Training and Professional Service engagements. Price is per day - per person and is designed to cover daily on-site personnel expenses. Price includes auto rental, lodging, meals, and incidentals. 1 per diem day is charged per engagement for travel to and from the customer location and one per diem day is charged for each				
	day is charged per engagement for travel to and from the customer location and one per diem day is charged for each calendar day on-site.		ıl:	23,295.00	
	chendal day on site.	Discoun	t:		0.00
		Shipping	g & Handling	g Charges:	40.00
		Taxes fo	or S&H: (0.0	0 %)	0.00
		Adjustm	ent:		0.00
		Grand T	otal:(in \$)		23,335.00



#### **Terms & Conditions**





Description	Crerms & Conditions
	For gateways, controllers, software licenses, support and professional services payment terms are pre-paid in full prior to shipment or activation. For support agreements, service commences upon receipt of payment. If settlement is by electronic transfer, purchaser is responsible for all transaction fees. Purchaser agrees with all terms and conditions as stated in the RG Nets EULA and Operator Support Agreement. All sales are final.

1000 E. William Street, Suite 204 Carson City, NV 89701 USA Phone: 408 441 0100 Fax: 408 852 3457 www.rgnets.com

Billing Address:

3389 Cherry Drive Hood River, OR 97031, OR 97031 USA

_	Total Due	
	Subtotal:	23,295.00
	Tax:	
	Adjustment:	0.00
	Total:	23,335.00

#### Instructions

Detach on above line and send a check, money order or cashiers check in the provided envelope



1000 E. William Street, Suite 204 Carson City, NV 89701 USA Phone:408 441 0100 www.rgnets.com

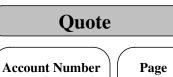
#### **Billing Address:**

3389 Cherry Drive Hood River, OR 97031, OR 97031 USA

Customer Name Keenwire Green Technologies, LLC **Issue Date** 24-03-2010

> Valid Till 30-04-2010

Contact Name
Stevens Scott



8494

**Page** 1

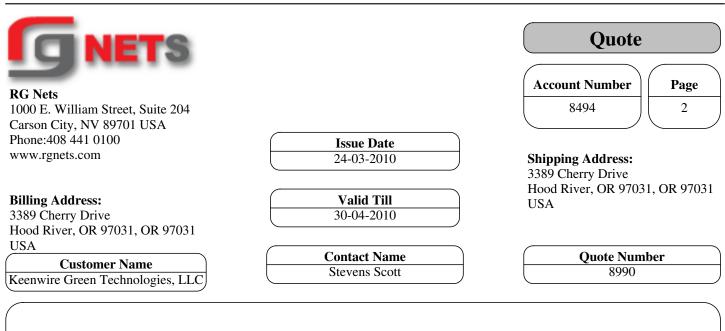
Shipping Address: 3389 Cherry Drive Hood River, OR 97031, OR 97031 USA

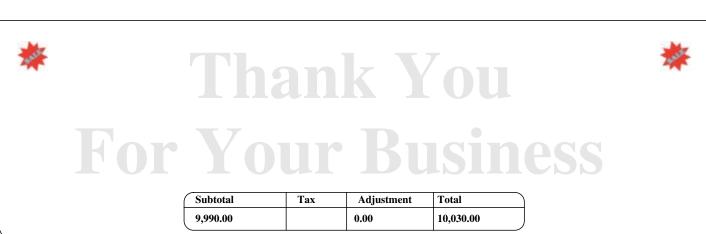
> Quote Number 8990

Product Code	Product Name	Qty	Price	Discount	Total
RXG-CC	rXg Cluster Controller	1.000	7,495.00	0.00	7,495.00
	RG Nets revenue eXtraction gateway Cluster Controller. 1-U rack rack mount form factor. Restricted access to system administrators. Provides central configuration management for 2 or more rXg systems serving the same network. Includes central database management system for advanced instrumentation, monitoring and diagnostics for all network segments from a central controller.				
RXG-CC-BMS	rXg Cluster Controller Basic OSA	1.000	2,495.00	0.00	2,495.00
	Cluster Controller Basic Annual Operator Support Agreement. Valid through expiration date from the date of purchase. Support requests must be initiated via web form. Four hour response time on critical requests. Next business day response on non-critical requests. Hardware repairs require return to factory. RG Nets approved RMA required for all hardware repairs. Support includes access to all scheduled updates and upgrade revisions.				
		Net Tota	ıl:		9,990.00
		Discoun	t:		0.00
		Shipping	g & Handling	g Charges:	40.00
Y		Taxes fo	or S&H: (0.0	0 %)	0.00
		Adjustm	ient:		0.00
		Grand T	otal:(in \$)		10,030.00

Description	Term
	For ga profes to ship comm electro fees. I in the sales a
	sales

#### **Terms & Conditions**





Description	Terms & Conditions
	For gateways, controllers, software licenses, support and professional services payment terms are pre-paid in full prior to shipment or activation. For support agreements, service commences upon receipt of payment. If settlement is by electronic transfer, purchaser is responsible for all transaction fees. Purchaser agrees with all terms and conditions as stated in the RG Nets EULA and Operator Support Agreement. All sales are final.

#### KG Nets

1000 E. William Street, Suite 204 Carson City, NV 89701 USA Phone: 408 441 0100 408 852 3457 Fax: www.rgnets.com

**Billing Address:** 

3389 Cherry Drive Hood River, OR 97031, OR 97031 USA

,990.00
0.00
10,030.00

#### Instructions

Detach on above line and send a check, money order or cashiers check in the provided envelope



1000 E. William Street, Suite 204 Carson City, NV 89701 USA Phone:408 441 0100 www.rgnets.com

#### **Billing Address:**

3389 Cherry Drive Hood River, OR 97031, OR 97031 USA

Customer Name Keenwire Green Technologies, LLC **Issue Date** 24-03-2010

> Valid Till 30-04-2010

Contact Name
Stevens Scott



8494

Page 1

Shipping Address: 3389 Cherry Drive Hood River, OR 97031, OR 97031 USA

> Quote Number 8991

Product Code	Product Name	Qty	Price	Discount	Total
RXG-CC	rXg Cluster Controller	1.000	7,495.00	0.00	7,495.00
	RG Nets revenue eXtraction gateway Cluster Controller. 1-U rack rack mount form factor. Restricted access to system administrators. Provides central configuration management for 2 or more rXg systems serving the same network. Includes central database management system for advanced instrumentation, monitoring and diagnostics for all network segments from a central controller.				
RXG-CC-EMS	rXg Cluster Controller Enhanced OSA	1.000	3,750.00	0.00	3,750.00
	Cluster Controller Enhanced Annual Operator Support includes Basic OSA and provides Operators with Advanced Replacement (AR) support and unlimited help desk procedural inquiries for Operators requiring periodic assistance in performing system administration functions.				
RXG-CC-ICBT	rXg Cluster Controller ICBT	1.000	1,200.00	0.00	1,200.00
	RG Nets assisted Cluster Controller ICBT Installation ensures proper integration of Cluster Controller into Data Center Network. Configuration procedure ensures Controller is properly set to manage the gateways in the network. Basic training				
	ensures operators can properly perform system and data base administration functions. ICBT may be provided remote via a	Net Total:			14,645.00
	web-based VNC shared desktop interface or on-site. On-site requires travel expense and Per Diem. Approximately 6 hours.	Discount:			0.00
	requires au or expense and for Brenn Approximately 6 nouis.	Shipping & Handling Charges:			40.00
Y		Taxes fo	or S&H: (0.0	0 %)	0.00
		Adjustment:			0.00
		Grand T	otal:(in \$)		14,685.00

Description			

#### **Terms & Conditions**




1000 E. William Street, Suite 204 Carson City, NV 89701 USA Phone:408 441 0100 www.rgnets.com

#### **Billing Address:**

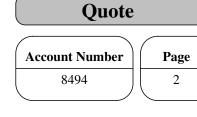
3389 Cherry Drive Hood River, OR 97031, OR 97031 USA

**Customer Name** Keenwire Green Technologies, LLC



Valid Till 30-04-2010

**Contact Name** Stevens Scott



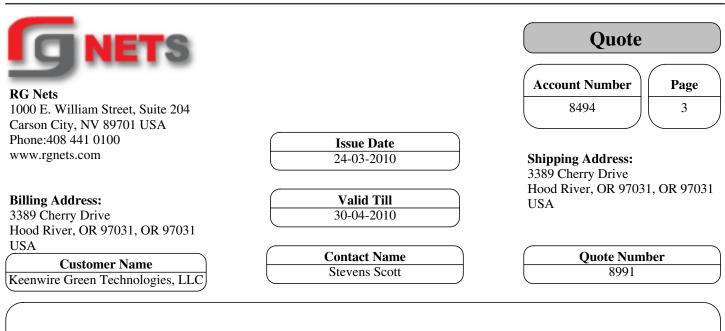
**Shipping Address:** 3389 Cherry Drive Hood River, OR 97031, OR 97031 USA


> Quote Number 8991

Product Code	Product Name	Qty	Price	Discount	Total
RXG-TE-L48	Domestic Air Travel Expense Travel to and from operator site for on-site ICBT, Training or Virtual Administration engagements, and covers air travel expenses required for RG Nets personnel to get to and return from engagement site.	1.000	1,500.00	0.00	1,500.00
RXG-PD-L48	Domestic Per Diem Domestic Per Diem charges apply to: ICBT, Training and Professional Service engagements. Price is per day - per person and is designed to cover daily on-site personnel expenses. Price includes auto rental, lodging, meals, and incidentals. 1 per diem day is charged per engagement for travel to and from the customer location and one per diem day is charged for each calendar day on-site.	2.000	350.00	0.00	700.00
	CCCX	Net Tota Discoun	t:		14,645.00
	7		g & Handling or S&H: (0.0	<u> </u>	40.00
		Adjustm		10 %)	0.00
			otal:(in \$)		14,685.00

Description	Terms &
	For gatev profession to shipm commen- electroni fees. Pur in the RC sales are

#### & Conditions





Description	Terms & Conditions
	For gateways, controllers, software licenses, support and professional services payment terms are pre-paid in full prior to shipment or activation. For support agreements, service commences upon receipt of payment. If settlement is by electronic transfer, purchaser is responsible for all transaction fees. Purchaser agrees with all terms and conditions as stated in the RG Nets EULA and Operator Support Agreement. All sales are final.

1000 E. William Street, Suite 204 Carson City, NV 89701 USA Phone: 408 441 0100 Fax: 408 852 3457 www.rgnets.com

Billing Address:

3389 Cherry Drive Hood River, OR 97031, OR 97031 USA

_	Total Due	
	Subtotal:	14,645.00
	Tax:	
	Adjustment:	0.00
	Total:	14,685.00

#### Instructions

Detach on above line and send a check, money order or cashiers check in the provided envelope

Quotation



Date:	3/25/2010	Purchase Order #:*	
Quote #:*	1-1BSQKS	Currency Type:*	
Quote Name:	311V QUOTE,OR-1	Tax Status:*	
Sales Representative:		Shipping Method:*	
Contract Number / Standard Agreement:*			
Express Shipment Orders Only *			
Contact Name, Telephone Number, E-mail Addre	ess:		
To:*	Bill To:*		Ship To:*
KEENWIRE		KEENWIRE REET SUITE 300 IVER, OR 97031	KEENWIRE 1235 STATE STREET SUITE 300 HOOD RIVER, OR 97031

#### Signature of Authorized Party:\*

Line	Part M	Number*	Description	Qty.*	Part Net Price*	Part Extended Price
	1	LEAC-0311VB	LE-311V,(4) GIG SFP,(24) 10/100M RJ45,EXT. FEATURES,(2) SLOTS FOR PWER-0005 OR - 0006,NEBS LEVEL 3	1	\$4,865.00	\$4,865.00
	2	LEOS-0311VP	LE-OS BASE SOFTWARE PERPETUAL SOFTWARE LICENSE FOR LE-311V	1	\$525.00	\$525.00
	3	PWER-000500	AC PLUGGABLE POWER SUPPLY, REQ: CABL-	1	\$545.00	\$545.00
	4	CABL-PW01NA	AC POWER CORD, IEC C13, NORTH AMERICA	1	\$5.00	\$5.00
	5	80M-311V-SM1	SMARTSUPPORT, LE-311V, 1 YEAR	1	\$275.00	\$275.00
	6	LEOS-PBT01P	LE-OS PBT APPLICATION PERPETUAL SOFTWARE LICENSE FOR LE-311V	1	\$995.00	\$995.00
					Ouote Total:	\$7.210.00

Quote Total.	\$7,210.00
Final Quote Total:	\$7,210.00





#### CIENA COMMUNICATIONS, INC. TERMS AND CONDITIONS OF SALE

These terms and conditions (the "Terms") govern the sale of hardware and license of software (together, "Equipment") and sale of services (collectively with Equipment, "Products"). Unless otherwise governed by a valid Ciena contract, only these Terms shall apply to any sales made in connection with this Quote ("Sales"), and any other terms, including purchase order terms (except for part codes, quantities, prices and addresses), whether pre-printed or otherwise, shall have no effect. These Terms, any purchase orders, any Products and documentation provided by Ciena and any information exchanged between the parties, is confidential and proprietary information subject to the Non-Disclosure Agreement between the parties.

1. Purchase, Shipment and Payment. Any Sales will occur on the basis of purchase orders submitted by Buyer and accepted by Ciena, in accordance with these Terms and Ciena's standard services statements of work (SOWs). In the event Buyer cancels, suspends or materially modifies an accepted purchase order without Ciena's written consent within 14 days of scheduled shipment, Ciena may invoice Buyer for a 15% restocking fee. Buyer is responsible for, and all prices are quoted exclusive of, any sales, use, value-added or other taxes, and any tariffs, duties, fees or other charges, imposed on Sales (except for taxes on Ciena's net income). Equipment prices exclude costs of freight, insurance and other transport charges. Ciena will package Equipment for ground and air shipment only. All shipments shall be FCA origin (INCOTERMS 2000). Title to hardware shall pass and invoicing shall occur upon the date of shipment. All payments shall be in U.S. dollars and shall be paid net 30 days after receipt of invoice. Without limiting Ciena's remedies, Buyer shall pay interest on overdue amounts at 1.5% per month. Buyer agrees to comply with all applicable laws and to obtain all required licenses and permits related to installation and use of Products. Ciena's obligation to deliver Products is subject to Buyer's continued creditivorthiness.

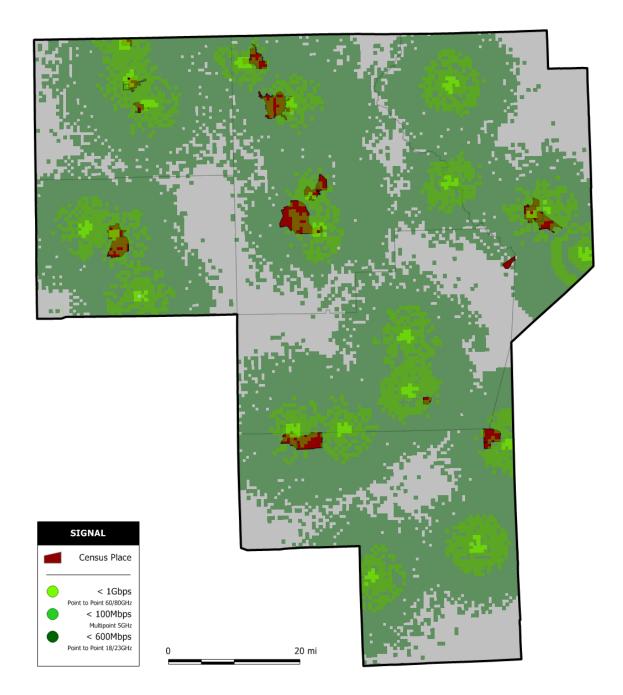
2. Right to Use License. Subject to payment of all applicable fees, Ciena grants to Buyer a non-exclusive license to use, solely in connection with the Products, any software and documentation provided to Buyer under an accepted purchase order Issued in connection with this Quote. Buyer may make one copy of such software and documentation solely for backup and archival purposes. Buyer may not, without Ciena's prior writher consent, (i) sublicense, assign, lease or transfer the license granted hereunder: (ii) grant any rights in the software or documentation not expressly authorized herein: and (iii) modify the software. Buyer acknowledges that this license is subject to Section 365 of the U.S. Bankruptcy Code and requires Ciena's consent to any assignment related to a bankruptcy proceeding. Sole title to the software and documentation, to any derivative works and any copies of the software and documentation, and to any associated patents and cogrights, remains with Ciena or its licensors. Ciena reserves to itself and its licensors all rights in the software and documentation not expressly granted to Buyer. Buyer shall not reverse-engineer, decompile, or disassemble any of the Equipment or otherwise attempt to derive the source code of the software. Buyer shall preserve intact any notice of copyright, trademark, logo, legend or other notice of ownership from any original or copies of Ciena software documentation.

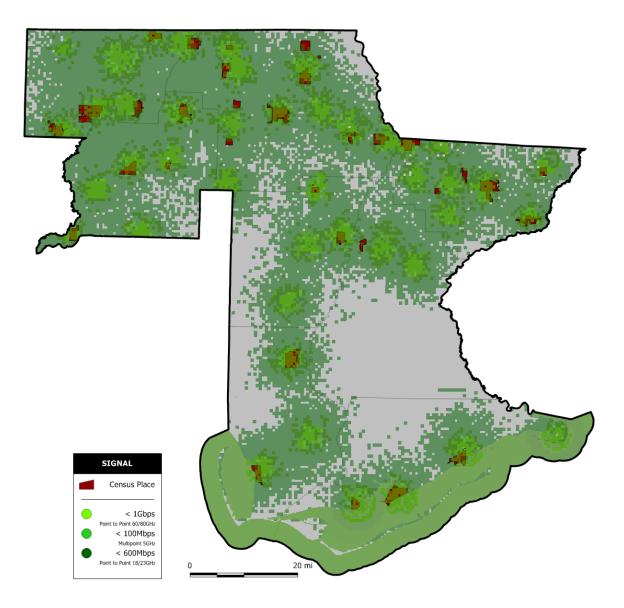
3. Limited Warranty. Ciena warrants that, for one year from the date of shipment (except for TCE products, for which the warranty period will be one year for hardware and 90 days for software), the Equipment will remain free from defects in design, material and workmanship under normal use and service and will conform in all material respects to Ciena's applicable specifications; provided that this warranty does not include fiber jumpers, literconnection cables, altenuators, fuses, air filters, fan filters and blanks. Ciena does not warrant that operation of the Equipment will be error-free or uninterrupted. In accordance with Ciena's standard warranty terms, Ciena shall, at its option, repair or replace any defective or nonconforming item, provided that (a) Buyer gives Ciena prompt written notice of the defect or nonconformity within the warranty period specified above; and (b) Buyer returns the defective item at its expense to Ciena's Customer Service Department in accordance with Ciena's standard parts exchange procedures. This warranty does not insproper installation, ore errors in the Equipment (a) Buyer's mishandling, misuse, negligence, or improper installation, deinstallation, storage, servicing or operation of the Equipment. (c) modifications or repairs not maintenance instructions or procedures; (b) Buyer's mishandling, misuse, negligence, or improper installation, deinstallation, storage, servicing or operation of the Equipment. (c) modifications or repairs not made by Ciena or a Ciena-certified individual; and (d) power failures, surges, fire, flood, accident, actions of third parties or other events outside Ciena's reasonable control. In situations where an installation and maintenance certification procedures. Buyer shall have no right to rejet or return any Equipment for a refund after the date of shipment. Any item repaired or replaced by Ciena's SOLE REMEDY AND CIENA'S SOLE LIABILITY FOR DEFECTIVE OR NONCONFORMING ITEMS , AND IS IN LIEU OF ALL OTHER WARRANTY (1) IS BUYER'S SOLE REMEDY AND CIENA

4. U.S. Government Use. The Equipment and documentation including any technical data (collectively "Materials") are commercial within the meaning of applicable Federal acquisition regulations. These Materials were developed fully at private expense. U.S. Government use of the Materials is restricted by this Agreement, and all other U.S. Government use is prohibited. In accordance with FAR 12.212 and DFAR Supplement 227.7202, software delivered to Buyer is commercial computer software and the use of that software is further restricted by this Agreement.

5. General. These Terms and any Sales shall be governed by the laws of the State of Maryland (without regard to the conflict of laws provisions) and shall be enforceable in the courts of Maryland. The U.N. Convention on Contracts for the International Sale of Goods shall not apply. If any provision of these Terms is held invalid, the remainder of these Terms, and its application to other circumstances, shall not be affected. Buyer may not assign or transfer these Terms or any rights herein, or delegate to a third person any duties or obligations hereunder, without Ciena's prior written consent, and any attempt to do so is void. NEITHER PARTY SHALL BE LIABLE FOR ANY INDIRECT, SPECIAL, INCIDENTAL OR CONSEQUENTIAL DAMAGES RESULTING FROM OR ARISING OUT OF THESE TERMS OR IN CONNECTION WITH ANY SALES, INCLUDING LOST PROFITS. NEITHER PARTY'S LIABILITY SHALL EXCEED THE AMOUNT PAID BY BUYER FOR THE PRODUCTS THAT DIRECTLY CAUSED THE LIABILITY.







#### BTOP Comprehensive Community Infrastructure Community Anchor Institution and Network Points of Interest Detail Template

Please complete the Anchor Institution Details worksheet by providing information or Community Anchor Institutions that will be directly connected by the proposed networ as necessary. All Community Anchor Institutions should be given a type from the spec Community Anchor Institution is considered a minority-serving institution if it is a post-second educational institution with enrollment of minority students exceeding 50 percent of its total The "Project Role" column only requires a word or two, or a short phrase, not a detail explanation. A detailed explanation of the role of project partners and community an institutions should be provided in the essay portions of the application.

Please complete the Points of Interest worksheet by providing information on all poin interconnection (passive, non-environmentally controlled points of interconnection,  $\epsilon$  points, may be excluded), collocation facilities, central offices, head ends, and other confacilities, network access points to last mile service providers, Internet peering points, For each point of interest you may provide either a street address or geocoordinates of must provide detail on what the point of interest is, whether it is already existing or w created by the proposed project. Where more than one facility type applies, select th facility type. For example, if a central office houses a point of interconnection, select as the facility type, or if a cell site is located on a tower, select tower as the facility type Interconnection Available at the Facility field should be Yes if interconnection to the p network is available at that location, otherwise No. The brief description field is optio be used to convey a better understanding of what the facility is. You may use the spa at the bottom of the table to provide additional notes, if desired.

The data provided via this template will be subjected to automated processing. App therefore required to provide this attachment as an Excel file, and not to convert it to submitting a copy of their application on an appropriate electronic medium, such CD-ROM, or flash drive. Additionally, applicants should not modify the format of th n all ork. Add rows cified list. A dary enrollment. ed ichor

Its of 2.g. splice entralized , and towers. or both. You /ould be IN larger central office De. The Proposed Deal, but may ce provided

plicants are to a PDF prior as a DVD, is file.

				1		1					
FACILITY NAME	ORGANIZATION	ADDRESS	CITY	STATE	ZIP	FACILITY TYPE	MINORITY SERVING INSTITUTION TYPE	PROJECT ROLE	LAT	LON	COUNTY
Able Airpark	Airport	1	I	1	1	Other Government Facility	1	Potential Client		-84.9810307	Calhoun
Altha International Airport	Airport					Other Government Facility		Potential Client		-85.0696434	
Blountstown Airport Cattle Creek Ranch Airport	Airport Airport					Other Government Facility Other Government Facility		Potential Client Potential Client		-85.0249171 -85.1985333	
Clarksville Airport	Airport					Other Government Facility		Potential Client		-85.1768649	
County Line Airstrip	Airport					Other Government Facility		Potential Client	30.6085273	-85.0910333	Calhoun
Farm Air Service Airport	Airport					Other Government Facility		Potential Client		-85.1396453	
Ron Wood Airport	Airport					Other Government Facility		Potential Client	30.432139	-85.288533	
Steep Head Farm Airport W T Neal Civic Center	Airport Center					Other Government Facility Other Government Facility		Potential Client Potential Client	30.4201948 30.4576959	-85.3001996 -85.0429732	
Abe Spring Church	Church					Other Community Support Organizatio	on	Potential Client		-85.1504742	
Abe Springs Church	Church					Other Community Support Organization		Potential Client		-85.1499182	Calhoun
Adventist Church	Church					Other Community Support Organization		Potential Client		-85.2663129	
Bethel Church	Church					Other Community Support Organizatio		Potential Client	30.4660289	-85.0718626	
Camps Head Church Carr Church	Church					Other Community Support Organizatio		Potential Client Potential Client	30.5449159	-85.27548	
Christian Home Church	Church Church					Other Community Support Organization Other Community Support Organization		Potential Client	30.4679724 30.478529	-85.1965877 -85.0463067	
Cypress Creek Church	Church					Other Community Support Organizatio		Potential Client		-85.2468616	
Frink Church	Church					Other Community Support Organization		Potential Client		-85.2068629	
Macedonia Church	Church					Other Community Support Organization		Potential Client		-85.0524192	
Magnolia Church	Church					Other Community Support Organizatio		Potential Client	30.4732507	-85.1274196	
New Home Church	Church					Other Community Support Organizatio		Potential Client	30.4382503	-85.2226986	
New Zion Church	Church					Other Community Support Organization		Potential Client	30.5263064	-85.0301962	
Pine Grove Church	Church					Other Community Support Organization		Potential Client	30.3888073	-85.0788063 -85.1843647	
Poplar Head Church Red Oak Church	Church Church					Other Community Support Organization Other Community Support Organization		Potential Client Potential Client	30.4507505 30.4624172	-85.1843647	
Sunny Hill Church	Church					Other Community Support Organization		Potential Client	30.57825	-85.0713098	
Travelers Rest Church	Church					Other Community Support Organization	on	Potential Client	30.4563059	-85.1882538	Calhoun
Williams Memorial Church	Church					Other Community Support Organization	on	Potential Client	30.3024189	-85.129639	
Calhoun-Liberty Hospital	Hospital					Medical or Healthcare Provider		Potential Client	30.45923	-85.0518	
Calhoun Correctional Institution Altha Public School	Institution School					Other Government Facility School (k-12)		Potential Client Potential Client	30.4104739 30.573249	-85.0674175 -85.6263185	
Bethel Christian School	School					School (k-12)		Potential Client	30.573249	-85.0476953	
Blountstown Elementary School	School					School (k-12)		Potential Client	30.4549181	-85.0435286	
Blountstown Junior High School	School					School (k-12)		Potential Client	30.4313073	-85.0379728	
Blountstown Junior High Shcool	School					School (k-12)		Potential Client	30.4301962	-85.0390839	
Blountstown Senior High School	School					School (k-12) Other Institution of Higher Education		Potential Client	30.4474182	-85.0460286 -85.0463064	
Calhoun County Education Center Carr School	School School					Other Institution of Higher Education School (k-12)		Potential Client Potential Client	30.4496404 30.4821388	-85.2001992	
Crossroads School	School					School (k-12)		Potential Client		-85.1499192	
Blountstown Library	Library					Library		Potential Client	Pear St, Blou		Calhoun
Altha Branch	Library					Library		Potential Client	15521 NW C		
Hugh Creek Brank Kinard Branch	Library					Library		Potential Client	SR 69, Blour		Calhoun Calhoun
Sheltons Park Branch	Library Library					Library Library		Potential Client Potential Client	N SR 73, Kin 3 NW SR 73,		Calhoun
Calhoun County Health Dept	Health Provider/Fac	ility				Health Provider/Facility		Potential Client	19611 SR 20		
Blountstown Health & rehab center	Health Provider/Fac					Health Provider/Facility		Potential Client	16690 CHIPOL		
Parthenon Healthcare	Health Provider/Fac					Health Provider/Facility		Potential Client	17884 NE C		
Tallahassee Memorial Family Medicine	Health Provider/Fac	ility				Health Provider/Facility		Potential Client	17808 NE C		
Calhoun Sheriff Blountstown Police	Sheriff Police					Sheriff Police		Potential Client Potential Client	2077 Central 20580 Central		
Altha Police	Police					Police		Potential Client	25886 N Mai		
Calhoun County Fire Dept	Fire					Fire		Potential Client	7128 NW Po		
Calhoun County Fire Dept	Fire					Fire		Potential Client	18212 SR 20		
Calhoun County Fire Dept	Fire					Fire		Potential Client	20761 NE G		
Altha Fire Dept Blountstown Fire Dept	Fire Fire					Fire Fire		Potential Client Potential Client	Broad Street 17262 Angle		Calhoun
Collier	Public Housing					Public Housing		Potential Client	1800 Farm V		
Immokalee Friendship House	Public Housing					Public Housing		Potential Client	602 W Main		
South Florida Community College	College					Community College		Potential Client	2251 NE Tur		
Arcadia Municipal Airport Bright Hour Ranch Airport	Airport					Other Government Facility Other Government Facility		Potential Client		-81.8370272 -81.7495252	
Bright Hour Ranch Airport Carlstrom Field	Airport Airport					Other Government Facility Other Government Facility		Potential Client Potential Client		-81.7495252 -81.8495278	
De Soto Aircraft Field	Airport					Other Government Facility		Potential Client		-81.8023045	
De Soto Memorial Hospital Heliport	Airport					Other Government Facility		Potential Client		-81.8503607	DeSoto
Frierson Grove Airport	Airport					Other Government Facility		Potential Client		-81.8800835	
Hennessy Airport	Airport					Other Government Facility		Potential Client		-81.8478614	
Lake Suzy Estates Airport McDonalds Field	Airport Airport					Other Government Facility Other Government Facility		Potential Client Potential Client		-82.0434212 -81.9153622	DeSoto DeSoto
Montgomery Ranch Airport	Airport					Other Government Facility		Potential Client		-81.9153622	
Prairie Creek Ranch Airport	Airport					Other Government Facility		Potential Client	27.0856095	-81.7342476	
Turner Agri-Civic Center	Center					Other Government Facility		Potential Client	27.2231045	-81.8389716	
Allied Church of God In Christ	Church					Other Community Support Organization		Potential Client	27.218842	-81.860519	
Arcadia Spanish Church of God Brownville Baptist Church	Church Church					Other Community Support Organization Other Community Support Organization		Potential Client Potential Client	27.199847 27.296654	-81.858171 -81.82686	
Calvary Baptist Church	Church					Other Community Support Organization		Potential Client	27.296654	-81.82080	
Central Baptist Church	Church					Other Community Support Organization		Potential Client	27.216008	-81.848956	
Church of Christ	Church					Other Community Support Organization	on	Potential Client	27.2057	-81.8751	
Church of God	Church					Other Community Support Organization		Potential Client	27.2035	-81.8703	
Church of God of Prophecy Church of the Brethren	Church Church					Other Community Support Organization Other Community Support Organization		Potential Client Potential Client	27.231 27.2132	-81.9226 -81.8533	
Church of the Brethren Church of the Nazarene	Church					Other Community Support Organization		Potential Client Potential Client	27.2132 27.2239	-81.8533	
Elizabeth Baptist Church	Church					Other Community Support Organization		Potential Client	27.2239	-81.8645	
First Baptist Church of Arcadia	Church					Other Community Support Organization	on	Potential Client	27.2293	-81.8515	DeSoto
First Baptist Church of Nocatee	Church					Other Community Support Organization		Potential Client	27.1569	-81.885	
Fort Winder Church	Church					Other Community Support Organization		Potential Client	27.1189425	-81.993142	
Hickory Street Church of Christ Mount Efen Church	Church Church					Other Community Support Organization Other Community Support Organization		Potential Client Potential Client	27.2197 27.182273	-81.8686 -81.923418	
Mount Zion African Methodist Episcopal Church	Church					Other Community Support Organization		Potential Client	27.2118	-81.866	
New Hope Christian Church	Church					Other Community Support Organization		Potential Client	27.2307	-81.906	
North Hillsboro Baptist Church	Church					Other Community Support Organization	on	Potential Client	27.2184	-81.8553	DeSoto
Oak Hill Church	Church					Other Community Support Organizati		Potential Client	27.2669918	-81.8836946	
Pine Level Church	Church					Other Community Support Organization		Potential Client	27.2367156	-82.0023083	
Pleasant Hill Methodist Church Saint Edmunds Episcopal Church	Church Church					Other Community Support Organization Other Community Support Organization		Potential Client Potential Client	27.2127 27.2171	-81.8687 -81.8628	
	Cirui Ul					Other Community Support Organization		Potential Client	27.2171 27.2123	-81.8628	
Shiloh Baptist Church	Church							Potential Client	27.2263	-81.8525	
Shiloh Baptist Church Temple Baptist Church	Church Church					Other Community Support Organization	JII				
Temple Baptist Church The Church of Jesus Christ of Latter Day Saints	Church Church					Other Community Support Organization	on	Potential Client	27.224	-81.8541	
Temple Baptist Church The Church of Jesus Christ of Latter Day Saints Upper Room Church of God	Church Church Church					Other Community Support Organization Other Community Support Organization	on	Potential Client Potential Client	27.224 27.1483	-81.8541 -81.8925	DeSoto
Temple Baptist Church The Church of Jesus Christ of Latter Day Saints Upper Room Church of God Desoto County Clerk Criminal Court	Church Church Church Court					Other Community Support Organization Other Community Support Organization Other Government Facility	on	Potential Client Potential Client Potential Client	27.224 27.1483 27.214922	-81.8541 -81.8925 -81.8587321	DeSoto DeSoto
Temple Baptist Church The Church of Jesus Christ of Latter Day Saints Upper Room Church of God Desoto County (Clerk Criminal Court DeSoto County Emergency Management Office	Church Church Church Court Emergency					Other Community Support Organization Other Community Support Organization Other Government Facility Public Safety Entity	on	Potential Client Potential Client Potential Client Potential Client	27.224 27.1483 27.214922 27.2148851	-81.8541 -81.8925 -81.8587321 -81.8586698	DeSoto DeSoto DeSoto
Temple Baptist Church The Church of Jesus Christ of Latter Day Saints Upper Room Church of God Desoto County Clerk Criminal Court	Church Church Church Court					Other Community Support Organization Other Community Support Organization Other Government Facility	on	Potential Client Potential Client Potential Client	27.224 27.1483 27.214922	-81.8541 -81.8925 -81.8587321	DeSoto DeSoto DeSoto DeSoto

DeSoto Correctional Institute State Mental Hospital DeSoto Memorial Hospital G Pierce Wood Memorial Hospital Desoto Correctional Institution Annex Desoto Contectional Institution Desoto County Library Florida Highway Patrol Station Arcadia Police Department Arcadia Post Office Alternative Education Center Amtra Montessori Christian Preschool DeSoto Correctional Institute of Adult Education DeSoto County Adult Education Center DeSoto High School DeSoto Middle School DeSoto Start Center Environmental Learning Center Memorial Elementary School Nocatee Elementary School Oak Hill School West Elementary School DeSoto County Sheriff's Office City of Arcadia William Tyson Wastewater Treatment Facility DeSoto County Health Dent DeSoto County Health Dept DeSoto County Health Dept Desoto Health & Rehab Lincare, INC DeSoto Home Health Care Arcadia Arcadia Police Dept Police Apalachicola Municipal Airport Carrabelle-Thompson Airport Nils Pehrson Field Saint George Island Airport Bethlehem Church Apalachicola High School Carrabelle High School Franklin County Adult School Kids World Franklin County Library Library Eastpoint Branch Library Carabelle Libran Franklin County Health Dept Franklin County Health Dept St James Healthcare & Rehab Housing Auth City of Apalachicola Sheriff Police Franklin Sheriff Apalachicola Police Carabelle Police Police Flat Creek Airport Florida State Hospital Heliport Gadsden Memorial Hospital Heliport Peavy Farms Airport Quincy Municipal Airport Rutten Dusting Strip Antioch Church Bear Creek Church Bethlehem Church Campbell Chapel Campbell Chapel China Hill Church Ebenezer Church Flat Creek Church Friendship Church Galilee Church Greensboro Church Hickory Hill Church Hopewell Church Little River Church Little Sycamore Church Macedonia Church Mavflower Church Mount Calvary Church Mount Glory Church Mount Hosey Church Mount Moriah Church Mount Olive Church Mount Olive Church Mount Pilgrim Church Mount Pleasant Church Mount Sinai Church Mount Zion Church Mount Zion Church Mount Zion Church Neals Temple New Bethel Church New Zion Church New Zion Primitive Baptist Church Peace Church Philadelphia Church Pine Grove Church Piney Grove Church Pleasant Hope Church Providence Church Rich Bay Church **River Hill Church** Saint Elizabeth Church Saint Hebron Church Saint James Church Saint James Church Saint James Church Saint John Missionary Baptist Church Saint Johns Church Saint Johns Church Saint Louis Catholic Church Saint Luke Primitive Baptist Church Saint Lukes Church Saint Marks Church

Hosnital Hospital Hospital Institution Library Patrol Police Post Office School Sheriff Water/Waste Health Provider/Eacility Health Provider/Facility Health Provider/Facility Health Provider/Facility Health Provider/Facility Public Housing Airport Airport Airport Airport Church School School School Schoo Health Provider/Facility Health Provider/Facility Health Provider/Facility Public Housing Airport Airport Airport Airport Airport Airport Church Church

Medical or Healthcare Provider Medical or Healthcare Provider Medical or Healthcare Provider Other Government Facility Library Public Safety Entity Public Safety Entity Other Government Facility Other Institution of Higher Education School (k-12) Other Institution of Higher Education Other Institution of Higher Education School (k-12) School (k-12) School (k-12) Other Institution of Higher Education School (k-12) School (k-12) School (k-12) School (k-12) Public Safety Entity Other Government Facility Health Provider/Facility Health Provider/Facility Health Provider/Facility Health Provider/Facility Health Provider/Facility Public Housing Police Other Government Facility Other Government Facility Other Government Facility Other Government Facility Other Community Support Organization School (k-12) School (k-12) Other Institution of Higher Education School (k-12) Library Library Library Health Provider/Facility Health Provider/Facility Health Provider/Facility Public Housing Sheriff Police Police Other Government Facility Other Community Support Organization Potential Client 27 2072712 -81 6700792 DeSoto Potential Client Potential Client 27.22745 27.13779 -81.85107 -81.79794 DeSoto DeSoto Potential Client 27.2041 -81.6652 DeSoto Potential Client 27.216001 -81 856498 DeSoto 27.225978 -81.8548027 DeSoto Potential Client Potential Client 27.21608 -81.86146 DeSoto Potential Client 27.1967167 -81.8531386 DeSoto Potential Client Potential Client -81.8506384 -81.8698056 27.2228267 DeSoto 27.2078274 DeSoto Potential Client 27.2228267 -81.8506384 DeSoto Potential Client 27 2228267 -81 8506384 DeSoto 27.2219935 27.2206047 -81.8631387 -81.8625832 DeSoto Potential Clien Potential Client DeSoto Potential Client 27.2228267 -81.8506384 DeSoto Potential Client Potential Client 27.2228267 -81.8506384 DeSoto -81.852583 -81.885084 27.2156048 DeSoto Potential Client 27.1517186 DeSoto Potential Client 27.2603254 -81.8873058 DeSoto -81.8664722 -81.85644 -81.874626 27.2106051 27.2172347 Potential Client DeSoto Potential Client DeSoto Potential Client 27.217818 DeSoto Potential Client 34 South Baldwin Ave Ar DeSoto Potential Client 519 West Hickory St, Arc: DeSoto Potential Client 475 Nursing Home Way, DeSoto Potential Client 819 N Mills Ave Ste D. Ar DeSoto Potential Client 301 N Brevard Ave, Arcac DeSoto 11 Booker T Washington DeSoto Potential Client 17 N Polk Ave, Arcadia DeSoto Potential Client Potential Client 29.7293784 -85.0288004 Franklin 29.8460424 -84.7037933 29.8085441 -84.595457 Potential Client Franklin Potential Client Franklin -84.9162968 Potential Client 29.6460483 Franklin Potential Client 29.8257645 -84.9110204 Franklin 29.723823 29.8627086 -84.996855 -84.6557369 Potential Clien Franklin Potential Client Franklin Potential Client 29.7432675 -84.8760185 Franklin Potential Client Potential Client 29.7196565 -84 9924104 Franklin 148 8th St., Apalachic Franklin 29 Island Dr., PO Box Franklin Potential Client Potential Client 311 St. James Ave., C Franklin Potential Client Potential Client 155 Ave E, Apalachiola Franklin 105 NE 5th St, Carabelle Franklin Potential Client 239 Crooked River Rd, C; Franklin Potential Client 141 15th St. Analachicola Franklin Potential Client 270 SR 65, Eastpoint Franklin Potential Client 1 Bay Avenue, Apalachic Franklin 1001 Grev Ave, Carrabell Franklin Potential Client 30.6043595 -84.7904729 30.7063027 -84.8421425 Potential Client Gadsd Potential Client Gadsden 30.5704733 -84.5496331 Potential Client Gadsden Potential Client 30.6704726 -84.4137962 Gadsden Potential Client Potential Client 30.5979727 30.6793617 -84.5571336 -84.3687944 Gadsder Gadsder Potential Client 30.4707517 -84.6263004 Gadsden Potential Client 30 4960287 -84 6524125 Gadsden 30.6176938 30.6796377 -84.6229691 -84.561857 Potential Clien Gadsder Potential Client Gadsden Potential Client 30.67936 -84.5621348 Gadsden Potential Client Potential Client 30.6154735 30.4507525 -84.4507414 -84.5874102 Gadsder Gadsde Potential Client 30.6004706 -84.794084 Gadsden Potential Client 30.5735278 -84.6263019 Gadsden 30.4918645 30.5515826 -84.4829635 -84.8246389 Potential Client Gadsder Potential Client Gadsden Potential Client 30.6049173 -84.5287996 Gadsden Potential Client 30 6104735 -84 4596306 Gadsden 30.5968619 30.5985265 -84.5357441 -84.8479736 Potential Client Gadsder Potential Client Gadsden Potential Client 30.5190839 -84.6493572 Gadsden 30.6735277 30.6940814 30.6776926 Potential Client -84 4524088 Gadsder Potential Client -84.6235257 Gadsder Potential Client -84.635748 Gadsden Potential Client 30.6901926 -84.6138032 Gadsden Potential Client Potential Client 30.4918645 30.5074186 -84.484908 -84.5665772 Gadsder Gadsder Potential Client 30.5918594 -84,7435275 Gadsden Potential Client 30 5251965 -84 5426879 Gadsden 30.6929692 30.5215845 -84.7576962 -84.6071339 Potential Clien Gadsde Potential Client Gadsden Potential Client 30.6021379 -84.6646366 Gadsden Potential Client 30.6913033 -84.6551933 Gadsder Potential Client 30.6574174 -84.3999066 Gadsde Potential Client 30.6115846 -84.4507414 Gadsden Potential Client 30.5707511 -84.547133 Gadsden Potential Client Potential Client 30.5260292 -84 5804667 Gadsder 30.5251959 -84.5818555 Gadsden Potential Client 30.5943598 -84.7093599 Gadsden Potential Client 30 6438049 -84 5771348 Gadsden 30.5360271 30.606863 -84.8029718 -84.3932391 Potential Client Gadsde Potential Client Gadsden Potential Client 30.6682484 -84.6393591 Gadsden Potential Client 30.5488047 -84.721304 Gadsder Potential Client 30.5993632 -84.3921278 Gadsden 30.6521369 Potential Client -84.8624194 Gadsden Potential Client 30.6365829 -84.5760236 Gadsden Potential Client Potential Client 30.6271391 30.5849187 -84.527411 -84.4276847 Gadsder Gadsden Potential Client 30.6088043 -84.8626962 Gadsden Potential Client 30 6207486 -84 8585297 Gadsden 30.5210309 30.5207532 -84.4554628 -84.4543516 Potential Client Gadsder Potential Client Gadsden Potential Client 30.6590845 -84.3535158 Gadsden Potential Client Potential Client -84.6221351 -84.4374062 30.5751945 Gadsden 30.4890872 Gadsden Potential Client 30.4890872 -84.4374062 Gadsden Potential Client 30.5301956 -84.5943559 Gadsden

Critical	Facilities

Saint Marys Church	
Saint Marys Church	Church Church
Saint Marys Church	Church
Saint Pauls Church	Church
Saint Pauls Church Saint Peters Church	Church Church
Saint Stevens Church	Church
Shiloh Church	Church
Sycamore Church	Church
Union Chapel Zion Hope Church	Church Church
Gadsden Community Hospital	Hospital
Gadsden Medical Center	Hospital
Gulf Pines Hospital	Hospital
Carter-Parramore Junior High School Chattahoochee Elementary School	School School
Chattahoochee High School	School
Florida State Hospital	School
Friendship School Gadsden Adult Education Center	School
Gadsden Adult Education Center Gadsden Christian Academy	School School
Greensboro Elementary School	School
Greensboro High School	School
Greensboro School	School
Gretna Elementary School Havana Day Care Center	School School
Havana Elementary School	School
Havana Middle School	School
Havana Northside High School	School
James A Shanks High School Love Street School	School School
Mount Pleasant School	School
Mount Zion School	School
Munroe School	School
Pine Park School Quincy Day School	School School
Quincy Bay School Quincy High School	School
Quincy Middle School	School
Robert F Munroe Day School	School
Saint Johns School Springfield School	School School
Stewart Street Elementary School	School
Tallahassee Community College	College
Gadsden County Library	Library
Quincy Branch Chattahoochee Branch	Library Library
Havanna Branch	Library
Gadsden County Health Dept	Health Provider/Faci
Gadsden County Health Dept	Health Provider/Fac
Gadsden County Health Dept Gadsden County Health Dept	Health Provider/Fac Health Provider/Fac
Gadsden County Health Dept	Health Provider/Fac
Riverchase Care	Health Provider/Fac
Florida State Hospital	Health Provider/Fac
Mark Newberry MD Gadsden Sheriff	Health Provider/Faci Sheriff
Gretna Police Dept	Police
Havanna Police Dept	Police
Quincy Police Dept	Police
Greensboro Police Gadsden Fire Station	Police Fire
Gadsden Fire Station	Fire
Gadsden Fire Station	Fire
Gadsden Fire Station	Fire
Gadsden Fire Station Gadsden Fire Station	Fire
Gadsden Fire Station	Fire
Gadsden Fire Station	Fire
Gadsden Fire Station	Fire
Gadsden Fire Station	Fire
Gadsden Fire Station Gadsden Fire Station	Fire
Hilliards Private Airport	Airport
Last Chance Ranch Airport	Airport
Lykes Brighton Airport	Airport
Lykes Palmdale Airport Moore Haven Airport	Airport Airport
Sundance Farms Airport	Airport
Buckhead Ridge Christian Church	Church
Church of God of Moore Haven	Church
First Baptist Church Indian Church	Church Church
Lakeport Church	Church
Lakeport Church of Christ	Church
New Hope Baptist Church	Church
Ortona Church Saint Josephs Church	Church Church
Glades County Emergency Management	Emergency
Moore Haven Fire Department	Fire
Palmdale Volunteer Fire Department	Fire
Moore Haven Correctional Facility Glades County Public Library	Institution Library
Seminole Department of Law Enforcement	Police
Moore Haven Post Office	Post Office
Booker T Washington School	School
Brighton Indian Day School Moore Haven Adult Education Center	School School
moore navell Adult Education Center	School
	School
Moore Haven Elementary School Moore Haven Junior-Senior High School	
Moore Haven Elementary School Moore Haven Junior-Senior High School Glades County Sheriff's Office	Sheriff
Moore Haven Elementary School Moore Haven Junior-Senior High School Glades County Sheriff's Office Glades County Sheriff's Office	Sheriff Sheriff
Moore Haven Elementary School Moore Haven Junior-Senior High School Glades County Sheriff's Office Glades County Sheriff's Office South Florida Water Management District Pumping Station 127	Sheriff Sheriff Water/Waste
Moore Haven Elementary School Moore Haven Junior-Senior High School Glades County Sheriff's Office Glades County Sheriff's Office	Sheriff Sheriff Water/Waste Water/Waste Water/Waste
Moore Haven Elementary School Moore Haven Junior-Senior High School Giades County Sheriff's Office Glades County Sheriff's Office South Florida Water Management District Pumping Station 127 South Florida Water Management District Pumping Station 129	Sheriff Sheriff Water/Waste Water/Waste

urch urch urch	
urch	
urch urch	
urch urch	
spital spital	
spital hool	
hool hool	
hool hool	
hool hool	
hool	
hool	
hool hool hool	
hool hool	
hool hool	
hool	
hool	
hool hool	
hool hool	
hool hool	
llege	
ovider/Facility ovider/Facility ovider/Facility ovider/Facility ovider/Facility ovider/Facility ovider/Facility	
ovident activy	
port	
port	
port port port port	
port port port	
port port port port port urch	
port port port port urch urch urch urch urch urch urch	
port port port port urch urch urch urch urch urch urch urch	
port port port port urch urch urch urch urch urch urch urch	
port port port port urch urch urch urch urch urch urch urch	
port port port port port urch urch urch urch urch urch urch urch	
port port port port port urch urch urch urch urch urch urch urch	
port port port port port urch urch urch urch urch urch urch turch turch turch turch Urch Urch Urch Urch Urch Urch Urch U	
port port port port port port urch urch urch urch urch urch urch urch	
port port port port port port urch urch urch urch urch urch urch urch	
port port port port port port port port	
port port port port port port port port	
port port port port port port port port	

Other Community Support Organization Other Community Support Organization
Other Community Support Organization Other Community Support Organization
Other Community Support Organization Other Community Support Organization
Other Community Support Organization
Other Community Support Organization Other Community Support Organization
Other Community Support Organization Other Community Support Organization
Medical or Healthcare Provider Medical or Healthcare Provider
Medical or Healthcare Provider
School (k-12) School (k-12)
School (k-12) Medical or Healthcare Provider
School (k-12)
Other Institution of Higher Education School (k-12)
School (k-12) School (k-12)
School (k-12)
School (k-12) School (k-12)
School (k-12) School (k-12)
School (k-12) School (k-12)
School (k-12)
School (k-12) School (k-12)
School (k-12) School (k-12)
School (k-12)
School (k-12) School (k-12)
School (k-12) School (k-12)
School (k-12) School (k-12)
Community College
Library Library
Library Library
Health Provider/Facility Health Provider/Facility
Health Provider/Facility
Health Provider/Facility Health Provider/Facility
Health Provider/Facility Health Provider/Facility
Health Provider/Facility Health Provider/Facility
Health Provider/Facility Health Provider/Facility Sheriff Police
Health Provider/Facility Health Provider/Facility Sheriff Police Police Police
Health Provider/Facility Health Provider/Facility Sheriff Police Police Police Police Fire
Health Provider/Facility Health Provider/Facility Sheriff Police Police Police Police
Health Provider/Facility Health Provider/Facility Sheriff Police Police Police Police Fire Fire Fire Fire
Health Provider/Facility Health Provider/Facility Sheriff Police Police Police Police Fice Fire Fire Fire Fire Fire Fire
Health Provider/Facility Health Provider/Facility Sheriff Police Police Police Police Fire Fire Fire Fire Fire Fire
Health Provider/Facility Health Provider/Facility Sheriff Police Police Police Police Fire Fire Fire Fire Fire Fire Fire Fir
Health Provider/Facility Health Provider/Facility Sheriff Police Police Police Police Fice Fire Fire Fire Fire Fire Fire Fire Fir
Health Provider/Facility Health Provider/Facility Sheriff Police Police Police Police Fice Fire Fire Fire Fire Fire Fire Fire Fir
Health Provider/Facility Health Provider/Facility Sheriff Police Police Police Police Fire Fire Fire Fire Fire Fire Fire Fir
Health Provider/Facility Health Provider/Facility Sheriff Police Police Police Police Fire Fire Fire Fire Fire Fire Fire Fir
Health Provider/Facility Health Provider/Facility Health Provider/Facility Police Police Police Police Police Fire Fire Fire Fire Fire Fire Fire Fir
Health Provider/Facility Health Provider/Facility Sheriff Police Police Police Police Fire Fire Fire Fire Fire Fire Fire Fir
Health Provider/Facility Health Provider/Facility Sheriff Police Police Police Police Fire Fire Fire Fire Fire Fire Fire Fir
Health Provider/Facility Health Provider/Facility Sheriff Police Police Police Police Police Fire Fire Fire Fire Fire Fire Fire Fir
Health Provider/Facility Health Provider/Facility Health Provider/Facility Sheriff Police Police Police Police Police Fire Fire Fire Fire Fire Fire Fire Fir
Health Provider/Facility Health Provider/Facility Sheriff Police Police Police Police Fire Fire Fire Fire Fire Fire Fire Fir
Health Provider/Facility Health Provider/Facility Health Provider/Facility Police Police Police Police Fire Fire Fire Fire Fire Fire Fire Fir
Health Provider/Facility Health Provider/Facility Sheriff Police Police Police Police Fire Fire Fire Fire Fire Fire Fire Fir
Health Provider/Facility Health Provider/Facility Health Provider/Facility Police Police Police Police Fire Fire Fire Fire Fire Fire Fire Fir
Health Provider/Facility Health Provider/Facility Health Provider/Facility Police Police Police Fire Fire Fire Fire Fire Fire Fire Fir
Health Provider/Facility Health Provider/Facility Health Provider/Facility Police Police Police Police Fire Fire Fire Fire Fire Fire Fire Fir
Health Provider/Facility Health Provider/Facility Sheriff Police Police Police Police Fire Fire Fire Fire Fire Fire Fire Fir
Health Provider/Facility Health Provider/Facility Health Provider/Facility Police Police Police Police Fire Fire Fire Fire Fire Fire Fire Fir
Health Provider/Facility Health Provider/Facility Health Provider/Facility Police Police Police Police Fire Fire Fire Fire Fire Fire Fire Fir

Potential Client	30.5160277	-84.6988029	Gadsden
Potential Client	30.6671401	-84.3143476	Gadsden
Potential Client Potential Client	30.6074174 30.5188087	-84.5187994 -84.453796	Gadsden Gadsden
Potential Client	30.5188087	-84.6682482	Gadsden
Potential Client	30.4924199	-84.499353	Gadsden
Potential Client	30.5990825	-84.6610254	Gadsden
Potential Client	30.5413066	-84.5935227	Gadsden
Potential Client	30.5821375	-84.7907502	Gadsden
Potential Client	30.5554717	-84.6890811	Gadsden
Potential Client	30.5951938	-84.6482472	Gadsden
Potential Client	30.58686	-84.56713	Gadsden
Potential Client Potential Client	30.5676 29.79604	-84.5494 -85.29881	Gadsden Gadsden
Potential Client	30.5807505	-85.29881	Gadsden
Potential Client	30.6960251		Gadsden
Potential Client	30.6996361	-84.8338089	Gadsden
Potential Client	30.7060249	-84.841587	Gadsden
Potential Client	30.5649167	-84.6318574	Gadsden
Potential Client	30.5765839	-84.5785228	Gadsden
Potential Client	30.6268624	-84.4129624	Gadsden
Potential Client Potential Client	30.5707486 30.5699153	-84.7418604 -84.7365826	Gadsden Gadsden
Potential Client	30.5740819	-84.7651943	Gadsden
Potential Client	30.6057492	-84.6563032	Gadsden
Potential Client	30.6243625	-84.4129623	Gadsden
Potential Client	30.6143627	-84.4187957	Gadsden
Potential Client	30.6265847	-84.4110178	Gadsden
Potential Client	30.6376955	-84.4118512	Gadsden
Potential Client	30.5918613	-84.5938012	Gadsden
Potential Client Potential Client	30.5846394 30.653248	-84.5713005 -84.6993606	Gadsden Gadsden
Potential Client Potential Client	30.653248	-84.6993606 -84.3999066	Gadsden Gadsden
Potential Client	30.5913056	-84.6013014	Gadsden
Potential Client	30.6143627	-84.4174068	Gadsden
Potential Client	30.5818614	-84.5976901	Gadsden
Potential Client	30.5913058		Gadsden
Potential Client	30.5918614		Gadsden
Potential Client	30.5913056 30.6585266		Gadsden Gadsden
Potential Client Potential Client	30.6585266	-84.606858 -84.6560253	Gadsden Gadsden
Potential Client	30.575195		Gadsden
Potential Client		Drive, Suite	
Potential Client	732 Pat Tho	mas Hwy, Qu	Gadsden
Potential Client	341 East Jef	ferson Street	Gadsden
Potential Client		eet, Chattaho	
Potential Client		Avenue, Hav	
Potential Client Potential Client		Lefalle Dr, Q	
Potential Client		re, Havanna t, Chattahoor	
Potential Client		St, Gretna	
Potential Client		on St, Quincy	
Potential Client	1017 Strong	Rd, Quincy	Gadsden
Potential Client	100 N Main I	Palm Lane Bl	Gadsden
Potential Client	100 N Main I 602 E 5th Av	Palm Lane Bl /e, Havanna	Gadsden Gadsden
Potential Client Potential Client	100 N Main I 602 E 5th Av E Jefferson S	Palm Lane Bl /e, Havanna St, Quincy	Gadsden Gadsden Gadsden
Potential Client Potential Client Potential Client	100 N Main I 602 E 5th Av E Jefferson S 14615 Main	Palm Lane Bl ve, Havanna St, Quincy Street, Gretna	Gadsden Gadsden Gadsden Gadsden
Potential Client Potential Client Potential Client Potential Client	100 N Main I 602 E 5th Av E Jefferson S 14615 Main 121 E 7th Av	Palm Lane Bl re, Havanna St, Quincy Street, Gretn re, Havanna	Gadsden Gadsden Gadsden Gadsden Gadsden
Potential Client Potential Client Potential Client Potential Client Potential Client	100 N Main I 602 E 5th Av E Jefferson S 14615 Main 121 E 7th Av 121 E Jeffers	Palm Lane Bl re, Havanna St, Quincy Street, Gretn re, Havanna son St, Quinc	Gadsden Gadsden Gadsden Gadsden Gadsden
Potential Client Potential Client Potential Client Potential Client	100 N Main I 602 E 5th Av E Jefferson S 14615 Main 121 E 7th Av 121 E Jeffers	Palm Lane Bl re, Havanna St, Quincy Street, Gretn re, Havanna	Gadsden Gadsden Gadsden Gadsden Gadsden
Potential Client Potential Client Potential Client Potential Client Potential Client Potential Client Potential Client	100 N Main I 602 E 5th Av E Jefferson S 14615 Main 121 E 7th Av 121 E Jeffers 161 Gre ly Blvd, Quincy 32 Jefferson	Palm Lane Bl re, Havanna St, Quincy Street, Gretna re, Havanna son St, Quinc enAve, Gree St, Chattaho	Gadsden Gadsden Gadsden Gadsden Gadsden Gadsden Gadsden Gadsden
Potential Client Potential Client Potential Client Potential Client Potential Client Potential Client Potential Client Potential Client	100 N Main I 602 E 5th Av E Jefferson S 14615 Main 121 E 7th Av 121 E Jeffers 161 Gre ly Blvd, Quincy 32 Jefferson 4838 Fairbar	Palm Lane BI re, Havanna St, Quincy Street, Gretn: re, Havanna son St, Quinc enAve, Gree St, Chattaho nks Ferry, qui	Gadsden Gadsden Gadsden Gadsden Gadsden Gadsden Gadsden Gadsden Gadsden
Potential Client Potential Client Potential Client Potential Client Potential Client Potential Client Potential Client Potential Client Potential Client	100 N Main I 602 E 5th Av E Jefferson S 14615 Main 121 E 7th Av 121 E Jeffers 161 Gre ly Blvd, Quincy 32 Jefferson 4838 Fairbar 163 Green A	Palm Lane BI re, Havanna St, Quincy Street, Gretn: re, Havanna son St, Quinc en Ave, Gree St, Chattaho nks Ferry, qui ve, Greensbc	Gadsden Gadsden Gadsden Gadsden Gadsden Gadsden Gadsden Gadsden Gadsden Gadsden Gadsden
Potential Client Potential Client Potential Client Potential Client Potential Client Potential Client Potential Client Potential Client Potential Client Potential Client	100 N Main I 602 E 5th Av E Jefferson 3 14615 Main 121 E 7th Av 121 E Jeffers 161 Gre ly Blvd, Quincy 32 Jefferson 4838 Fairbat 163 Green A 190 Third St	Palm Lane BI re, Havanna St, Quincy Street, Gretn: e, Havanna son St, Quinc enAve, Gree St, Chattaho nks Ferry, qui ve, Greensbo , Gretna	Gadsden Gadsden Gadsden Gadsden Gadsden Gadsden Gadsden Gadsden Gadsden Gadsden Gadsden
Potential Client Potential Client	100 N Main 1 602 E 5th Av E Jefferson 3 14615 Main 121 E 7th Av 121 E Jeffers 9 Bivd, Quincy 32 Jefferson 4838 Fairbar 163 Green A 190 Third St 121 East 7th	Palm Lane BI re, Havanna St, Quincy Street, Gretn: re, Havanna son St, Quinc enAve, Gree St, Chattaho nks Ferry, qui orks Ferry, qui ve, Greensbo , Gretna Ave, Havana	Gadsden Gadsden Gadsden Gadsden Gadsden Gadsden Gadsden Gadsden Gadsden Gadsden Gadsden Gadsden
Potential Client Potential Client Potential Client Potential Client Potential Client Potential Client Potential Client Potential Client Potential Client Potential Client	100 N Main I 602 E Sth Av E Jefferson S 14615 Main 121 E 7th Av 121 E Jeffers 181 Gree V Blvd, Quincy 32 Jefferson 4838 Fairbar 163 Green A 190 Third St 121 East 7th 50 MLK, Mid	Palm Lane BI re, Havanna St, Quincy Street, Gretn: re, Havanna son St, Quinc enAve, Gree St, Chattaho nks Ferry, qui orks Ferry, qui ve, Greensbo , Gretna Ave, Havana	Gadsden Gadsden Gadsden Gadsden Gadsden Gadsden Gadsden Gadsden Gadsden Gadsden Gadsden Gadsden Gadsden
Potential Client Potential Client	100 N Main 1 602 E 5th Av E Jefferson 3 14615 Main 121 E 7th Av 121 E Jeffers 161 Gre 19 Bivd, ouincy 32 Jefferson 4838 Fairbar 163 Green A 190 Third St 121 East 7th 50 MLK, Mid 2875 Mt Plea 20 North Ste	Palm Lane Bl re, Havanna St, Quincy Street, Gretn: re, Havanna son St, Quinc enAve, Greer St, Chattaho nks Ferry, qui ve, Greensbc ve, Greensbc Ave, Havana way asant Rd, qui wart St, Quin	Gadsden Gadsden Gadsden Gadsden Gadsden Gadsden Gadsden Gadsden Gadsden Gadsden Gadsden Gadsden Gadsden Gadsden Gadsden
Potential Client Potential Client	100 N Main 1 602 E 5th Av E Jefferson 3 14615 Main 121 E 7th Av 121 E 7th Av 121 E 7th Av 121 E deffers 161 Gree 18408, Quincy 22 Jefferson 4838 Fairban 163 Green A 190 Third St 121 East 7th 50 MLK, Mid 2875 Mt Piez 20 North Ste 186 Hutchins	Palm Lane Bl re, Havanna St, Quincy Street, Gretn: re, Havanna son St, Quinc en Ave, Gree St, Chattaho nks Ferry, qui ve, Greensbc , Gretna Ave, Havana way usant Rd, qui wart St, Quin son Ferry Rd,	Gadsden Gadsden Gadsden Gadsden Gadsden Gadsden Gadsden Gadsden Gadsden Gadsden Gadsden Gadsden Gadsden Gadsden Gadsden
Potential Client Potential Client	100 N Main 1 602 E 5th Av E Jefferson 5 14615 Main 121 E 7th Av 121 E Jeffers 181 Green A 1838 Fairbaa 1838 Fairbaa 180 Third St 121 East 7th 50 MLK, Mid 2875 Mt Piez 20 North Ste 186 Hutchins 2293 Sycam	Palm Lane Bl re, Havanna st, Quincy Street, Gretn: re, Havanna son St, Quinc en Ave, Gree St, Chattaho nks Ferry, qui scrensbi ve, Greensbi ve, Greensbi ve, Greensbi ve, Greensbi ve, Greensbi son St, Quin son Ferry Rd, ore, Quincy	Gadsden Gadsden Gadsden Gadsden Gadsden Gadsden Gadsden Gadsden Gadsden Gadsden Gadsden Gadsden Gadsden Gadsden Gadsden Gadsden
Potential Client Potential Client	100 N Main D 602 E 5th Av E Jefferson 3 14615 Main 121 E 7th Av 121 E Jeffers 161 Gree 9 Blvd, Quincy 32 Jefferson 4838 Fairbat 163 Green A 190 Third St 121 East 7th 50 MLK, Mid 2875 Mt Pies 20 North Ste 186 Hutchins 2293 Sycam	Palm Lane BI re, Havanna st, Quincy Street, Gretn, St, Quincy Street, Gretn, e, Havanna son St, Quinc, en Ave, Grese St, Chattaho niks Ferry, qui ve, Greensb C, Gretna Ave, Havana Ave, Havana Ave, Havana Saant Rd, qui wasant St, Quincy pe Rd, Quincy Pe Rd, Quincy	Gadsden Gadsden Gadsden Gadsden Gadsden Gadsden Gadsden Gadsden Gadsden Gadsden Gadsden Gadsden Gadsden Gadsden Gadsden Gadsden Gadsden Gadsden
Potential Client Potential Client	100 N Main 1 602 E Sth Av E Jefferson 2 14615 Main 121 E Jeffers 121 E Jth A 121 E Jeffers 161 Gre 19 Med Quirey 120 Third St 121 East 7th 50 MLK, Mid 2875 Mt Piet 20 North Ste 186 Hutchins 223 Sycam 25 Call Bridg 26.832836	Palm Lane Bl re, Havanna st, Quincy Street, Grefn. re, Havanna son St, Quinc en Ave, Gree St, Chattaho hks Ferry, qui ve, Greensb , Gretna Ave, Havanra way asant Rd, qui wart St, Quincy on Ferry Rd, ore, Quincy le Rd, Quincy -81.0797898	Gadsden Gadsden Gadsden Gadsden Gadsden Gadsden Gadsden Gadsden Gadsden Gadsden Gadsden Gadsden Gadsden Gadsden Gadsden Gadsden
Potential Client Potential Client	100 N Main D 602 E 5th Av E Jefferson 3 14615 Main 121 E 7th Av 121 E Jeffers 161 Gree 9 Blvd, Quincy 32 Jefferson 4838 Fairbat 163 Green A 190 Third St 121 East 7th 50 MLK, Mid 2875 Mt Pies 20 North Ste 186 Hutchins 2293 Sycam	Palm Lane Bl re, Havanna st, Quincy Street, Grefn. re, Havanna son St, Quinc en Ave, Gree St, Chattaho hks Ferry, qui ve, Greensb , Gretna Ave, Havanra way asant Rd, qui wart St, Quincy on Ferry Rd, ore, Quincy le Rd, Quincy -81.0797898	Gadsden Gadsden Gadsden Gadsden Gadsden Gadsden Gadsden Gadsden Gadsden Gadsden Gadsden Gadsden Gadsden Gadsden Gadsden Gadsden Gadsden Gadsden
Potential Client Potential Client	100 N Main I 602 E 6th A, E Jelferson 3 14615 Main 121 E 7th A, 121 E 7th A, 121 E Juffers 121 E 7th A, 121 E 3th A, 121 E 3th A, 133 Faitha 4838 Faitha 4838 Faitha 4838 Faitha 4838 Faitha 121 East TM 121 E TT	Palm Lane Bl re, Havanna St, Quincy Street, Gretn. re, Havanna St, Quincy Street, Gretn. re, Havanna son St, Quinc en Ave, Green St, Chattaho nks Ferry, qui ve, Greensbc, Gretna Ave, Havanz way assant Rd, qui wart St, Quins son Ferry Rd, ore, Quincy ref. Adustro St, St, St, St, St, -81, 459086	Gadsden Gadsden
Potential Client Potential Client	100 N Main 1 602 E 5th Ax E Jefferson 3 14615 Main 121 E 7th Ax 121 E 7th Ax 123 E 7th Ax 124 E 7th Ax 125 E 7th Ax 125 E 7th Ax 126 E 6 7th Ax 126 E 6 7th Ax 127 E 6 7th Ax 127 E 6 7th Ax 128 F 120 F 120 F 120 Third St 121 E 6 7th Ax 126 F 120 F 120 Third St 121 E 6 7th Ax 126 F 120 F 120 Third St 120	Palm Lane Bi Palm Lane Bi e, Havanna st, Quincy Street, Gretn. e, Havanna son St, Quinc enAve, Gree St, Chattaho ks Ferry, qui ve, Greensbt Gretna Ave, Havanz way ssant Rt, Quin son Ferry Rd, ore, Quincy e Rd, Quincy e Rd, Quincy = Rd, Quincy = Rd, Quincy = 81.459086 = 81.980734 -81.131406	Gadsden Gadsden
Potential Client Potential Client	100 N Main 1 602 E 6th A. E Jelferson 3 14615 Main 121 E 7th A. 121 E 7th A. 121 E 7th A. 121 E 7th A. 121 E Jelfers 161 Gree 19 Bkd, Quincy 32 Jefferson 4838 Faitha 163 Green A 190 Third S. 121 East 7th 50 MLK, Mid 2875 MI Piez 20 North Site 186 Hutching 2293 Sycam 25 Call Bridg 56.832836 27.032999 27.1822146 26.9481135 26.841127	Palm Lane Bl ex, Havanna st, Quincy Street, Grein. ex, Havanna son St, Quinc en Ave, Gree St, Chattaho ks Ferry, qui ve, Greensbt Greensbt Gretna Ave, Havanz way ssant Rd, qui wart St, Quincy ie Rd, Statswool e 81.154500 e 81.154500 e 81.154581 e 81.884739	Gadsden Gadsde
Potential Client Potential Client	100 N Main I 602 E 5th AX E Jefferson 1 14615 Main 121 E 7th AX 121 E 34 163 Green A 190 Third SX 23 Jefferson 4838 Fairbar 163 Green A 190 Third SX 121 E ast 7th 50 MLK, Mid 2875 M Pile 2233 Sycam 225 Call Bridg 26 Sall SX 20 North Ste 25 Call Bridg 26 Sall SX 20 Sall SX 2	Palm Lane Bl ex, Havanna st, Quincy Street, Gretn. ex, Havanna son St, Quinc enAve, Gree St, Chattaho hks Ferry, qui ve, Greensbc Gretna Ave, Havana way asant Rd, qui way asant Rd, qui way asant Rd, qui wart St, Quincy e Rd,	Gadsden Gadsde
Potential Client Potential Client	100 N Main 1 602 E 5th A X E Jelferson 3 14615 Main 121 E 7th A X 121 E 7th A X 131 E 7th A X 132 E X 133 Faithan 1 63 Green A 190 Third S1 121 E ast 7th 190 Third S1 200 North Ste 136 Hutchin 223 Sycam 25 Call Bridg 26.83283/6 27.021999 27.182146 26.841135 26.841135 26.841135 26.841135 26.841135	Palm Lane Bl e, Havanna st, Quincy Street, Gretn. e, Havanna son St, Quinc en Ave, Gree St, Chattaho ks Ferry, qui ve, Greensbc Gretna Ave, Havanz way ssant Rd, qui wart St, Quincy pe Rd, Quincy, eRd, Quincy,	Gadsden Gadsden Gadsden Gadsden Gadsden Gadsden Gadsden Gadsden Gadsden Gadsden Gadsden Gadsden Gadsden Gadsden Gadsden Gadsden Gadsden Gadsdes Giades Giades Giades Giades Giades Giades
Potential Client Potential Client	100 N Main I 602 E 6th A. E Jelferson 3 14615 Main 121 E 7th A. 121 E 7th A. 121 E 7th A. 121 E Jelfers 161 Gre hy Bwd, Cairoy 23 Jelferson 4838 Faitha 4838 Faitha 4838 Faitha 4838 Faitha 4838 Faitha 4838 Faitha 121 East TM 2875 M Pile 2875 M Pil	Palm Lane Bl e, Havanna St, Quincy Street, Grein. e, Havanna son St, Quinc, en Ave, Gree St, Chattaho ks Ferry, qui ve, Greensbc Gretna Ave, Havana Ave, Havana sant Rd, qui wart St, Quinc, sant Farty Rd, on Ferry Rd, on Ferry Rd, on Ferry Rd, son Ferry Rd,	Gadsden Glades Glades Glades Glades Glades
Potential Client Potential Client	100 N Main 1 602 E 5th Ax E Jefferson 3 14615 Main 121 E 7th Ax 121 E 7th Ax 123 L Ferritor 4838 Fairban 163 Green A 190 Third St 121 E East 7th 201 Third St 201 E 7th Ax 201 St 201 St	Palm Lane Bl Palm Lane Bl w, Havanna st, Quincy Street, Gretn. w, Havanna son St, Quinc en Ave, Gree St, Chattaho ks Ferry, qui ve, Greensbt Gretna Ave, Havana way asant Rd, qui way asant Rd, qui way st, Quincy ye Rd, Quincy st, Quincy ye Rd, Quincy st, St, St, St, St, St, St, St, St, St, S	Gadsden Giades Giades Giades Giades Giades Giades Giades Giades
Potential Client Potential Client	100 N Main I 602 E 6th A. E Jelferson 3 14615 Main 121 E 7th A. 121 E 7th A. 121 E 7th A. 121 E Jelfers 161 Gre hy Bwd, Cairoy 23 Jelferson 4838 Faitha 4838 Faitha 4838 Faitha 4838 Faitha 4838 Faitha 4838 Faitha 121 East TM 2875 M Pile 2875 M Pil	Palm Lane Bl e, Havanna St, Quincy Street, Grein. e, Havanna son St, Quinc, en Ave, Gree St, Chattaho ks Ferry, qui ve, Greensbc Gretna Ave, Havana Ave, Havana sant Rd, qui wart St, Quinc, sant Farty Rd, on Ferry Rd, on Ferry Rd, on Ferry Rd, son Ferry Rd,	Gadsden Glades Glades Glades Glades Glades
Potential Client Potential Client	100 N Main 1 602 E 5th AX E Jelferson 3 14615 Main 121 E 7th AX 121 E 7th AX 123 E 7th AX 123 E 7th AX 124 E 7th AX 125 Th AX 124 E 7th AX 125 Th AX 124 E 7th AX 125 Th AX 126 E 7th AX 12	Palm Lane Bl Palm Lane Bl w, Havanna st, Quincy Street, Grein. w, Havanna son St, Quinc en Ave, Gree St, Chattaho ks Ferry, qui ve, Greensbt Greensbt Greensbt Greensbt ve, Greensbt Greensbt Ave, Havanz way ssant Rd, qui wart St, Quincy ie Rd, Stars ie Rd, Stars ie Rd, Stars ie Rd, Rd, Stars ie Rd, Rd, Stars ie Rd, Rd, Stars ie Rd, Rd, Rd, Stars ie Rd, Rd, Rd, Rd, Stars ie Rd,	Gadsden Gadse Gadse
Potential Client Potential Client	100 N Main 1 602 E 5th AX E Jefferson 1 14615 Main 121 E 7th A1 121 E	Palm Lane Bl Palm Lane Bl w, Havanna st, Quincy Street, Gretn. w, Havanna son St, Quinc enAve, Gree St, Chattaho hks Ferry, qui ve, Greensbc Gretna Ave, Havann way asant Rd, qui way asant St, Quinc pe Rd, Quincy sel, 4300 -81.450086 -81.154581 -81.484799 -80.87331 -81.032289 -81.032289 -81.1333 -81.0811 -81.3131286	Gadsden Glades Glades
Potential Client Potential Client	100 N Main 1 602 E 5th AX E Jelferson 3 14015 Main 121 E 7th AX 121 E 7th AX 123 Jefferson 4 4838 Fairbar 163 Green A 190 Third SX 121 East 7th 50 MLK, Mid 2875 Mt Piez 20 North Ste 136 Hutchini 283 Sycam 25 Cail Bridg 26 Sat2396 27.021999 27.1822146 26.841135 26.841135 26.841137 26.843142 27.1225504 26.9770005 26.9777 26.8268 26.9789372 26.843245	Palm Lane Bl Palm Lane Bl w, Havanna st, Quincy Street, Gretn. w, Havanna son St, Quinc en Ave, Gree St, Chattaho ks Ferry, qui ve, Greensbt Gretna Ave, Havana way saant Rd, qui wart St, Quincy ge Rd, Quincy ge Rd, Quincy san Ferry Rd, -81.082734 -81.184056 -81.082734 -81.082734 -81.0845733 -81.08457 -81.08257 -81	Gadsden Giades Giades
Potential Client Potential Client	100 N Main 1 602 E 5th AX E Jefferson 1 14615 Main 121 E 7th A1 121 E 7th A1 131 C 7th A1 131 C 7th A1 132 C	Palm Lane Bl Palm Lane Bl ex, Havanna st, Quincy Street, Gretn. e, Havanna son St, Quinc enAve, Gree St, Chattaho hks Ferry, qui ve, Greensbc Gretna Ave, Havanx way asant Rd, qui wart St, Quincy e Rd, Quincy e Rd, Quincy e Rd, Quincy e Rd, Quincy 81.4590086 -81.16867334 -81.484799 -81.0919 -81.0919 -81.0912 -81.0911 -81.0912 -81.0911 -81.0911 -81.0912 -81.0911 -81.0912	Gadsden Gadse Gadse Gades
Potential Client Potential Client	100 N Main 1 602 E 5th AX E Jefferson 3 14615 Main 121 E 7th AX 121 E 7th AX 123 Lefferson 4838 Fairban 163 Green A 190 Third SX 121 E East 7th 201 Third SX 121 E East 7th 201 Third SX 201 Strength AX 201 Streng	Palm Lane Bl Palm Lane Bl w, Havanna st, Quincy Street, Gretn. w, Havanna son St, Quinc en Ave, Gree St, Chattaho ks Ferry, qui ve, Greensbt Gretna Ave, Havana way asant Rd, qui way asant Rd, qui way stant Rd, qui stant Rd, qui	Gadsden Gadse Glades
Potential Client Potential Client	100 N Main 1 602 E 5th AX E Jefferson 1 14615 Main 121 E 7th AX 121 E	Palm Lane Bl Palm Lane Bl ex, Havanna st, Quincy Street, Gretn. e, Havanna son St, Quinc enAve, Gree St, Chattaho hks Ferry, qui ve, Greensbc Gretna Ave, Havana way asant Rd, qui way asant Rd, qui way asant Rd, qui way stat, St, Quincy e Rd, Quincy e Rd, Quincy e Rd, Quincy 81.159046 -81.158046 -81.158046 -81.15846 -81.15846 -81.15845 -81.052289 -81.0511 -81.0512 -81.0511 -81.0512 -81.05	Gadsden Gadse Gadse Gades
Potential Client Potential Client	100 N Main 1 602 E 5th A X E Jelferson 3 14615 Main 121 E 7th A X 121 E 7th A X 123 E 7th X 121 E Cast 7th 120 Third S X 20 MLX, Mid 2875 MT Het 20 North Ste 186 Hutchin 223 Sycam 25 Call Bridg 26 A X 26 A X 2	Palm Lane Bl Palm Lane Bl w, Havanna st, Quincy Street, Gretn. w, Havanna son St, Quinc en Ave, Gree St, Chattaho ks Ferry, qui ve, Greensbc Gretna Ave, Havanz way ssant Rd, qui wart St, Quincy pe Rd, Quincy sant Rd, qui wart St, Quin son Ferry Rd. s11.0997898 -81.0997898 -81.0945 -81.0945 -81.0945 -81.092702 -81.0897743 -81.0897740 -81.0897740 -81.0897702 -81.0897740 -81.0897702 -81.0897740 -81.0897702 -81.08977702 -81.08977702 -81.08977702 -81.08977702 -81.08977702 -81.08977702 -81.08977702 -81.089777702 -81.089777777 -81.089777777777777777777777777777777777777	Gadsden Glades Glades
Potential Client Potential Client	100 N Main 1 602 E 5th AX E Jefferson 1 14615 Main 1 211 E 7th AX 121 E 7th AX 123 Jefferson 190 Third SX 20 Jefferson 20 North Ste 20 North Ste 20 North Ste 20 North Ste 20 North Ste 20 North Ste 20 North Ste 26 Sat1127 26 Sat1127 26 Sat1127 26 Sat1127 26 Sat213 26 Sat1127 26 Sat213 26 Sat213 26 Sat213 26 Sat213 26 Sat225 26 Sat213 26 Sat225 26 Sat213 26 Sat225 26 Sat213 26 Sat225 26 Sat213 26 Sat225 26 Sat213 26 Sat225 26 Sat225	Palm Lane Bl Palm Lane Bl ex, Havanna st, Quincy Street, Gretn. ex, Havanna son St, Quinc enAve, Gree St, Chattaho ks Ferry, qui ve, Greensbc Gretna Ave, Havans way asant Rd, qui way asant Rd, qui way asant Rd, qui way stat, St, Quincy e Rd, Quincy e Rd, Quincy e Rd, Quincy e Rd, Quincy 81.450086 -81.450086 -81.450086 -81.450466 -81.1514581 -81.484799 -80.87331 -81.0811 -81.3131286 -81.11333 -81.0811 -81.3131286 -81.1139574 -81.0997473 -81.090133 -81.090133	Gadsden Gadse Gadse
Potential Client Potential Client	100 N Main 1 602 E 5th A X E Jelferson 3 14615 Main 121 E 7th A X 121 E 7th A X 121 E 7th A X 121 E 7th A X 121 E X 1461 Green A 1438 Faithau 1438 Faithau 1438 Faithau 1438 Faithau 1438 Faithau 1438 Faithau 1438 Faithau 1430 F	Palm Lane Bl Palm Lane Bl w, Havanna st, Quincy Street, Grein, w, Havanna son St, Quinc en Ave, Gree St, Chattaho ks Ferry, qui ve, Greensbc Greensbc Gretna Ave, Havanz way sant Rd, qui wart St, Quincy ge Rd, Quincy ge Rd, Quincy sant Rd, qui wart St, Quin son Ferry Rd, sant Rd, qui wart St, Quincy ge Rd, Quincy sant Rd, qui wart St, Quin son Ferry Rd, sant Rd, qui wart St, Quincy sant Rd, qui sant Rd, q	Gadsden Giades Giades
Potential Client Potential Client	100 N Main 1 602 E 5th A X E Jelferson 3 14615 Main 121 E 7th A X 121 E X 1461 Green A 1438 Faithan 143 1438 Faithan 143 1438 Faithan 143 1438 Faithan 143 1438 Faithan 143 1430 Third S X 141 E ast 7th 50 MLK, Mid 226 X X 141 E ast 7th 50 MLK, Mid 226 X X 20 X X	Palm Lane Bl Palm Lane Bl w, Havanna st, Quincy Street, Grein, w, Havanna son St, Quinc en Ave, Gree St, Chattaho ks Ferry, qui ve, Greensb C, Gretna Ave, Havana way ssant Rd, qui wart St, Quincy ge Rd, Quincy eRd, Quincy ge Rd, Quincy eRd, Quinc	Gadsden Glades Glades
Potential Client Potential Client	100 N Main 1 602 E 5th AX E Jefferson 1 14615 Main 121 E 7th AX 121 E 7th AX 123 E 7th AX 123 E 7th AX 124 E 7th AX 125 E 7th AX 125 E 7th AX 126 E 7th AX 127 E 7th AX 128 F 4th Chin 200 North Ste 136 HutChin 2293 Sycam 25 Call Brid 26 841127 26 841135 26 841137 26 841142 26 84127 27,14293 26 8347 26 7th 25504 26 9377 26 8328 26 8342285 26 8342285 26 833242 26 8334228 26 8334228 26 8334228 26 8334228 26 833428 26 833428 26 833428 26 833428 26 833428 26 833428 27 081378 26 833428 26 833428 27 081378 26 833472 27 081378 26 833471 26 8346725 27 1183934	Palm Lane Bl Palm Lane Bl w, Havanna st, Quincy Street, Gretn. w, Havanna son St, Quinc enAve, Gree St, Chattaho ks Ferry, qui ve, Greensbc Gretna Ave, Havana way asant Rd, qui war St, Quincy pe Rd, Quincy pe Rd, Quincy sed, Quincy pe Rd, Quincy sed, Quincy sed, Quincy sed, St, State sed, State	Gadsden Gadse Glades
Potential Client Potential Client	100 N Main 1 602 E 5th A 2 622 E 5th A 2 121 E 7th A 2 131 E 7th A 2 132 E 7th A 2 132 E 7th A 2 133 Faitha 163 Green A 190 Third S1 121 E ast 7th 120 Third S1 20 Nurth Ste 120 Tast 7th 20 Nurth Ste 120 Tast 7th 20 Nurth Ste 120 Tast 7th 20 Nurth Ste 120 Tast 7th 20 Nurth Ste 20 Nurth S	Palm Lane Bl Aue, Havanna st, Quincy Street, Gretn, en Ave, Gree St, Chattaho ks Ferry, qu ve, Greensbc Greensbc Gretna Ave, Havana way saant Rd, qui wart St, Quincy ge Rd, Quincy ge Rd, Quincy ge Rd, Quincy ge Rd, Quincy st, Quincy ge Rd, Quincy st, Quinc	Gadsden Gadse Giades
Potential Client Potential Client	100 N Main 1 602 E 5th AX E Jefferson 1 14615 Main 121 E 7th AX 121 E 7th AX 123 E 7th AX 123 E 7th AX 124 E 7th AX 125 E 7th AX 125 E 7th AX 126 E 7th AX 127 E 7th AX 128 F 4th Chin 200 North Ste 136 HutChin 2293 Sycam 25 Call Brid 26 841127 26 841135 26 841137 26 841142 26 84127 27,14293 26 8347 26 7th 25504 26 9377 26 8328 26 8342285 26 8342285 26 833242 26 8334228 26 8334228 26 8334228 26 8334228 26 833428 26 833428 26 833428 26 833428 26 833428 26 833428 27 081378 26 833428 26 833428 27 081378 26 833472 27 081378 26 833471 26 8346725 27 1183934	Palm Lane Bl Palm Lane Bl w, Havanna st, Quincy Street, Gretn. w, Havanna son St, Quinc enAve, Gree St, Chattaho ks Ferry, qui ve, Greensbc Gretna Ave, Havana way asant Rd, qui war St, Quincy pe Rd, Quincy pe Rd, Quincy sed, Quincy pe Rd, Quincy sed, Quincy sed, Quincy sed, St, State sed, State	Gadsden Gadse Giades
Potential Client Potential Client	100 N Main 1 602 E 5th AX E Jefferson 1 14615 Main 1 211 E 7th AX 121 E 345 1483 Fairbar 163 Green A 190 Third SX 121 E ast 7th 200 Third SX 128 E ast 7th 201 Third SX 201 Strong S	Palm Lane Bi Palm Lane Bi ex, Havanna st, Quincy Street, Gretn. ex, Havanna son St, Quinc enAve, Gree St, Chattaho hks Ferry, qui ve, Greensbc Gretna Ave, Havana way asant Rd, qui wart St, Quinc ye Rd, Quincy e Rd,	Gadsden Gadse Gadsden Gadse
Potential Client Potential Client	100 N Main 1 602 E 5th A X E Jefferson 3 14615 Main 121 E 7th A X 121 E 7th A X 123 Lefferson 4 4838 Fairbar 163 Green A 190 Third SX 121 E ast 7th 50 MLK, Mid 2875 M Plei 20 North Sie 136 Hutchinz 203 Sycam 26 Sat 26 Sat 27 Sat 28 S	Palm Lane Bi Palm Lane Bi ex, Havanna st, Quincy Street, Gretn, ex, Havanna son St, Quinc, enAve, Gree St, Chattaho ks Ferry, qui ve, Greensbc Gretna Ave, Havana way asant Rd, qui way asant Rd, qui asant Rd	Gadsden Gadse Gadse
Potential Client Potential Client	100 N Main 1 602 E 5th AX E Jefferson 1 14615 Main 1 211 E 7th AX 121	Palm Lane Bi Palm Lane Bi ex, Havanna st, Quincy Street, Gretn. ex, Havanna son St, Quinc enAve, Gree St, Chattaho hks Ferry, qui ve, Greensbc Gretna Ave, Havana way asant Rd, qui way asant Rd, qui way asant Rd, qui way stat, St, Quincy e Rd, Quincy e Rd, Quincy e Rd, Quincy e Rd, Quincy 81.059788 -81.450086 -81.1514581 -81.484799 -81.03918 -81.03128 -81.13131286 -81.13131286 -81.13131286 -81.13131286 -81.103471 -81.099747 -81.099742 -81.099742 -81.093748 -81.103471 -81.093748 -81.103471 -81.093748 -81.103471 -81.093748 -81.103471 -81.093748 -81.103471 -81.093748 -81.103471 -81.093748 -81.103471 -81.093748 -81.103471 -81.093748 -81.103471 -81.093748 -81.103471 -81.093748 -81.103471 -81.093748 -81.103471 -81.093748 -81.103471 -81.093748 -81.103471 -81.093748 -81.103471 -81.093748 -81.103471 -81.093748 -81.103471 -81.093748 -81.103475 -8	Gadsden Gadse Gads Gadse
Potential Client Potential Client	100 N Main 1 602 E 5th AX E Jefferson 1 14615 Main 1 211 E 7th AX 121 E 7th AX 123 Jefferson 2 90 Third SX 121 E 6ast 7th 90 Third SX 121 E 6ast 7th 90 Third SX 20 Jefferson 2 90 Third SX 20 AV 20	Palm Lane Bl Palm Lane Bl ex, Havanna st, Quincy Street, Gretn. ex, Havanna son St, Quinc enAve, Gree St, Chattho hks Ferry, qui ve, Greensbc Gretna Ave, Havana way asant Rd, qui wart St, Quincy le Rd, Quincy le Rd, Quincy e Rd,	Gadsden Gadse Gadsden Gadse
Potential Client Potential Client	100 N Main 1 602 E 5th A X E Jelferson 3 14615 Main 121 E 7th A X 121 E 7th A X 123 E X 121 E Tast 7th 121 E Tast 7th 120 Third S X 121 E Tast 7th 120 Third S X 20 NUTH S I 121 E Tast 7th 120 Third S X 20 NUTH S I 121 E Tast 7th 120 Third S X 20 NUTH S I 121 E Tast 7th 120 Third S X 20 NUTH S I 121 E Tast 7th 120 Third S X 20 NUTH S I 121 E Tast 7th 20 NUTH S I 20 NU	Palm Lane Bl Aue, Havanna st, Quincy Street, Gretn, we, Havanna son St, Chattaho ks Ferty, qui ve, Greensbt Greensbt Gretna Ave, Havana way sant Rd, qui wart St, Quincy ge Rd, Quincy ge Rd, Quincy ge Rd, Quincy ge Rd, Quincy st, Quincy	Gadsden Gadse Gadse
Potential Client Potential Client	100 N Main 1 602 E 5th AX E Jefferson 1 14615 Main 1 211 E 7th AX 121 E 7th AX 123 Jefferson 2 90 Third SX 128 Flatter 100 Third SX 128 Flatter 100 Third SX 128 Flatter 100 Third SX 128 Flatter 100 Third SX 128 Flatter 128 Fl	Palm Lane Bi Palm Lane Bi ex, Havanna st, Quincy Street, Gretn. ex, Havanna son St, Quinc enAve, Gree St, Chattho hks Ferry, qui ve, Greensbc Gretna Ave, Havana way asant Rd, qui wart St, Quinc er, Quincy e Rd,	Gadsden Gadse Gadsden Gadse Gadsden Gadse Gadsden Gadse
Potential Client Potential Client	100 N Main 1 602 E 5th AX E Jefferson 3 14015 Main 121 E 7th AX 121 E 7th AX 123 E 7th AX 124 E 7th AX 125 E 7th AX 126 E 7th AX 127 E 7th AX 128 Full AX 128 Full AX 129 Third SX 121 E 7th AX 121 E 7t	Palm Lane Bl Aue, Havanna st, Quincy Street, Gretn, we, Havanna son St, Chattaho ks Ferty, qui ve, Greensbt Greensbt Gretna Ave, Havana way sant Rd, qui wart St, Quincy ge Rd, Quincy ge Rd, Quincy ge Rd, Quincy ge Rd, Quincy st, Quincy	Gadsden Gadse Gadsden Gadse Gadsden Gadse Gadsden Gadse

Fico Farms Airport	Airport
Church of Christ	Church
Dalkeith Church First Baptist Church	Church Church
First Pentecostal Holiness Church	Church
First United Pentecostal Church	Church
Long Avenue Baptist Church	Church
Philadelphia Primitive Baptist Church Saint Lawrence Church	Church
West Side Church	Church
Zion Fair Baptist Church	Church
Faith Christian School	School
Gulf County Adult School	School School
Gulf County Guidance Clinic Highland View Elementary School	School
Port Saint Joe Elementary School	School
Port Saint Joe Junior-Senior High School	School
Wewahitchka Elementary School	School
Wewahitchka Junior-Senior High School Gulf Coast Community College	School College
Gulf County Public Library	Library
Port St Joe Medical Clinic	Health Provider/Facility
Wewahitchka Medical Clinic	Health Provider/Facility
Bridge at Bay St Joe Gulf Sheriff	Health Provider/Facility Sheriff
Port St Joe Police	Police
St Joe Beach Fire Dept	Fire
Gulf Fire Station	Fire
Gulf Fire Station Gulf Fire Station	Fire Fire
Gulf Fire Station	Fire
Gulf Fire Station	Fire
Gulf Fire Station	Fire
Gardner Airport	Airport
Griffins Peace River Ranch Airport Wauchula Municipal Airport	Airport Airport
Bowling Green Church of God	Church
Charlie Creek Baptist Church	Church
Christian Bible Fellowship Church	Church
Church of Christ Church of God of the First Born	Church
Church of the Living God	Church
Crewsville Bethel Baptist Church	Church
Crossroads Community Church	Church
Faith Presbyterian Church Faith Temple Church of God	Church
First Baptist Church	Church
First Baptist Church of Zolfo Springs	Church
Friendship Church	Church
Hardee County Spanish United Methodist Church	Church
Heartland Community Church House of God Miracle Temple of Wauchula	Church Church
Immanuel Baptist Church	Church
Lake Area Bible Church	Church
Lake Dale Church	Church
Lily Church Maranatha Baptist Church	Church Church
New Hope Church	Church
New Mount Zion African Methodist Episcopal Church	Church
New Zion Church	Church
Oak Grove Church Payne Creek Church	Church Church
Saint Paul Missionary Baptist Church	Church
Sweetwater Church	Church
Union Baptist Church	Church
Hardee County Emergency Management Office	Emergency Fire
Hardee County Fire / Rescue Hardee County Fire / Rescue	Fire
Wauchula Fire Department	Fire
Zolfo Springs Fire Department	Fire
Florida Hospital Wauchula	Hospital
Winter Haven Hospital Hardee Correctional Institution	Hospital
Rest Haven County Home	Institution
Hardee Correctional Institution Library	
	Library
Bowling Green Police Department	Police
Bowling Green Police Department Wauchula Police Department	Police Police
Bowling Green Police Department Wauchula Police Department Wauchula Police Department	Police
Bowling Green Police Department Wauchula Police Department	Police Police Police
Bowling Green Police Department Wauchula Police Department Wauchula Police Department Zolfo Springs Police Department Fort Green Post Office Wauchula Post Office	Police Police Police Police Post Office Post Office
Bowling Green Police Department Wauchula Police Department Wauchula Police Department Zolfo Springs Police Department Fort Green Post Office Wauchula Post Office Bowling Green Elementary School	Police Police Police Police Post Office Post Office School
Bowling Green Police Department Wauchula Police Department Wauchula Police Department Zolfo Springs Police Department Ford Green Post Office Wauchula Post Office Bowling Green Elementary School Hardee County Community Education Center	Police Police Police Police Post Office Post Office School School
Bowling Green Police Department Wauchula Police Department Wauchula Police Department Zolfo Springs Police Department Fort Green Post Office Wauchula Post Office Bowling Green Elementary School Hardee County Community Education Center Hardee Junior High School	Police Police Police Police Post Office Post Office School
Bowling Green Police Department Wauchula Police Department Wauchula Police Department Zolfo Springs Police Department Ford Green Post Office Wauchula Post Office Bowling Green Elementary School Hardee County Community Education Center	Police Police Police Post Office Post Office School School School
Bowling Green Police Department Wauchula Police Department Zolfo Springs Police Department Fort Green Post Office Bowling Green Elementary School Hardee County Community Education Center Hardee Junior High School Heritage Private School Of Hardee County North Wauchula Elementary School	Police Police Police Post Office Post Office School School School School School School
Bowling Green Police Department Wauchula Police Department Wauchula Police Department Zolfo Springs Police Department Fort Green Post Office Bowling Green Elementary School Hardee County Community Education Center Hardee Lunior High School Heritage Private School of Hardee County North Wauchula Elementary School Wauchula Elementary School	Police Police Police Police Post Office School School School School School School School School
Bowling Green Police Department Wauchula Police Department Wauchula Police Department Zolfo Springs Police Department Fort Green Post Office Wauchula Post Office Bowling Green Elementary School Hardee Sunior High School Hardee Senior High School Hardee Senior High School Heritage Private School of Hardee County North Wauchula Elementary School Wauchula Elementary School Zolfo Elementary School	Police Police Police Post Office Post Office School School School School School School School School School School
Bowling Green Police Department Wauchula Police Department Wauchula Police Department Zolfo Springs Police Department Fort Green Post Office Wauchula Post Office Bowling Green Elementary School Hardee County Community Education Center Hardee Lunior High School Heritage Private School of Hardee County North Wauchula Elementary School Wauchula Elementary School Zolfo Elementary School Hardee County Sheriff's Office South Florida Community College	Police Police Police Police Post Office Post Office School School School School School School School School School School School School School
Bowling Green Police Department Wauchula Police Department Zolfo Springs Police Department Fort Green Post Office Wauchula Post Office Bowling Green Elementary School Hardee County Community Education Center Hardee Linnior High School Heritage Private School Of Hardee County North Wauchula Elementary School Zolfo Elementary School Zolfo Elementary School Hardee School Hardee County North Wauchula Elementary School Zolfo Elementary School Hardee School Hardee County North Wauchula Elementary School Hardee County Sheriff's Office South Florida Community College Hardee County Health Dept	Police Police Police Police Post Office School School School School School School School School School School School School School Health Provide/Pfacility
Bowling Green Police Department Wauchula Police Department Zolfo Springs Police Department Fort Green Post Office Bowling Green Elementary School Hardee Courty Community Education Center Hardee Lunior High School Hardree Santor High School Heritage Private School of Hardee County North Wauchula Elementary School Wauchula Elementary School Zolfo Elementary School Hardree Gounty Health Dept Hardee County Health Dept Hardee County Health Dept	Police Police Police Police Post Office School School School School School School School School School School School School School Health Provider/Facility Health Provider/Facility
Bowling Green Police Department Wauchula Police Department Zolfo Springs Police Department Fort Green Post Office Bowling Green Elementary School Hardee County Community Education Center Hardee Junich High School Hardee School High School Heritage Private School of Hardee County North Wauchula Elementary School Zolfo Elementary School Bardee County Sheriff's Office South Florida Community College Hardee County Health Dept Hardee Manor Healthcare FINR III, LLC	Police Police Police Police Post Office School School School School School School School School School School School School School School School Health Provider/Facility Health Provider/Facility
Bowling Green Police Department Wauchula Police Department Zolfo Springs Police Department Fort Green Post Office Bowling Green Elementary School Hardee Courty Community Education Center Hardee Lunior High School Hardree Santor High School Heritage Private School of Hardee County North Wauchula Elementary School Wauchula Elementary School Zolfo Elementary School Hardree Gounty Health Dept Hardee County Health Dept Hardee County Health Dept	Police Police Police Police Post Office School School School School School School School School School School School School School Health Provider/Facility Health Provider/Facility
Bowling Green Police Department Wauchula Police Department Zolfo Springs Police Department Fort Green Post Office Bowling Green Elementary School Hardee County Community Education Center Hardee Lunior High School Heritage Private School of Hardee County North Wauchula Elementary School Heritage Private School of Hardee County North Wauchula Elementary School Hardee South Floride South Florida Community College Hardee Elementary School Hardee County Health Dept Hardee Manor HealthCare FinX III, LLC Arglades Airport	Police Police Police Police Post Office School Schol Schol School School School School
Bowling Green Police Department Wauchula Police Department Zolfo Springs Police Department Fort Green Post Office Bowling Green Elementary School Hardee County Community Education Center Hardee Junior High School Heritage Private School Of Hardee County North Wauchula Elementary School Wauchula Elementary School Wauchula Elementary School Wauchula Elementary School South Florida Community College Hardee County Health Dept Hardee County Health Dept Hardee County Health Dept Hardee Ganor HealthCare FINR III, LLC Airglades Airport Alico-Fidda Grove Airport	Police Police Police Police Post Office School Schol Schol School School School School
Bowling Green Police Department Wauchula Police Department Zolfo Springs Police Department Fort Green Post Office Wauchula Post Office Bowling Green Elementary School Hardee Gounty Community Education Center Hardee Gounty Community Education Center Hardee Sunit High School Heritage Private School Of Hardee County North Wauchula Elementary School Mauchula Elementary School South Florida Community College Hardee Gounty Sheriff's Office South Florida Community College Hardee Manor Healthcare FINR III, LLC Airgdades Airport Alico-Fielda Grove Airport Berry Grove Airport Berg Gryens Schield	Police Police Police Police Police Post Office School Scho
Bowling Green Police Department Wauchula Police Department Zolfo Springs Police Department Fort Green Post Office Bowling Green Elementary School Hardee County Community Education Center Hardee Junior High School Heritage Private School of Hardee County North Wauchula Elementary School Wauchula Elementary School Heritage Private School of Hardee County North Wauchula Elementary School Hardee Sourth Florida Community College Hardee County Health Dept Hardee Manor HealthCare FinXe III, LLC Alico-Felda Grove Airport Berry Grove Airport Berry Grove Airport	Police Police Police Police Police Post Office School Schol Schol School School School
Bowling Green Police Department Wauchula Police Department Zolfo Springs Police Department Fort Green Post Office Wauchula Post Office Bowling Green Elementary School Hardee Gounty Community Education Center Hardee Gounty Community Education Center Hardee Sunit High School Heritage Private School Of Hardee County North Wauchula Elementary School Mauchula Elementary School South Florida Community College Hardee Gounty Sheriff's Office South Florida Community College Hardee Manor Healthcare FINR III, LLC Airgdades Airport Alico-Fielda Grove Airport Berry Grove Airport Berg Gryens Schield	Police Police Police Police Police Post Office School Scho
Bowling Green Police Department Wauchula Police Department Zolfo Springs Police Department Fort Green Post Office Bowling Green Elementary School Hardee County Community Education Center Hardee Junior High School Heritage Private School Of Hardee County North Wauchula Elementary School Wauchula Elementary School Wauchula Elementary School Wauchula Elementary School Wauchula Elementary School Hardee Geoury Heimentary School Wauchula Elementary School Hardee County Health Dept Hardee County Health Dept Hardee County Health Dept Hardee County Health Dept Hardee Gunty Health Dept Hardee Gunty Health Dept Hardee Gunty Health Dept Berry Grove Airport Alico Airport Alico Airport Berry Grove Airport Big Cynerss Airfield Bob Paul Airport Colony Heliport Cotton Strip	Police Police Police Police Post Office School Scho
Bowling Green Police Department Wauchula Police Department Zolfo Springs Police Department Fort Green Post Office Wauchula Post Office Bowling Green Elementary School Hardee County Community Education Center Hardee Lunior High School Hardee School Of Hardee County North Wauchula Elementary School Wauchula Elementary School Zolfo Elementary School Zolfo Elementary School Hardee County Nerriff's Office South Florida Community College Hardee Manor HealthCare FINR III, LLC Alico Felda Grove Airport Alico Felda Grove Airport Alico Felda Grove Airport Berry Grove Airport Big Cypress Airfield Bob Paul Airport Colton Strip Duda Airstrip	Police Police Police Police Police Post Office School Scho
Bowling Green Police Department Wauchula Police Department Zolfo Springs Police Department Fort Green Post Office Bowling Green Elementary School Hardee County Community Education Center Hardee Junior High School Heritage Private School of Hardee County North Wauchula Elementary School Heritage Private School of Hardee County North Wauchula Elementary School Wauchula Elementary School Hardee Sainor Högh School Hardee School Police South Florida Community College Hardee County Health Dept Hardee Manor HealthCare FINR III, LLC Airlos Afront Alico Arlog Grove Airport Berry Grove Airport Bob Paul Airport Colony Heliport Colony Heliport Colony Heliport Colony Heliport Colony Heliport Colony Strip Duda Airstrip	Police Police Police Police Post Office Post Office School
Bowling Green Police Department Wauchula Police Department Zolfo Springs Police Department Fort Green Post Office Bowling Green Elementary School Hardee County Community Education Center Hardee Linnicr High School Hardee Seinor High School Heritage Private School Of Hardee County North Wauchula Elementary School Zolfo Elementary School Zolfo Elementary School Hardee County Sheriff's Office South Florida Community College Hardee County Health Dept Hardee Manor Healthcare FINR III, LLC Airglades Airport Alico-Felda Grove Airport Bicro Faroe Airport Bicro Faroe Airport Bic Operes Airfield Bob Paul Airport Colton Heliport Cotton Strip Duda Airstrip	Police Police Police Police Police Post Office School Scho

Other Government Facility Other Community Support Organizat	
Other Community Support Organizat	
Other Community Support Organizat	ion
Other Community Support Organizat	ion
Other Community Support Organizat	
Other Community Support Organizat School (k-12)	1011
Other Institution of Higher Education	
Other Institution of Higher Education	
School (k-12)	
Community College	
Library	
Health Provider/Facility	
Health Provider/Facility	
Health Provider/Facility	
Sheriff Police	
Fire	
Other Government Facility	
Other Government Facility	
Other Government Facility	
Other Community Support Organizat	ion
Other Community Support Organizat	
Other Community Support Organizat	ion
Other Community Support Organizat	
Other Community Support Organizat Other Community Support Organizat	
Other Community Support Organizat	
Other Community Support Organizat	
Other Community Support Organizat	
Other Community Support Organizat	
Other Community Support Organizat	
Other Community Support Organizat	ion
Other Community Support Organizat	ion
Other Community Support Organizat	ion
Other Community Support Organizat	
Other Community Support Organizat Other Community Support Organizat	
Other Community Support Organizat	
Other Community Support Organizat	
Public Safety Entity	
Dublis Cafety Fatity	
Public Safety Entity	
Medical or Healthcare Provider	
Medical or Healthcare Provider Medical or Healthcare Provider	
Medical or Healthcare Provider Medical or Healthcare Provider Other Government Facility	
Medical or Healthcare Provider Medical or Healthcare Provider Other Government Facility Other Government Facility	
Medical or Healthcare Provider Medical or Healthcare Provider Other Government Facility Other Government Facility Library	
Medical or Healthcare Provider Medical or Healthcare Provider Other Government Facility Other Government Facility Library Public Safety Entity	
Medical or Healthcare Provider Medical or Healthcare Provider Other Government Facility Ubrary Library Public Safety Entity Public Safety Entity	
Medical or Healthcare Provider Medical or Healthcare Provider Other Government Facility Other Government Facility Library Public Safety Entity Public Safety Entity Public Safety Entity	
Medical or Healthcare Provider Medical or Healthcare Provider Other Government Facility Ubrary Public Safety Entity Public Safety Entity Public Safety Entity Public Safety Entity Public Safety Entity	
Medical or Healthcare Provider Medical or Healthcare Provider Other Government Facility Uibrary Public Safety Entity Public Safety Entity Public Safety Entity Public Safety Entity Public Safety Entity Other Government Facility	
Medical or Healthcare Provider Medical or Healthcare Provider Other Government Facility Other Government Facility Library Public Safety Entity Public Safety Entity Public Safety Entity Public Safety Entity Other Government Facility Other Government Facility	
Medical or Healthcare Provider Medical or Healthcare Provider Other Government Facility Uther Government Facility Jubics Safety Entity Public Safety Entity Public Safety Entity Public Safety Entity Other Government Facility Other Government Facility Other Government Facility	n
Medical or Healthcare Provider Medical or Healthcare Provider Other Government Facility Other Government Facility Library Public Safety Entity Public Safety Entity Public Safety Entity Public Safety Entity Other Government Facility Other Government Facility	n
Medical or Healthcare Provider Medical or Healthcare Provider Other Government Facility Other Government Facility Dubics Safety Entity Public Safety Entity Public Safety Entity Public Safety Entity Other Government Facility Other Government Facility School (k-12) Other Institution of Higher Education School (k-12)	n
Medical or Healthcare Provider Medical or Healthcare Provider Other Government Facility Other Government Facility Ubrary Public Safety Entity Public Safety Entity Public Safety Entity Other Government Facility Other Government Facility Other Government Facility School (k-12) School (k-12) School (k-12)	n
Medical or Healthcare Provider Medical or Healthcare Provider Other Government Facility Other Government Facility Library Public Safety Entity Public Safety Entity Public Safety Entity Other Government Facility Other Government Facility Other Government Facility Other Government Facility Other Government Facility Other Institution of Higher Education School (k-12) School (k-12) School (k-12)	n
Medical or Healthcare Provider Medical or Healthcare Provider Other Government Facility Other Government Facility Public Safety Entity Public Safety Entity Public Safety Entity Public Safety Entity Other Government Facility Other Government Facility Other Government Facility Other Government Facility School (k-12) School (k-12) School (k-12) School (k-12) School (k-12) School (k-12)	n
Medical or Healthcare Provider Medical or Healthcare Provider Other Government Facility Other Government Facility Library Public Safety Entity Public Safety Entity Public Safety Entity Other Government Facility Other Government Facility Other Government Facility Other Government Facility Other Government Facility School (k-12) School (k-12) School (k-12) School (k-12) School (k-12)	n
Medical or Healthcare Provider Medical or Healthcare Provider Other Government Facility Other Government Facility Public Safety Entity Public Safety Entity Public Safety Entity Other Government Facility Other Government Facility Other Government Facility School (k-12) School (k-12)	n
Medical or Healthcare Provider Medical or Healthcare Provider Other Government Facility Other Government Facility Uibrary Public Safety Entity Public Safety Entity Public Safety Entity Other Government Facility Other Government Facility Other Government Facility Other Institution of Higher Education School (k-12) School (k	n
Medical or Healthcare Provider Medical or Healthcare Provider Other Government Facility Other Government Facility Dubic Safety Entity Public Safety Entity Public Safety Entity Public Safety Entity Other Government Facility Other Institution of Higher Education School (k-12) School (k-12) School (k-12) School (k-12) Public Safety Entity Community College Health Provider/Facility	n
Medical or Healthcare Provider Medical or Healthcare Provider Other Government Facility Other Government Facility Public Safety Entity Public Safety Entity Public Safety Entity Other Government Facility Other Government Facility Other Government Facility Other Government Facility School (k-12) School (k-12) S	n
Medical or Healthcare Provider Medical or Healthcare Provider Other Government Facility Other Government Facility Dubics afety Entity Public Safety Entity Public Safety Entity Public Safety Entity Other Government Facility Other Government Facility Other Government Facility Other Government Facility Other Government Facility School (k-12) School (k-12) School (k-12) School (k-12) School (k-12) School (k-12) School (k-12) School (k-12) School (k-12) Public Safety Entity Community College Health Provider/Facility Health Provider/Facility	n
Medical or Healthcare Provider Medical or Healthcare Provider Other Government Facility Other Government Facility Public Safety Entity Public Safety Entity Public Safety Entity Public Safety Entity Other Government Facility Other Government Facility Other Government Facility Other Institution of Higher Education School (k-12) School (k-12) Health Provider/Facility Health Provider/Facility Health Provider/Facility	n
Medical or Healthcare Provider Medical or Healthcare Provider Other Government Facility Other Government Facility Library Public Safety Entity Public Safety Entity Public Safety Entity Other Government Facility Other Government Facility Other Government Facility Other Government Facility School (k-12) School (k-12) School (k-12) School (k-12) School (k-12) School (k-12) School (k-12) School (k-12) School (k-12) School (k-12) Health Provider/Facility Health Provider/Facility Health Provider/Facility Health Provider/Facility	n
Medical or Healthcare Provider Medical or Healthcare Provider Other Government Facility Other Government Facility Public Safety Entity Public Safety Entity Public Safety Entity Public Safety Entity Other Government Facility Other Government Facility Other Government Facility School (k-12) School (k-12) School (k-12) School (k-12) School (k-12) School (k-12) School (k-12) School (k-12) School (k-12) School (k-12) Health Provider/Facility Health Provider/Facility Health Provider/Facility Other Government Facility Other Government Facility	n
Medical or Healthcare Provider Medical or Healthcare Provider Other Government Facility Other Government Facility Public Safety Entity Public Safety Entity Public Safety Entity Other Government Facility Other Government Facility Other Government Facility School (k-12) School (k-12)	n
Medical or Healthcare Provider Medical or Healthcare Provider Other Government Facility Other Government Facility Dubics Safety Entity Public Safety Entity Public Safety Entity Public Safety Entity Other Government Facility Other Government Facility Other Government Facility School (k-12) School (k-12) Health Provider/Facility Health Provider/Facility Health Provider/Facility Other Government Facility Other Government Facility Other Government Facility	n
Medical or Healthcare Provider Medical or Healthcare Provider Other Government Facility Other Government Facility Public Safety Entity Public Safety Entity Public Safety Entity Other Government Facility Other Government Facility Other Government Facility School (k-12) School (k-12)	n
Medical or Healthcare Provider Medical or Healthcare Provider Other Government Facility Other Government Facility Public Safety Entity Public Safety Entity Public Safety Entity Public Safety Entity Other Government Facility Other Government Facility Other Government Facility School (k-12) School	n
Medical or Healthcare Provider Medical or Healthcare Provider Other Government Facility Other Government Facility Public Safety Entity Public Safety Entity Public Safety Entity Public Safety Entity Other Government Facility Other Government Facility Other Government Facility School (k-12) School (k-12) School (k-12) School (k-12) School (k-12) School (k-12) Public Safety Entity Community College Health Provider/Facility Health Provider/Facility Other Government Facility Other Government Facility	n
Medical or Healthcare Provider Medical or Healthcare Provider Other Government Facility Other Government Facility Public Safety Entity Public Safety Entity Public Safety Entity Public Safety Entity Other Government Facility Other Government Facility Other Government Facility School (k-12) School	n
Medical or Healthcare Provider Medical or Healthcare Provider Other Government Facility Other Government Facility Public Safety Entity Public Safety Entity Public Safety Entity Other Government Facility Other Government Facility Other Government Facility School (k-12) School (k-12)	n
Medical or Healthcare Provider Medical or Healthcare Provider Other Government Facility Other Government Facility Public Safety Entity Public Safety Entity Public Safety Entity Public Safety Entity Other Government Facility Other Government Facility Other Government Facility School (k-12) School (k-12) School (k-12) School (k-12) School (k-12) School (k-12) School (k-12) School (k-12) School (k-12) School (k-12) Public Safety Entity Community College Health Provider/Facility Health Provider/Facility Other Government Facility Other Government Facility	n

Potential Client	30.0585352	-85.2810284	Gulf
Potential Client		-85.2013049	Gulf
Potential Client		-85.1590821	Gulf
Potential Client	29.8015981	-85.2929738 -85.2971405	Gulf
Potential Client Potential Client	29.8057647 30.1085338		Gulf Gulf
Potential Client		-85.2985294	Gulf
Potential Client	29.7932651	-85.2971405	Gulf
Potential Client		-85.1988049	Gulf
Potential Client		-85.2101939	Gulf
Potential Client	29.8099312	-85.2985294	Gulf
Potential Client		-85.2957516	Gulf
Potential Client		-85.2979739	Gulf
Potential Client		-85.3010295	Gulf
Potential Client Potential Client	29.8410415	-85.318252 -85.2918626	Gulf Gulf
Potential Client	29.7882652		Gulf
Potential Client	30.1052006		Gulf
Potential Client	30.1065894	-85.2007493	Gulf
Potential Client	3800 Garrison		
Potential Client	110 Library I	Dr, Hwy 71N,	Gulf
Potential Client	2475 Garriso		
Potential Client Potential Client	807 W Hwy 2 220 9th St, F		
Potential Client	1000 Cecil G.		
Potential Client	410 Williams		
Potential Client	7912 Alaban	na Ave, Port :	Gulf
Potential Client		Bridge Rd, F	
Potential Client	Beaches Por		Gulf
Potential Client		St, Port St J	
Potential Client Potential Client	200 Ike Stee	ST, Port St	
Potential Client	273 CR 381,	Wewahitchk	Gulf
Potential Client	27.3447663	-81.7920262	Hardee
Potential Client	27.419208	-81.7920262 -81.832305	Hardee
Potential Client	27.5139268	-81.8803616	Hardee
Potential Client	27.62721	-81.825456	Hardee
Potential Client	27.56348		Hardee
Potential Client Potential Client	27.625981 27.5454	-81.824064 -81.8173	Hardee Hardee
Potential Client	27.5454	-81.8173	Hardee
Potential Client	27.631523	-81.828739	Hardee
Potential Client	27.4229	-81.5828	Hardee
Potential Client	27.4974	-81.7911	Hardee
Potential Client	27.5479	-81.8128	Hardee
Potential Client	27.5543	-81.8141	Hardee
Potential Client	27.529	-81.8013	Hardee
Potential Client Potential Client	27.4951 27.4555954	-81.7931 -81.7753596	Hardee Hardee
Potential Client	27.43333334	-81.7872	Hardee
Potential Client	27.5462	-81.8243	Hardee
Potential Client	27.5292	-81.8018	Hardee
Potential Client	27.6273	-81.822	Hardee
Potential Client	27.5875	-81.7681	Hardee
Potential Client	27.5872577	-81.767304	Hardee
Potential Client Potential Client	27.3644883 27.5015	-81.9798078 -81.7206	Hardee Hardee
Potential Client		-81.7511926	Hardee
Potential Client	27.5253	-81.8019	Hardee
Potential Client		-82.0186974	Hardee
Potential Client	27.4917053		Hardee
Potential Client	27.6430894		Hardee
Potential Client	27.3639	-81.8964	Hardee
Potential Client Potential Client	27.4064304 27.3644	-81.7020244 -81.9796	Hardee Hardee
Potential Client		-81.8150933	Hardee
Potential Client		-81.8101293	Hardee
Potential Client		-81.8233143	Hardee
Potential Client		-81.8141469	Hardee
Potential Client		-81.7961129	Hardee
Potential Client Potential Client	27.53594 27.54882		Hardee Hardee
Potential Client	27.5906		Hardee
Potential Client		-81 6784129	Hardee
Potential Client	27.590407	-82.014849	Hardee
Potential Client		-81.8227451	Hardee
Potential Client		-81.8142946	
Potential Client Potential Client		-81.8126041 -81.7967796	
Potential Client		-81.9442515	
Potential Client	27.547426		
Potential Client		-81.8211939	Hardee
	27.5430925	-81.818416	
Potential Client			
Potential Client	27.5414258	-81.818416	
Potential Client Potential Client	27.5414258 27.5450368	-81.818416 -81.818416	
Potential Client Potential Client Potential Client	27.5414258 27.5450368 27.4803169	-81.818416 -81.818416 -81.9178623	Hardee
Potential Client Potential Client Potential Client Potential Client	27.5414258 27.5450368 27.4803169 27.55337	-81.818416 -81.818416 -81.9178623 -81.8164716	Hardee Hardee
Potential Client Potential Client Potential Client	27.5414258 27.5450368 27.4803169 27.55337 27.5397592	-81.818416 -81.818416 -81.9178623 -81.8164716 -81.818416	Hardee Hardee Hardee
Potential Client Potential Client Potential Client Potential Client Potential Client Potential Client Potential Client	27.5414258 27.5450368 27.4803169 27.55337 27.55337 27.5397592 27.4958717 27.543489	-81.818416 -81.818416 -81.9178623 -81.8164716 -81.818416 -81.7859154 -81.8023495	Hardee Hardee Hardee Hardee Hardee
Potential Client Potential Client Potential Client Potential Client Potential Client Potential Client Potential Client	27.5414258 27.5450368 27.4803169 27.55337 27.5397592 27.4958717 27.543489 2968 US 17	-81.818416 -81.818416 -81.9178623 -81.8164716 -81.818416 -81.7859154 -81.8023495 N, Bowling G	Hardee Hardee Hardee Hardee Hardee Hardee
Potential Client Potential Client Potential Client Potential Client Potential Client Potential Client Potential Client Potential Client Potential Client	27.5414258 27.5450368 27.4803169 27.55337 27.5397592 27.4958717 27.543489 2968 US 17 115 K.D. Ret	-81.818416 -81.9178623 -81.8164716 -81.818416 -81.818416 -81.7859154 -81.8023495 N, Bowling G vel Road, Wa	Hardee Hardee Hardee Hardee Hardee Hardee
Potential Client Potential Client Potential Client Potential Client Potential Client Potential Client Potential Client Potential Client Potential Client	27.5414258 27.5450368 27.4803169 27.55337 27.5397592 27.4958717 27.543489 2968 US 17 115 K.D. Re 401 Orange	-81.818416 -81.818416 -81.9178623 -81.8164716 -81.818416 -81.7859154 -81.8023495 N, Bowling G vel Road, Wa Place, Waucl	Hardee Hardee Hardee Hardee Hardee Hardee Hardee Hardee
Potential Client Potential Client Potential Client Potential Client Potential Client Potential Client Potential Client Potential Client Potential Client Potential Client	27.5414258 27.5450368 27.4803169 27.55337 27.5397592 27.4958717 27.543489 27.648 US 17 115 K.D. Ret 401 Orange 1962 Vandol	-81.818416 -81.818416 -81.9178623 -81.818416 -81.818416 -81.7859154 -81.8023495 N, Bowling G vel Road, Wa Place, Wauc ah Rd, Wauc	Hardee Hardee Hardee Hardee Hardee Hardee Hardee Hardee Hardee
Potential Client Potential Client Potential Client Potential Client Potential Client Potential Client Potential Client Potential Client Potential Client	27.5414258 27.5450368 27.4803169 27.55337 27.5397592 27.4958717 27.543489 27.648 US 17 115 K.D. Ret 401 Orange 1962 Vandol	-81.818416 -81.818416 -81.9178623 -81.8164716 -81.818416 -81.7859154 -81.8023495 N, Bowling G vel Road, Wa Place, Waucl	Hardee Hardee Hardee Hardee Hardee Hardee Hardee Hardee Hendry
Potential Client Potential Client	27.5414258 27.5450368 27.4803169 27.55337 27.5337592 27.4958717 27.543489 2968 US 17 115 K.D. Ret 401 Orange 1962 Vandol 26.7422876 26.5956821 26.5195193	-81.818416 -81.9178623 -81.9178623 -81.8164716 -81.818416 -81.7859154 -81.8023495 N, Bowling G vel Road, Wa Place, Waucl ah Rd, Wauc -81.0495115 -81.325697 -81.3814646	Hardee Hardee Hardee Hardee Hardee Hardee Hardee Hardee Hendry Hendry Hendry
Potential Client Potential Client	27.5414258 27.5450368 27.4803169 27.55337 27.5397592 27.4958717 27.543489 2968 US 17 115 K.D. Ret 401 Orange 1962 Vandol 26.7422876 26.5986821 26.5195193 26.6959017	-81.818416 -81.9178623 -81.818416 -81.9178623 -81.818416 -81.818416 -81.7859154 -81.8023495 N, Bowling G vel Road, Wau Place, Waud ah Rd, Wauc -81.0495115 -81.1325697 -81.314646 -81.4903551	Hardee Hardee Hardee Hardee Hardee Hardee Hardee Hardee Hendry Hendry Hendry
Potential Client Potential Client	27.5414258 27.5450368 27.4803169 27.55337 27.55337 27.55397592 27.4958717 27.543489 2968 US 17 115 K.D. Ret 401 Orange 1962 Vandol 26.7422876 26.55966821 26.5195193 26.6959017 26.3206365	-81.818416 -81.818416 -81.9178623 -81.8164716 -81.818416 -81.7859154 -81.8023495 N, Bowling G yel Road, Wa Place, Waud ah Rd, Waud -81.0495115 -81.1325697 -81.3814646 -81.4903551 -81.903551	Hardee Hardee Hardee Hardee Hardee Hardee Hardee Hardee Hendry Hendry Hendry Hendry Hendry
Potential Client Potential Client	27.5414258 27.5450368 27.4803169 27.55337 27.5397592 27.4958717 27.543489 2968 US 17 115 K.D. Rei 401 Orange 1962 Vandol 26.7422876 26.5956821 26.5195193 26.6959017 26.3206365 26.6839575	-81.818416 -81.9178623 -81.9178623 -81.9164716 -81.818416 -81.7859154 -81.8023495 N, Bowling G vel Road, Wa Place, Waud ah Rd, Wauc -81.0495115 -81.3814646 -81.4903551 -80.9875671 -81.4495208	Hardee Hardee Hardee Hardee Hardee Hardee Hardee Hardee Hardee Hendry Hendry Hendry Hendry Hendry
Potential Client Potential Client	27.5414258 27.5450368 27.4803169 27.55337 27.55337 27.55337 27.543489 2968 US 17 115 K.D. Ret 401 Orange 1962 Vandol 26.7422876 26.5986821 26.5195193 26.6559017 26.3206365 26.6839575 26.7533991	-81.818416 -81.818416 -81.9178623 -81.8164716 -81.8164716 -81.818416 -81.829154 -81.8022495 N, Bowling G vel Road, Wa Place, Wauci ah Rd, Wauci -81.0495115 -81.381466 -81.381466 -81.38475671 -81.381467 -81.38475671	Hardee Hardee Hardee Hardee Hardee Hardee Hardee Hardee Hardee Hendry Hendry Hendry Hendry Hendry Hendry Hendry
Potential Client Potential Client	27.5414258 27.5450368 27.4803169 27.55337 27.5337592 27.4558717 27.534789 2968 US 17 115 K.D. Re 401 Orange 2068 US 17 105 Complexibility 26.5396821 26.5396821 26.639575 26.733391 26.7136789	-81.818416 -81.818416 -81.9178623 -81.9178623 -81.9178623 -81.958914 -81.95914 -81.95914 -81.95914 -81.92914 -81.92917 -81.3184646 -81.499208 -81.382751 -81.349520 -81.342979 -81.3530781	Hardee Hardee Hardee Hardee Hardee Hardee Hardee Hardee Hendry Hendry Hendry Hendry Hendry Hendry Hendry Hendry
Potential Client Potential Client	27.5414258 27.540368 27.4803169 27.55337 27.5397592 27.4958717 27.543489 2968 US 17 26.542876 26.542876 26.5495133 26.5495133 26.5495133 26.5495133 26.5495133 26.7333991 26.733789 26.733789	-81.818416 -81.818416 -81.9178623 -81.8164716 -81.8164716 -81.818416 -81.829154 -81.8022495 N, Bowling G vel Road, Wa Place, Wauci ah Rd, Wauci -81.0495115 -81.381466 -81.381466 -81.38475671 -81.381467 -81.38475671	Hardee Hardee Hardee Hardee Hardee Hardee Hardee Hardee Hendry Hendry Hendry Hendry Hendry Hendry Hendry Hendry Hendry
Potential Client Potential Client	27.5414258 27.540368 27.4803169 27.55337 27.5397592 27.4958717 27.543489 2968 US 17 26.542876 26.542876 26.5495133 26.5495133 26.5495133 26.5495133 26.5495133 26.7333991 26.733789 26.733789	-81.818416 -81.818416 -81.9178623 -81.9178623 -81.9178623 -81.7859154 -81.7859154 -81.7859154 -81.7859154 -81.0495115 -81.1325697 -81.3814646 -81.4903515 -81.4920520 -81.384797 -81.383479 -81.3847	Hardee Harde Hardey Hendry Hendry Hendry Hendry Hendry Hendry Hendry Hendry Hendry Hendry
Potential Client Potential Client	27.5414258 27.540368 27.540368 27.5337 27.539752 27.4958717 27.539752 27.4958717 27.539752 2966 US 17 2966 US 17 2966 US 17 2966 US 17 2067 2966 US 17 26.539868 26.539808 26.7533991 26.7136789 26.7533991 26.7136789 26.53900818 26.53900818 26.7345107	-81.818416 -81.9178623 -81.9178623 -81.9178623 -81.818416 -81.928623 -81.818416 -81.7859154 -81.818416 -81.7859154 -81.8289154 -81.1225697 -81.324597 -81.324597 -81.324597 -81.342469 -81.429528 -81.342479 -81.324577 -81.34279 -81.34279 -81.4227976 -81.43228 -80.9453436 -80.945345 -80.945345 -80.945345 -80.945345 -80.945345 -80.945345 -80.945345 -80.945345 -80.945345 -80.945545 -80.9455455 -80.9455455 -80.9455455 -80.9455455 -80.94554555 -80.94554555 -80.94554555 -80.945545555 -80.94554555555555555555555555555555555555	Hardee Harde Hardey H
Potential Client Potential Client	27.5414258 27.540368 27.540368 27.5337 27.539752 27.4958717 27.539752 27.4958717 27.539752 2966 US 17 2966 US 17 2966 US 17 2966 US 17 2067 2966 US 17 26.539868 26.539808 26.7533991 26.7136789 26.7533991 26.7136789 26.53900818 26.53900818 26.7345107	-81.818416 -81.818416 -81.9178623 -81.9178623 -81.818416 -81.725915 -81.818416 -81.725915 -81.725915 -81.32464 -81.3495115 -81.381464 -81.349515 -81.381464 -81.3492508 -81.384797 -81.5320781 -81.5320781 -81.5320781 -81.5320781 -81.5320781	Hardee Harde Hardey Herdey Herdey Herdey Herdey Herdey Herdey Herdey Herdey Herdey Herdey Herdey Herdey Herdey

Other Government Facility

Williams Sky Manor Airport

Big Cypress Church Caloosa Baptist Church

Central Church of Christ

Church of Peace Community Presbyterian Church

Felda Church

Christ the King Lutheran Church Church of God of Labelle

Faith Chapel Pentecostal Church of God Faith Lutheran Church

First Anostolic Church of Clewiston

Mount Calvary Missionary Church Mount Zion Church

New Life Bible Learning Center

Pioneer First Baptist Church Saint Margarets Catholic Church

Saint Martins Episcopal Church

Hendry Hospital Hendry Regional Medical Center Hendry Correctional Institution

Clewiston Public Library Harlem Community Library Clewiston Museum

Clewiston Police Department

Clewiston Community School Clewiston High School

Clewiston Intermediate School

Clewiston Middle School Clewiston Primary School Community Christian School of LaBelle LaBelle Community School

LaBelle Elementary School LaBelle High School

LaBelle Intermediate School LaBelle Middle School

Edison State College Hendry County Health Dept Hendry County Health Dept

Palm Terrace of Clewiston Oakbrook of Labelle Lake Surgical

Hendry Avon Park Municipal Airport Florida Hospital Lake Placid Heliport Florida Hospital Sebring Heliport

Highlands Regional Medical Center Heliport J H Hendrie Farms Airport Kings Port Airport

Vinces Airport Walker Memorial Medical Center Heliport Spring Lake Community Center

Griffin Blue Head Ranch Airport

Lake Persimmon Airstrip

Placid Lakes Airport Sebring Regional Airport

Sunshine Ranchettes Airport

Alliance Church of Sebring

Atonement Lutheran Church Bethany Baptist Church Bethel Baptist Church

Christ Fellowship Church Church of Christ Church of Christ of Avon Park

Church of Christ of Nazareth

Church of Christ of Sebring Church of God Church of God in Christ

Church of the Nazarene

Church of God in Christ Church of God of Placid Temple Church of the Nazarene

Community Christian Church of Sebring Country Baptist Church Covenant Presbyterian Church

Emmanuel Church of the Living God

Episcopal Church of the Redeemer Faith Baptist Church Faith Missionary Baptist Church Faith Temple Ministries of Avon Park First Baptist Church

First Baptist Church of Lake Josephine

First Baptist Church of Leisure Lakes

Apostolic Church of Jesus

Beulah Baptist Church Bible Fellowship Church

Calvary Baptist Church

Calvary Church

Hendry County Sheriff's Office East District Hendry County Sheriff's Office West District City of Clewiston Wastewater Treatment Facility

Seminole Tribe Police Clewiston Post Office Labelle Post Office Alsachkee Dav School

Turning Point Church of God Edison State College - Hendry Glades Center Clewiston Fire Department

Felda Volunteer Fire Department La Belle Fire Department Montura - Flaghole Voluteer Fire Department

Pioneer Plantation Volunteer Fire Department

New Testament Church

Truevine Church

First Baptist Church of Labelle High Haven Church Highlands Grace Reformed Church

Critical	Facilities

Airport
Church
Church
Church
Church Church
Church
Church Church
Church
Church Church
Church
Church
Church
College
Fire
Fire
Fire
Fire
Hospital
Hospital
Institution Library
Library
Museum
Police
Police
Post Office
Post Office School
School School
School
School School
School
School
School
Sheriff
Sheriff
Water/Waste
Water/Waste College
Water/Waste College Health Provider/Facility
Water/Waste College
Water/Waste College Health Provider/Facility Health Provider/Facility Health Provider/Facility Health Provider/Facility
Water/Waste College Health Provider/Facility Health Provider/Facility Health Provider/Facility Health Provider/Facility Health Provider/Facility
Water/Waste College Health Provider/Facility Health Provider/Facility Health Provider/Facility Health Provider/Facility Health Provider/Facility Public Housing
Water/Waste College Health Provider/Facility Health Provider/Facility Health Provider/Facility Health Provider/Facility Public Housing Airport
Water/Waste College Health Provider/Facility Health Provider/Facility Health Provider/Facility Health Provider/Facility Health Provider/Facility Public Housing Airport Airport
Water/Waste College Health Provider/Facility Health Provider/Facility Health Provider/Facility Health Provider/Facility Public Housing Airport
Water/Waste College Health Provider/Facility Health Provider/Facility Health Provider/Facility Health Provider/Facility Public Housing Airport Airport Airport
Water/Waste College Health Provider/Facility Health Provider/Facility Health Provider/Facility Health Provider/Facility Public Housing Airport Airport Airport Airport Airport Airport Airport
Water/Waste College Health Provider/Facility Health Provider/Facility Health Provider/Facility Health Provider/Facility Public Housing Airport Airport Airport Airport Airport Airport Airport Airport
Water/Waste College Health Provider/Facility Health Provider/Facility Health Provider/Facility Health Provider/Facility Public Housing Airport Airport Airport Airport Airport Airport Airport Airport Airport Airport
Water/Waste College Health Provider/Facility Health Provider/Facility Health Provider/Facility Health Provider/Facility Public Housing Airport Airport Airport Airport Airport Airport Airport Airport Airport Airport Airport Airport
Water/Waste College Health Provider/Facility Health Provider/Facility Health Provider/Facility Health Provider/Facility Public Housing Airport Airport Airport Airport Airport Airport Airport Airport Airport Airport
Water/Waste College Health Provider/Facility Health Provider/Facility Health Provider/Facility Health Provider/Facility Public Housing Airport Airport Airport Airport Airport Airport Airport Airport Airport Airport Airport Airport Airport Airport Airport Airport
Water/Waste College Health Provider/Facility Health Provider/Facility Health Provider/Facility Health Provider/Facility Health Provider/Facility Public Housing Airport
Water/Waste College Health Provider/Facility Health Provider/Facility Health Provider/Facility Health Provider/Facility Public Housing Airport
Water/Waste College Health Provider/Facility Health Provider/Facility Health Provider/Facility Health Provider/Facility Public Housing Airport Center
Water/Waste College Health Provider/Facility Health Provider/Facility Health Provider/Facility Health Provider/Facility Public Housing Airport Church
Water/Waste College Health Provider/Facility Health Provider/Facility Health Provider/Facility Health Provider/Facility Public Housing Airport Airport Airport Airport Airport Airport Airport Airport Airport Airport Airport Airport Airport Airport Airport Airport Airport Airport Center Church Church
Water/Waste College Health Provider/Facility Health Provider/Facility Health Provider/Facility Health Provider/Facility Public Housing Airport Church
Water/Waste College Health Provider/Facility Health Provider/Facility Health Provider/Facility Health Provider/Facility Health Provider/Facility Public Housing Airport Airport Airport Airport Airport Airport Airport Airport Airport Airport Airport Airport Airport Airport Center Church Church Church
Water/Waste College Health Provider/Facility Health Provider/Facility Health Provider/Facility Health Provider/Facility Public Housing Airport Airport Airport Airport Airport Airport Airport Airport Airport Airport Airport Airport Airport Center Church Church Church Church Church
Water/Waste College Health Provider/Facility Health Provider/Facility Health Provider/Facility Health Provider/Facility Public Housing Airport Airport Airport Airport Airport Airport Airport Airport Airport Airport Airport Airport Airport Airport Center Church Church Church Church Church Church
Water/Waste College Health Provider/Facility Health Provider/Facility Health Provider/Facility Health Provider/Facility Public Housing Airport Airport Airport Airport Airport Airport Airport Airport Airport Airport Airport Airport Airport Center Church Church Church Church Church Church Church Church
Water/Waste College Health Provider/Facility Health Provider/Facility Health Provider/Facility Health Provider/Facility Public Housing Airport Airport Airport Airport Airport Airport Airport Airport Airport Airport Airport Airport Airport Airport Airport Airport Airport Church Church Church Church Church Church Church Church
Water/Waste College Health Provider/Facility Health Provider/Facility Health Provider/Facility Health Provider/Facility Public Housing Airport Airport Airport Airport Airport Airport Airport Airport Airport Airport Airport Airport Airport Center Church Church Church Church Church Church Church Church
Water/Waste College Health Provider/Facility Health Provider/Facility Health Provider/Facility Health Provider/Facility Public Housing Airport Airport Airport Airport Airport Airport Airport Airport Airport Airport Airport Airport Airport Airport Center Church
Water/Waste College Health Provider/Facility Health Provider/Facility Health Provider/Facility Health Provider/Facility Public Housing Airport Airport Airport Airport Airport Airport Airport Airport Airport Airport Airport Airport Airport Center Church
Water/Waste College Health Provider/Facility Health Provider/Facility Health Provider/Facility Health Provider/Facility Public Housing Airport Airport Airport Airport Airport Airport Airport Airport Airport Airport Airport Airport Airport Airport Airport Church
Water/Waste College Health Provider/Facility Health Provider/Facility Health Provider/Facility Health Provider/Facility Public Housing Airport Airport Airport Airport Airport Airport Airport Airport Airport Airport Airport Airport Airport Center Church
Water/Waste College Health Provider/Facility Health Provider/Facility Health Provider/Facility Health Provider/Facility Public Housing Airport Airport Airport Airport Airport Airport Airport Airport Airport Airport Airport Airport Airport Airport Church
Water/Waste College Health Provider/Facility Health Provider/Facility Health Provider/Facility Health Provider/Facility Public Housing Airport Airport Airport Airport Airport Airport Airport Airport Airport Airport Airport Airport Airport Center Church
Water/Waste College Health Provider/Facility Health Provider/Facility Health Provider/Facility Health Provider/Facility Public Housing Airport Airport Airport Airport Airport Airport Airport Airport Airport Airport Airport Airport Airport Church
Water/Waste College Health Provider/Facility Health Provider/Facility Health Provider/Facility Health Provider/Facility Public Housing Airport Airport Airport Airport Airport Airport Airport Airport Airport Airport Airport Airport Church
Water/Waste College Health Provider/Facility Health Provider/Facility Health Provider/Facility Health Provider/Facility Public Housing Airport Airport Airport Airport Airport Airport Airport Airport Airport Airport Airport Airport Airport Church
Water/Waste College Health Provider/Facility Health Provider/Facility Health Provider/Facility Health Provider/Facility Public Housing Airport Airport Airport Airport Airport Airport Airport Airport Airport Airport Airport Center Church
Water/Waste College Health Provider/Facility Health Provider/Facility Health Provider/Facility Health Provider/Facility Public Housing Airport Airport Airport Airport Airport Airport Airport Airport Airport Airport Airport Airport Church
Water/Waste College Health Provider/Facility Health Provider/Facility Health Provider/Facility Health Provider/Facility Health Provider/Facility Public Housing Airport Airport Airport Airport Airport Airport Airport Airport Airport Airport Center Church
Water/Waste College Health Provider/Facility Health Provider/Facility Health Provider/Facility Health Provider/Facility Public Housing Airport Airport Airport Airport Airport Airport Airport Airport Airport Airport Airport Airport Church
Water/Waste College Health Provider/Facility Health Provider/Facility Health Provider/Facility Health Provider/Facility Public Housing Airport Airport Airport Airport Airport Airport Airport Airport Airport Airport Airport Courch Church
Water/Waste College Health Provider/Facility Health Provider/Facility Health Provider/Facility Health Provider/Facility Public Housing Airport Airport Airport Airport Airport Airport Airport Airport Airport Airport Airport Church

Church

Other Government Facility
Other Community Support Organization
Other Community Support Organization
Other Community Support Organization Other Community Support Organization
Other Community Support Organization
Other Community Support Organization
Other Community Support Organization
Other Community Support Organization Other Community Support Organization
Other Community Support Organization
Other Community Support Organization
Other Community Support Organization
Other Community Support Organization Other Community Support Organization
Other Community Support Organization
Other Community Support Organization
Other Community Support Organization Other Community Support Organization
Other Community Support Organization
Other Community Support Organization
Other Community Support Organization
Other Community Support Organization Other Community Support Organization
Other Institution of Higher Education
Public Safety Entity
Public Safety Entity
Public Safety Entity Public Safety Entity
Public Safety Entity
Medical or Healthcare Provider
Medical or Healthcare Provider Other Government Facility
Library
Library
Other Community Support Organization
Public Safety Entity Public Safety Entity
Other Government Facility
Other Government Facility
School (k-12)
School (k-12) School (k-12)
School (k-12)
School (k-12)
School (k-12) School (k-12)
School (k-12)
School (k-12)
School (k-12) School (k-12)
School (k-12)
JC1001 (K-12)
Public Safety Entity
Public Safety Entity Public Safety Entity
Public Safety Entity Public Safety Entity Other Government Facility Community College
Public Safety Entity Public Safety Entity Other Government Facility Community College Health Provider/Facility
Public Safety Entity Public Safety Entity Other Government Facility Community College Health Provider/Facility Health Provider/Facility
Public Safety Entity Public Safety Entity Other Government Facility Community College Health Provider/Facility Health Provider/Facility Health Provider/Facility Health Provider/Facility
Public Safety Entity Public Safety Entity Other Government Facility Community College Health Provider/Facility Health Provider/Facility Health Provider/Facility Health Provider/Facility
Public Safety Entity Public Safety Entity Other Government Facility Community College Health Provider/Facility Health Provider/Facility Health Provider/Facility Health Provider/Facility Health Provider/Facility Health Provider/Facility Health Provider/Facility
Public Safety Entity Public Safety Entity Other Government Facility Community College Health Provider/Facility Health Provider/Facility Health Provider/Facility Health Provider/Facility Public Housing Other Government Facility
Public Safety Entity Public Safety Entity Other Government Facility Community College Health Provider/Facility Health Provider/Facility Health Provider/Facility Health Provider/Facility Health Provider/Facility Public Housing Other Government Facility Other Government Facility
Public Safety Entity Public Safety Entity Other Government Facility Community College Health Provider/Facility Health Provider/Facility Health Provider/Facility Health Provider/Facility Health Provider/Facility Public Housing Other Government Facility Other Government Facility Other Government Facility Other Government Facility
Public Safety Entity Public Safety Entity Other Government Facility Community College Health Provider/Facility Health Provider/Facility Health Provider/Facility Health Provider/Facility Health Provider/Facility Public Housing Other Government Facility Other Government Facility
Public Safety Entity Public Safety Entity Other Government Facility Community College Health Provider/Facility Health Provider/Facility Health Provider/Facility Health Provider/Facility Health Provider/Facility Public Housing Other Government Facility Other Government Facility Other Government Facility Other Government Facility Other Government Facility Other Government Facility Other Government Facility
Public Safety Entity Public Safety Entity Other Government Facility Community College Health Provider/Facility Health Provider/Facility Health Provider/Facility Health Provider/Facility Health Provider/Facility Health Provider/Facility Other Government Facility Other Government Facility
Public Safety Entity Public Safety Entity Other Government Facility Community College Health Provider/Facility Health Provider/Facility Health Provider/Facility Health Provider/Facility Public Housing Other Government Facility Other Government Facility
Public Safety Entity Public Safety Entity Other Government Facility Community College Health Provider/Facility Health Provider/Facility Health Provider/Facility Health Provider/Facility Public Housing Other Government Facility Other Government Facility
Public Safety Entity Public Safety Entity Other Government Facility Community College Health Provider/Facility Health Provider/Facility Health Provider/Facility Health Provider/Facility Public Housing Other Government Facility Other Government Facility
Public Safety Entity Public Safety Entity Other Government Facility Community College Health Provider/Facility Health Provider/Facility Health Provider/Facility Health Provider/Facility Health Provider/Facility Public Housing Other Government Facility Other Government Facility
Public Safety Entity Public Safety Entity Other Government Facility Community College Health Provider/Facility Health Provider/Facility Health Provider/Facility Health Provider/Facility Health Provider/Facility Health Provider/Facility Other Government Facility Other Government Facility
Public Safety Entity Public Safety Entity Other Government Facility Community College Health Provider/Facility Health Provider/Facility Health Provider/Facility Health Provider/Facility Public Housing Other Government Facility Other Gomunity Support Organization
Public Safety Entity Public Safety Entity Other Government Facility Community College Health Provider/Facility Health Provider/Facility Health Provider/Facility Health Provider/Facility Health Provider/Facility Health Provider/Facility Health Provider/Facility Other Government Facility Other Government Fa
Public Safety Entity Public Safety Entity Other Government Facility Community College Health Provider/Facility Health Provider/Facility Health Provider/Facility Health Provider/Facility Public Housing Other Government Facility Other Gomunity Support Organization Other Community Support Organization
Public Safety Entity Public Safety Entity Other Government Facility Community College Health Provider/Facility Health Provider/Facility Health Provider/Facility Health Provider/Facility Health Provider/Facility Health Provider/Facility Other Government Facility Other Government F
Public Safety Entity Public Safety Entity Other Government Facility Community College Health Provider/Facility Health Provider/Facility Health Provider/Facility Health Provider/Facility Health Provider/Facility Health Provider/Facility Other Government Facility Other Gomunity Support Organization Other Community Support Organization
Public Safety Entity Public Safety Entity Other Government Facility Community College Health Provider/Facility Health Provider/Facility Health Provider/Facility Health Provider/Facility Health Provider/Facility Health Provider/Facility Health Provider/Facility Other Government Facility Other Gomunity Support Organization Other Community Support Organization
Public Safety Entity Public Safety Entity Other Government Facility Community College Health Provider/Facility Health Provider/Facility Health Provider/Facility Health Provider/Facility Health Provider/Facility Health Provider/Facility Other Government Facility Other Government F
Public Safety Entity Public Safety Entity Other Government Facility Community College Health Provider/Facility Health Provider/Facility Health Provider/Facility Health Provider/Facility Health Provider/Facility Uther Government Facility Other Gomunity Support Organization Other Community Support Organization
Public Safety Entity Public Safety Entity Other Government Facility Community College Health Provider/Facility Health Provider/Facility Health Provider/Facility Health Provider/Facility Health Provider/Facility Health Provider/Facility Other Government Facility Other Gommunity Support Organization Other Community Support Organization
Public Safety Entity Public Safety Entity Other Government Facility Community College Health Provider/Facility Health Provider/Facility Health Provider/Facility Health Provider/Facility Health Provider/Facility Uther Government Facility Other Gomunity Support Organization Other Community Support Organization
Public Safety Entity Other Government Facility Community College Health Provider/Facility Health Provider/Facility Health Provider/Facility Health Provider/Facility Health Provider/Facility Health Provider/Facility Health Provider/Facility Health Provider/Facility Other Government Facility Other Gommunity Support Organization Other Community Support Organization
Public Safety Entity Other Government Facility Community College Health Provider/Facility Health Provider/Facility Health Provider/Facility Health Provider/Facility Health Provider/Facility Public Housing Other Government Facility Other Gommunity Support Organization Other Community Support Organization
Public Safety Entity Other Government Facility Community College Health Provider/Facility Health Provider/Facility Health Provider/Facility Health Provider/Facility Health Provider/Facility Health Provider/Facility Health Provider/Facility Other Government Facility Other Gomunity Support Organization Other Community Support Organization
Public Safety Entity Other Government Facility Other Government Facility Community College Health Provider/Facility Health Provider/Facility Health Provider/Facility Health Provider/Facility Health Provider/Facility Health Provider/Facility Other Government Facility Other Gommunity Support Organization Other Community Support Organization
Public Safety Entity Public Safety Entity Other Government Facility Community College Health Provider/Facility Health Provider/Facility Health Provider/Facility Health Provider/Facility Health Provider/Facility Health Provider/Facility Health Provider/Facility Other Government Facility Other Gomunity Support Organization Other Community Support Organization Other Com
Public Safety Entity Other Government Facility Community College Health Provider/Facility Health Provider/Facility Health Provider/Facility Health Provider/Facility Health Provider/Facility Health Provider/Facility Health Provider/Facility Other Government Facility Other Gomunity Support Organization Other Community Support Organization
Public Safety Entity Other Government Facility Community College Health Provider/Facility Health Provider/Facility Health Provider/Facility Health Provider/Facility Health Provider/Facility Public Housing Other Government Facility Other Gomunity Support Organization Other Community Support Organization
Public Safety Entity Other Government Facility Other Government Facility Community College Health Provider/Facility Health Provider/Facility Health Provider/Facility Health Provider/Facility Health Provider/Facility Health Provider/Facility Other Government Facility Other Gomunity Support Organization Other Community Support Organizatio
Public Safety Entity Other Government Facility Community College Health Provider/Facility Health Provider/Facility Health Provider/Facility Health Provider/Facility Health Provider/Facility Health Provider/Facility Other Government Facility Other Gomunity Support Organization Other Community Support Organization Other
Public Safety Entity Other Government Facility Community College Health Provider/Facility Health Provider/Facility Other Government Facility Other Gomunity Support Organization Other Community Support Organiza
Public Safety Entity Other Government Facility Community College Health Provider/Facility Health Provider/Facility Health Provider/Facility Health Provider/Facility Health Provider/Facility Public Housing Other Government Facility Other Gomunity Support Organization Other Community Support Organization Other Co
Public Safety Entity Other Government Facility Community College Health Provider/Facility Health Provider/Facility Health Provider/Facility Health Provider/Facility Health Provider/Facility Health Provider/Facility Health Provider/Facility Health Provider/Facility Other Government Facility Other Gommunity Support Organization Other Community Support Orga
Public Safety Entity Other Government Facility Community College Health Provider/Facility Health Provider/Facility Health Provider/Facility Health Provider/Facility Health Provider/Facility Public Housing Other Government Facility Other Gomunity Support Organization Other Community Support Organization Other Co

Potential Client	26.7392333	-81.5059107	Hendry
Potential Client Potential Client	26.3253585	-80.9967339	Hendry
Potential Client	26.762237 26.762409	-81.430018 -81.442971	Hendry Hendry
Potential Client	26.774515	-81.443322	Hendry
Potential Client	26.7611	-81.428	Hendry
Potential Client	26.7535	-81.4513	Hendry
Potential Client	26.7571	-80.9336	Hendry
Potential Client	26.7419	-81.4386	Hendry
Potential Client	26.7609	-80.9381	Hendry
Potential Client	26.5447961	-81.4178542	Hendry
Potential Client	26.7496	-80.9267	Hendry
Potential Client	26.7665	-81.4388	Hendry
Potential Client	26.7575646	-80.9772875	Hendry
Potential Client	26.7587	-81.423	Hendry
Potential Client	26.7388	-80.9442	Hendry
Potential Client	26.5595179	-81.4361878	Hendry
Potential Client	26.7325	-80.9565	Hendry
Potential Client	26.3217476	-80.9967339	Hendry
Potential Client	26.7044	-81.2142	Hendry
Potential Client	26.7553	-80.9319	Hendry
Potential Client	26.7546	-80.9355	Hendry
Potential Client	26.7356	-80.9501	Hendry
Potential Client	26.6904	-81.0549	Hendry
Potential Client	26.747565	-81.390066	Hendry
Potential Client	26.7522414	-80.9351748	Hendry
Potential Client Potential Client	26.5369275 26.756995	-81.4040359 -81.4378739	Hendry Hendry
Potential Client	26.6370355	-81.0982883	Hendry
Potential Client	26.7389137	-81.2207596	Hendry
Potential Client	26.7531202	-80.9411755	Hendry
Potential Client	26.75394	-80.94058	Hendry
Potential Client	26.3087	-81.2503	Hendry
Potential Client	26.755471	-80.934501	Hendry
Potential Client	26.736876	-80.950456	Hendry
Potential Client	26.753651	-80.934521	Hendry
Potential Client	26.75241	-80.93528	Hendry
Potential Client	26.736729	-80.9435731	Hendry
Potential Client	26.751182	-80.94602	Hendry
Potential Client	26.76516	-81.437697	Hendry
Potential Client	26.3173032	-80.9881226	Hendry
Potential Client	26.7564533	-80.9283974	Hendry
Potential Client	26.7567312	-80.9422866	Hendry
Potential Client	26.7570089	-80.9283974	Hendry
Potential Client	26.7453427	-80.9311753	Hendry
Potential Client	26.7364542	-80.9503425	Hendry
Potential Client	26.7597878	-81.4409092	Hendry
Potential Client	26.765621	-81.4389648	Hendry
Potential Client	26.7661765	-81.4403537	Hendry
Potential Client	26.7475661	-81.440076	Hendry
Potential Client	26.7567325	-81.4517428	Hendry
Potential Client	26.765621	-81.4395203	Hendry
Potential Client	26.7547162	-80.9467076	Hendry
Determinel Clinet	26 7600000	04 4077007	line also
Potential Client	26.7608093	-81.4377227	Hendry
Potential Client	26.7244	-80.945	Hendry
Potential Client Potential Client	26.7244 1092 E Cowl	-80.945 bov Wav. Lat	Hendry Hendry
Potential Client Potential Client Potential Client	26.7244 1092 E Cowl	-80.945 bov Wav. Lat	Hendry Hendry
Potential Client Potential Client Potential Client Potential Client	26.7244 1092 E Cow 1140 Pratt B 1100 South	-80.945 boy Way, Lat lvd, LaBelle, Olympia Ave,	Hendry Hendry Hendry Hendry
Potential Client Potential Client Potential Client Potential Client Potential Client	26.7244 1092 E Cowl 1140 Pratt B 1100 South 301 S Gloria	-80.945 boy Way, Lat lvd, LaBelle, Dlympia Ave, St, Clewistor	Hendry Hendry Hendry Hendry Hendry
Potential Client Potential Client Potential Client Potential Client Potential Client Potential Client Potential Client	26.7244 1092 E Cowl 1140 Pratt B 1100 South 0 301 S Gloria 250 Broward	-80.945 boy Way, Lat lvd, LaBelle, Olympia Ave,	Hendry Hendry Hendry Hendry Hendry Hendry
Potential Client Potential Client Potential Client Potential Client Potential Client Potential Client Potential Client Potential Client	26.7244 1092 E Cowl 1140 Pratt B 1100 South 4 301 S Gloria 250 Broward 700 W Suga 25 E HICHP	-80.945 boy Way, Lak lvd, LaBelle, Olympia Ave, St, Clewistor Ave, LaBelle rland Hwy St , LaBelle	Hendry Hendry Hendry Hendry Hendry Hendry Hendry Hendry
Potential Client Potential Client Potential Client Potential Client Potential Client Potential Client Potential Client Potential Client	26.7244 1092 E Cowl 1140 Pratt B 1100 South 6 301 S Gloria 250 Broward 700 W Suga 25 E HICHP 27.5914229	-80.945 boy Way, Lak lvd, LaBelle, Olympia Ave, St, Clewistor Ave, LaBelle rland Hwy St LaBelle -81.5275757	Hendry Hendry Hendry Hendry Hendry Hendry Hendry Highlands
Potential Client Potential Client Potential Client Potential Client Potential Client Potential Client Potential Client Potential Client Potential Client	26.7244 1092 E Cowl 1140 Pratt B 1100 South 0 301 S Gloria 250 Broward 700 W Suga 25 E HICHP, 27.5914229 27.320161	-80.945 boy Way, Lat lvd, LaBelle, Olympia Ave, St, Clewistor Ave, LaBelle rland Hwy St , LaBelle -81.5275757 -81.370464	Hendry Hendry Hendry Hendry Hendry Hendry Hendry Highlands Highlands
Potential Client Potential Client Potential Client Potential Client Potential Client Potential Client Potential Client Potential Client Potential Client Potential Client	26.7244 1092 E Cowl 1140 Pratt B 1100 South ( 301 S Gloria 250 Broward 700 W Suga 25 E HICHP, 27.5914229 27.320161 27.538021	-80.945 boy Way, Lak Ivd, LaBelle, Dlympia Ave, St, Clewistoi Ave, LaBelle -81.527575 -81.370464 -81.50926	Hendry Hendry Hendry Hendry Hendry Hendry Hendry Highlands Highlands
Potential Client Potential Client	26.7244 1092 E Cowl 1140 Pratt B 1100 South 4 301 S Gloria 250 Broward 700 W Suga 25 E HICHP 27.5914229 27.320161 27.538021 27.1628282	-80.945 boy Way, Lat lvd, LaBelle, Olympia Ave, St, Clewistor Ave, LaBelle rland Hwy St LaBelle -81.5275757 -81.370464 -81.50926 -81.5425768	Hendry Hendry Hendry Hendry Hendry Hendry Hendry Highlands Highlands Highlands
Potential Client Potential Client	26.7244 1092 E Cowi 1140 Pratt B 1100 South ( 301 S Gloria 250 Broward 25 E HICHP 27.5914229 27.320161 27.538021 27.1628282 27.465871	-80.945 boy Way, Lat lvd, LaBelle, Olympia Ave, St, Clewistoi Ave, LaBelle -81.5275757 -81.370464 -81.50926 -81.5425768 -81.4320179	Hendry Hendry Hendry Hendry Hendry Hendry Hendry Highlands Highlands Highlands Highlands
Potential Client Potential Client	26.7244 1092 E Cowl 1140 Pratt B 301 S Gloria 250 Broward 700 W Suga 25 E HICHP 27.591429 27.320161 27.538021 27.665871 27.0847747	-80.945 boy Way, Lat lvd, LaBelle, Olympia Ave, St, Clewistoi Ave, LaBelle rland Hwy St LaBelle -81.527577 -81.370464 -81.50226 -81.5425768 -81.4320179 -81.3284057	Hendry Hendry Hendry Hendry Hendry Hendry Hendry Highlands Highlands Highlands Highlands Highlands
Potential Client Potential Client	26.7244 1092 E Cowi 1140 Pratt B 1100 South ( 301 S Gloria 250 Broward 700 W Suga 25 E HICHP, 27.5914229 27.320161 27.538021 27.1628282 27.465871 27.0847747 27.1831045	-80.945 boy Way, Lat lvd, LaBelle, Jlympia Ave, St, Clewisto Ave, LaBelle rland Hwy St LaBelle -81.527575 -81.370464 -81.50926 -81.425768 -81.4320179 -81.3284057 -81.3903512	Hendry Hendry Hendry Hendry Hendry Hendry Hendry Highlands Highlands Highlands Highlands Highlands Highlands
Potential Client Potential Client	26.7244 1092 E Cowi 1140 Pratt B 1100 South ( 301 S Gloria 250 Broward 700 W Suga 25 E HICHP, 27.5914229 27.330161 27.538021 27.1628282 27.465871 27.0847747 27.1831045 27.3533755	-80.945 boy Way, Lat lvd, LaBelle, Dlympia Ave, St, Clewistor Ave, LaBelle -81.5275757 -81.370464 -81.50926 -81.5425768 -81.4320179 -81.3284057 -81.303512 -81.4078511	Hendry Hendry Hendry Hendry Hendry Hendry Hendry Highlands Highlands Highlands Highlands Highlands Highlands Highlands
Potential Client Potential Client	26.7244 1092 E Cowi 1140 Pratt B 1100 South 301 S Gloria 250 Broward 700 W Suga 25 E HICHP 27.5914229 27.320161 27.1528282 27.465871 27.0847747 27.1831045 27.3533755 27.24588	-80.945 boy Way, Lat Wd, LaBelle, Dlympia Ave, St, Clewiston Ave, LaBelle -81.5275757 -81.370464 -81.50926 -81.5425768 -81.4320179 -81.3284057 -81.3903512 -81.4078511 -81.4128514	Hendry Hendry Hendry Hendry Hendry Hendry Hendry Highlands Highlands Highlands Highlands Highlands Highlands Highlands
Potential Client Potential Client	26.7244 1092 E Cowi 1140 Pratt B 1100 South 301 S Gloria 250 Broward 700 W Suga 25 E HICHP 27.320161 27.358021 27.1628282 27.465871 27.0847747 27.1831045 27.333755 27.24588 27.4557039	-80.945 boy Way, Lat Wd, LaBelle, Dlympia Ave, St, Clewiston Ave, LaBelle 481.5275757 -81.370446 -81.5425768 -81.4225768 -81.3284057 -81.3284057 -81.3290512 -81.3290512 -81.420514 -81.422614 -81.422016	Hendry Hendry Hendry Hendry Hendry Hendry Hendry Hendry Highlands Highlands Highlands Highlands Highlands Highlands Highlands Highlands
Potential Client Potential Client	26,7244 1092 E Cowi 1140 Prat B 1100 South 301 S Gloria 250 Broward 700 W Suga 25 E HICHP 27,53021 27,162282 27,465871 27,0847747 27,0847747 27,1831045 27,23533755 27,24588 27,3567039	-80.945 boy Way, Lat Wu, LaBelle, Dympia Ave, St, Clewistoi Ave, LaBelle rand Hwy St LaBelle *81.5275757 *81.320464 *81.59256 *81.5425768 *81.320157 *81.3284057 *81.3284057 *81.3284057 *81.3284057 *81.328214 *81.3422140 *81.3422140	Hendry Hendry Hendry Hendry Hendry Hendry Hendry Highlands Highlands Highlands Highlands Highlands Highlands Highlands
Potential Client Potential Client	26.7244 1092 E Cowi 1140 Pratt B 1100 South 301 S Gloria 250 Broward 700 W Suga 25 E HICHP 27.320161 27.358021 27.1628282 27.465871 27.0847747 27.1831045 27.333755 27.24588 27.4557039	-80.945 boy Way, Lat Wd, LaBelle, Dlympia Ave, St, Clewiston Ave, LaBelle 481.5275757 -81.370446 -81.5425768 -81.4225768 -81.3284057 -81.3284057 -81.3290512 -81.3290512 -81.420514 -81.422614 -81.422016	Hendry Hendry Hendry Hendry Hendry Hendry Hendry Hendry Highlands Highlands Highlands Highlands Highlands Highlands Highlands Highlands
Potential Client Potential Client	26,7244 1092 E Cowi 1140 Prat B 1100 South 301 S Gloria 250 Browad 250 Browad 255 BridCHP 27,591429 27,320161 27,1628282 27,465871 27,1628282 27,465871 27,1831045 27,383755 27,245488 27,4567039 27,3544867 27,239214	-80.945 boy Way, Lat Wd, LaBelle, Dympia Ave, Tabelle, Ave, LaBelle -81.527575 -81.370464 -81.527576 -81.5425768 -81.4320179 -81.328037 -81.328037 -81.328037 -81.428514 -81.428514 -81.428514 -81.428514 -81.428514 -81.345026	Hendry Hendry Hendry Hendry Hendry Hendry Hendry Hendry Highlands Highlands Highlands Highlands Highlands Highlands Highlands Highlands Highlands Highlands
Potential Client Potential Client	26,7244 1092 E Cowi 1140 Prat B 1100 South 1 301 S Gloria 250 Broward 700 W Suga 25 E HICHP, 77,534021 27,33021 27,45873 27,45873 27,45874 27,33375 27,24588 27,45973 27,45987 27,2592134 27,45273	-80.945 boy Way, Lat Wd, LaBelle, Dympia Ave, St, Clewiston Ave, LaBelle ells275757 -81.370464 -81.502757 -81.320179 -81.5425768 -81.4320179 -81.5425768 -81.4320179 -81.5425768 -81.432016 -81.482405 -81.342016 -81.442416 -81.3482548 -81.51881309	Hendry Hendry Hendry Hendry Hendry Hendry Hendry Hendry Highlands Highlands Highlands Highlands Highlands Highlands Highlands Highlands Highlands Highlands Highlands Highlands
Potential Client Potential Client	26,7244 1002 E Cowi 1140 Pratt B 1100 South 301 S Gloia 250 Broward 700 W Suga 25 E HICHP 27,591429 27,320161 27,338021 27,458703 27,458703 27,458703 27,2458703 27,2458703 27,2458703 27,2458703 27,2458703 27,455703 27,45703 27,55703 27	-80.945 boy Way, Lat lvd, LaBelle, Dympia Ave, St, Clewiston Ave, LaBelle 481.5275757 481.370464 -81.370464 -81.370464 -81.370464 -81.3284057 -81.3284057 -81.3284057 -81.3284057 -81.342016 -81.482416 -81.482416 -81.4842416 -81.3836286 -81.4842416 -81.383986 -81.4842457 -81.333986 -81.4842457 -81.584257 -81.58457 -81.58457 -81.58457 -81.584577 -81.594577 -81.594577 -81.594577 -81.594577 -81.594577 -81.59	Hendry Hendry Hendry Hendry Hendry Hendry Hendry Hendry Highlands Highlands Highlands Highlands Highlands Highlands Highlands Highlands Highlands Highlands Highlands Highlands Highlands Highlands Highlands Highlands Highlands Highlands Highlands
Potential Client Potential Client	26,7244 1092 E Cowi 1140 Pratts B 1100 South 1 301 S Gloia 250 Broward 700 W Suga 25 E HICHP, 27,320161 27,338021 27,468271 27,162822 27,465871 27,162822 27,4567039 27,32044667 27,239214 27,239214 27,239214 27,239214 27,4357039 27,4357039 27,4357039 27,4357039 27,4357039 27,4357039 27,4357039 27,435703 27,445703 27	-80.945 boy Way, Lat lvd, LaBelle St, Clewisto K, Clewisto LaBelle 81.527575 81.37046 -81.527575 81.37046 -81.525756 -81.5425768 -81.5425768 -81.5425768 -81.5425768 -81.342016 -81.442416 -81.3424266 -81.5181309 -81.333986 -81.3434759 -81.434957	Hendry Hendry Hendry Hendry Hendry Hendry Hendry Hendry Highlands
Potential Client Potential Client	26,7244 1002 E Cowi 1140 Pratt B 1100 South 1 301 S Gloia 250 Broward 700 W Suga 25 E HICHP 27,531422 27,4545871 27,1628282 27,465703 27,24588 27,3637457 27,24588 27,36346703 27,24588 27,365703 27,24588 27,365703 27,3624867 27,353785 27,3624867 27,353785 27,45578 27,4578	-80.945 ooy Way, Lat lvd, LaBelle, Dympia Ave, St, Clewisto Ave, LaBelle -81.527537 -81.370464 -81.502763 -81.542768 -81.542768 -81.328037 -81.328037 -81.328037 -81.328037 -81.328037 -81.328037 -81.328037 -81.328037 -81.328037 -81.328037 -81.328037 -81.328037 -81.328037 -81.328037 -81.482446 -81.441769 -81.482446 -81.441769	Hendry Hendry Hendry Hendry Hendry Hendry Hendry Hendry Highlands
Potential Client Potential Client	26,7244 1092 E Cowi 1140 Pratts B 1000 South 301 S Gloia 250 Broward 700 W Suga 25 E HICHP, 27,534021 27,320161 27,38021 27,162822 27,465871 27,162822 27,465703 27,245870 27,2392134 27,2392134 27,2392134 27,43508 27,44508 27,44508 27,44508 27,44508 27,44508 27,44508 27,44508 27,44508 27,44508 27,455	-80.945 ooy Way, Labelle, Dympia Ave, St, Clewisto LaBelle *81.527575 *81.370464 *81.50926 *81.3420179 *81.32446 *81.3420179 *81.3420179 *81.3420179 *81.3420179 *81.3420179 *81.342016	Hendry Hendry Hendry Hendry Hendry Hendry Hendry Hendry Highlands
Potential Client Potential Client	26,7244 1092 E Cowi 1140 Pratts B 1100 South 1 301 S Gloria 250 Broward 700 W Suga 25 E HICHP, 27,320161 27,338021 27,1628282 27,456703 27,333755 27,353755 27,353755 27,3521429 27,35244867 27,3537457 27,352142 27,352142 27,352142 27,352142 27,352142 27,352142 27,352142 27,35578 27,35787 27,357878 27,357878 27,3578778 27,3578778 27,3578778 27,3578778 27,3578778 27,3578778 27,35777778 27,35778 27,35778778 27,35778 2	-80.945 boy Way, Lak lod, LaBelle, St, Clewiston K, Clewiston K, Clewiston Hand Hwy St LaBelle =81.527575 =81.370464 -81.50926 =81.4520768 =81.4520768 =81.452078511 =81.4320179 =81.3280457 =81.342045 =81.432045 =81.3430456 =81.3430456 =81.444465 =81.44466 =81.44466 =81.444466 =81.444765 =81.443457 =81.443765 =81.443457 =81.443765 =81.443457 =81.443765 =81.445765 =81.445765 =81.445765 =81.445765 =81.4457655 =81.44576555555555555555555555	Hendry Hendry Hendry Hendry Hendry Hendry Hendry Hendry Highlands
Potential Client Potential Client	26,7244 1002 E Cowit 1140 Pratt B 1100 South 301 S Gloia 250 Broward 700 W Suga 25 E HICHP 27,591429 27,320161 27,338021 27,162282 27,465871 27,162282 27,465703 27,2458105 27,2458105 27,2458105 27,2458105 27,2458105 27,2458105 27,2458105 27,2458105 27,2458105 27,2458105 27,2458105 27,2458105 27,2458105 27,2458105 27,2458105 27,2458105 27,2458105 27,259105 27,25910	-80.945 ooy Way, Labelle, Joympia Ave, St, Clewisto K, Clewisto Hand Hwy St, LaBelle -81.527577 -81.32046 -81.5227577 -81.320467 -81.5227577 -81.320467 -81.522757 -81.320407 -81.323047 -81.323047 -81.323047 -81.323045 -81.428244 -81.33396 -81.442445 -81.342464 -81.442457 -81.462446 -81.44246 -81.4446 -81.4446 -81.4	Hendry Hendry Hendry Hendry Hendry Hendry Hendry Highlands
Potential Client Potential Client	26,7244 1092 E Cowi 1140 Pratts B 1100 South 1 301 S Gloia 250 Broward 700 W Suga 25 E HICHP, 27,5314229 27,456731 27,162822 27,456739 27,162822 27,456739 27,152426 27,239214 27,628225 27,239214 27,45573927,555735 27,555757 27,555757 27,555757 27,555757 27,555757 27,555757 27,555757 27,555757 27,555757 27,555757 27,555757 27,555757 27,555757 27,555757 27,555757 27,555757 27,555757 27,5557577 27,5557577 27,555757777777777	-80.945 boy Way, Labelle, Olympia Ave, St, Clewisto LaBelle 48.1527575 48.1370464 -81.5926 48.1320464 -81.5926 48.1320464 -81.59276 48.132046 -81.5425768 -81.3420179 -81.342016 -81.442416 -81.442416 -81.343206 -81.432019 -81.343966 -81.4342019 -81.434951 -81.434951 -81.434952 -81.434792 -81.43019 -81.434792 -81.43019 -81.434792 -81.514818	Hendry Hendry Hendry Hendry Hendry Hendry Hendry Hendry Highlands
Potential Client Potential Client	26,7244 1002 E Cowi 1140 Pratt B 1100 South 301 S Gloia 250 Encovard 700 W Suga 25 E HICHP 27,531429 27,320161 27,538021 27,465871 27,1628282 27,4657039 27,245870 27,245870 27,245870 27,245870 27,245870 27,245870 27,245870 27,245870 27,245870 27,245870 27,245870 27,245870 27,2588100 27,2588100 27,2588100000000000000000000000000000000000	-80.945 ooy Way, Lat lvd, LaBelle, Dympia Ave, St, Clewisto Rad Hwy St, Clewisto Rad Hwy St, LaBelle -81.527587, -81.320464 -81.5227587, -81.328057 -81.328057 -81.328057 -81.328057 -81.328057 -81.428244 -81.342016 -81.428244 -81.342016 -81.432446 -81.434246 -81.434245 -81.432446 -81.434257 -81.43246 -81.444759 -81.43246 -81.444759 -81.43246 -81.444759 -81.43246 -81.444759 -81.43246 -81.444759 -81.43246 -81.444759 -81.43246 -81.444759 -81.43246 -81.4326	Hendry Hendry Hendry Hendry Hendry Hendry Hendry Highlands
Potential Client Potential Client	26,7244 1092 E Cowi 1140 Pratts B 1000 South 301 S Gloia 250 Broward 700 W Suga 25 E HICHP, 27,5914229 27,362462 27,362462 27,362462 27,362467 27,353375 27,24588 27,4567039 27,362467 27,2392134 27,359213 27,45508 27,455	-80.945 ooy Way, Labelle loop, Way, Labelle Val, Labelle St, Clewisto Labelle 41.527575 41.370464 -81.50926 431.5425768 -81.5425768 -81.5425768 -81.5425768 -81.5425768 -81.4320179 -81.3284057 -81.3284057 -81.342016 -81.44247 -81.342966 -81.44247 -81.34246 -81.44247 -81.44244 -81.34246 -81.44247 -81.46248 -81.46245 -81.46248	Hendry Hendry Hendry Hendry Hendry Hendry Hendry Hendry Hendry Highlands
Potential Client Potential Client	26,7244 1002 E Cowi 1140 Pratt B 1100 South 1 301 S Gloia 250 Broward 700 W Suga 25 E HICHP 27,33021 27,35142 27,45872 27,45872 27,45872 27,45873 27,45873 27,45876 27,35375 27,45876 27,35375 27,45876 27,45577 27,55762 27,55762 27,55762 27,55762 27,55752 27,45766 27,55752 27,45766 27,55752 27,45767 27,55752 2	-80.945 ooy Way, Lat lvd, LaBelle, Dympia Ave, St, Clewisto Ave, LaBelle -81.527537 -81.370464 -81.502763 -81.542768 -81.422019 -81.542768 -81.328037 -81.328037 -81.328037 -81.328037 -81.328037 -81.342016 -81.428514 -81.428514 -81.441769 -81.482446 -81.441769 -81.482446 -81.441769 -81.482446 -81.4824578 -81.482578 -81	Hendry Hendry Hendry Hendry Hendry Hendry Hendry Hendry Highlands
Potential Client Potential Client	26,7244 1002 E Cowit 1140 Pratt B 1100 South 301 S Gloia 250 Broward 700 W Suga 25 E HICHP 27,5914229 27,320141 27,338021 27,162282 27,465703 27,162828 27,4567039 27,1831045 27,354767 27,245821 27,454767 27,245810 27,3548508 27,455703 27,3548508 27,455703 27,3583861 27,45712 27,589382 27,45705 27,25983861 27,47512 27,59752 27,45925 27	-80.945 ooy Way, Labelle lvd, LaBelle Val, LaBelle 481.52757 481.52757 481.52757 481.52757 481.52757 481.52757 481.522757 481.522757 481.522757 481.522756 481.522756 481.522756 481.522756 481.522756 481.5227577 481.5227577 481.5227577 481.5227577 481.5227577 481.5227577 481.5227577 481.5227577 481.5227577 481.52275777 481.52275777 481.52275777 481.52275777 481.522757777 481.522757777 481.522757777 481.522757777 481.52275777777 481.52275777777777777777777777777777777777	Hendry Hendry Hendry Hendry Hendry Hendry Hendry Hendry Hendry Highlands
Potential Client Potential Client	26,7244 1092 E Cowi 1140 Pratts B 1100 South 1 301 S Gloia 250 Broward 700 W Suga 25 E HICHP, 27,5314229 27,320161 27,33021 27,162822 27,4567039 27,162822 27,4567039 27,320161 27,333175 27,4567039 27,359134 27,4567039 27,359134 27,4567039 27,359134 27,4567039 27,359134 27,4567039 27,359134 27,457039 27,558132 27,47772 27,558132 27,47762 27,559132 27,47762 27,559132 27,55939 27,55939	-80.945 boy Way, Labelle ooy Way, Labelle Vol, Labelle XS, Clewisto Labelle 48.1527575 48.1370464 -81.59266 48.13420179 48.1320464 -81.59276 48.1320464 -81.59276 48.1320478511 48.1342016 48.1432016 48.1432016 48.1432016 48.1432016 48.1432016 48.1432016 48.1432016 48.1434759 -81.439792 -81.4301014 48.143578 -81.44578 -81.44578 -81.44578 -81.44578 -81.44578 -81.44578 -81.44578 -81.45578 -81.45578 -81.45578 -81.45578 -81.45578 -81.45578 -81.45578 -81.45578 -81.45578 -81.45578 -81.4557	Hendry Hendry Hendry Hendry Hendry Hendry Hendry Hendry Highlands
Potential Client Potential Client	26,7244 1002 E Cowit 1140 Pratt B 1100 South 301 S Gloia 250 Broward 700 W Suga 25 E HICHP 27,5914229 27,320141 27,338021 27,162282 27,465703 27,162828 27,4567039 27,1831045 27,354767 27,245821 27,454767 27,245810 27,3548508 27,455703 27,3548508 27,455703 27,3583861 27,45712 27,589382 27,45705 27,25983861 27,47512 27,59752 27,45925 27	-80.945 ooy Way, Labelle lvd, LaBelle Val, LaBelle 481.52757 481.52757 481.52757 481.52757 481.52757 481.52757 481.522757 481.522757 481.522757 481.522756 481.522756 481.522756 481.522756 481.522756 481.5227577 481.5227577 481.5227577 481.5227577 481.5227577 481.5227577 481.5227577 481.5227577 481.5227577 481.52275777 481.52275777 481.52275777 481.52275777 481.522757777 481.522757777 481.522757777 481.522757777 481.52275777777 481.52275777777777777777777777777777777777	Hendry Hendry Hendry Hendry Hendry Hendry Hendry Hendry Highlands
Potential Client Potential Client	26,7244 1002 E Cowi 1140 Pratt B 1100 South 301 S Gloia 250 Broward 700 W Suga 25 E HICHP 27,5914229 27,320161 27,338021 27,1622822 27,465871 27,1623820 27,4557039 27,1632810 27,345578 27,4557039 27,3454850 27,4557039 27,3454850 27,455703 27,454502 27,454512 27,454512 27,454512 27,454512 27,457412 27,558632 27,457451 27,45939 27,55863 27,45939 27,55863 27,55863	-80.945 ooy Way, Lat lvd, LaBelle, Dympia Ave, St, Clewisto Rad Mark, LaBelle -81.527557 -81.370464 -81.502756 -81.542756 -81.542756 -81.542756 -81.328077 -81.3903512 -81.428241 -81.342019 -81.342019 -81.342019 -81.342016 -81.34201	Hendry Hendry Hendry Hendry Hendry Hendry Hendry Highlands
Potential Client Potential Client	26,7244 1092 E Cowi 1140 Pratts B 1100 South 1 301 S Gloia 250 Broward 700 W Suga 25 E HICHP, 27,5914229 27,465871 27,465871 27,465872 27,4657039 27,320161 27,23214 27,4567039 27,3244867 27,232914 27,232914 27,4567039 27,3454867 27,4567039 27,3454867 27,4567039 27,34574 27,457032 27,456703 27,457032 27,457032 27,457032 27,457032 27,457032 27,457032 27,457032 27,457032 27,457032 27,471412 27,57515 27,5755 27,5755 27,5755	-80.945 ooy Way, Lat lvd, LaBelle, Dympia Ave, St, Clewisto K, Clewisto Hand Hwy St LaBelle 41.527575 41.370464 -81.50926 431.5425768 -81.5425768 -81.5425768 -81.5425768 -81.4320179 -81.320467 -81.320478 -81.342046 -81.542176 -81.442416 -81.343568 -81.442457 -81.46244 -81.343578 -81.46245 -81.543148 -81.463578 -81.46245 -81.463578 -81.4635	Hendry Hendry Hendry Hendry Hendry Hendry Hendry Hendry Hendry Highlands
Potential Client Potential Client	26,7244 1002 E Cowi 1140 Pratt B 1100 South 1 301 S Gloia 250 Broward 700 W Suga 25 E HICHP 27,531021 27,33021 27,1622822 27,465871 27,162282 27,465703 27,24588 27,4567039 27,24588 27,4567039 27,24588 27,4567039 27,3634867 27,353145 27,45578 27,45578 27,45578 27,45578 27,45578 27,45578 27,45785 27,45785 27,45785 27,45785 27,45785 27,45785 27,45785 27,45785 27,45785 27,45785 27,45785 27,45785 27,55939 27,5593 27,55812 27,55	-80.945 ooy Way, Lat lvd, LaBelle, Dympia Ave, St, Clewisto Ave, LaBelle -81.527537 -81.370464 -81.502763 -81.542768 -81.4220179 -81.5282767 -81.328037 -81.328037 -81.328037 -81.328037 -81.328037 -81.328037 -81.328037 -81.328037 -81.428514 -81.428514 -81.428514 -81.428514 -81.4441769 -81.482446 -81.46246 -81.441769 -81.482457 -81.482578 -81.482578 -81.482578 -81.482578 -81.482578 -81.482585 -81.5033 -81.5033 -81.5033 -81.4944 -81.443578 -81.482578	Hendry Hendry Hendry Hendry Hendry Hendry Hendry Hendry Hendry Highlands
Potential Client Potential Client	26,7244 1002 E Cowid 1140 Pratt B 1100 South 301 S Gloia 250 Broward 700 W Suga 25 E HICHP 27,591429 27,320161 27,338021 27,162282 27,465871 27,162282 27,465703 27,1831045 27,35345 27,455703 27,2458508 27,455703 27,455808 27,455703 27,455808 27,455703 27,45712 27,558381 27,47512 27,558381 27,47512 27,55933 27,5593 27	-80.945 ooy Way, Labelle lvd, LaBelle Val, LaBelle St, Clewisto LaBelle -81.527557 -81.370464 -81.502765 -81.527565 -81.5227567 -81.5227567 -81.5227567 -81.5227567 -81.5227567 -81.5227567 -81.5227567 -81.522756 -81.522756 -81.522756 -81.522756 -81.522756 -81.522756 -81.522756 -81.522756 -81.522756 -81.522756 -81.522756 -81.522756 -81.522756 -81.522756 -81.522756 -81.522756 -81.522756 -81.522757 -81.62575 -81.6257	Hendry Hendry Hendry Hendry Hendry Hendry Hendry Highlands
Potential Client Potential Client	26,7244 1092 E Cowi 1140 Pratts B 1100 South 1 301 S Gloia 250 Broward 700 W Suga 25 E HICHP, 27,5914229 27,320161 27,33021 27,4567039 27,4567039 27,362488 27,4567039 27,362488 27,4567039 27,362488 27,4567039 27,359142 27,455703 27,4567039 27,359132 27,4567039 27,4567039 27,4567039 27,4574704 27,4574704 27,4574704 27,4574704 27,4574704 27,4574704 27,4574704 27,4574704 27,4574704 27,4574704 27,4574704 27,4574704 27,4574704 27,55741 27,5574 27,5574 27,5574 27,557411 27,57741 27,577411 27,57741 27,577411 27,57741 27,57741	-80.945 oo; Way, Lai Vod, LaBelle, St, Clewisto, K, Clewi	Hendry Hendry Hendry Hendry Hendry Hendry Hendry Hendry Hendry Highlands
Potential Client Potential Client	26,7244 1002 E Cowi 1140 Prat B 1100 South 301 S Gloid 250 Broward 700 W Suga 25 E HCHP 27,5914229 27,320161 27,33021 27,1628202 27,465871 27,1632802 27,4567039 27,245870 27,345470 27,345470 27,345470 27,345470 27,345450 27,345450 27,45570 27,357812 27,457412 27,59134 27,457412 27,59534 27,59534 27,59534 27,59534 27,59534 27,59534 27,59534	-80.945 ooy Way, Lat lvd, LaBelle, Dympia Ave, St, Clewisto Hand Hwy St, LaBelle *81.527557 *81.370464 *81.5275757 *81.320464 *81.5427568 *81.4220179 *81.328057 *81.328057 *81.328057 *81.328057 *81.328057 *81.328057 *81.333966 *81.442457 *81.342056 *81.442457 *81.46245 *81.46245 *81.46245 *81.46245 *81.46245 *81.46245 *81.46245 *81.46255 *81.50255 *81.50255 *81.50255 *81.50255 *81.50255	Hendry Hendry Hendry Hendry Hendry Hendry Hendry Highlands
Potential Client Potential Client	26,7244 1092 E Cowi 1140 Prat B 1100 South 300 S Gloia 250 Broward 700 W Suga 25 E HICHP, 27,5914229 27,30216 27,30212 27,08272 27,48570 27,162282 27,465701 27,162282 27,465701 27,2182105 27,2392134 27,4567039 27,2392134 27,4567039 27,2392134 27,4567039 27,2392134 27,4567039 27,2392134 27,4567039 27,259312 27,259312 27,259312 27,259312 27,259312 27,259312 27,59512 27,59312 27,59512 27,59313 27,55812 27,55912 27,59	-80.945 ooy Way, Lat lvd, LaBelle, Dympia Ave, St, Clewisto LaBelle *81.527575 *81.370464 *81.59276 *81.320464 *81.59276 *81.3420479 *81.32420 *81.3420179 *81.3420179 *81.3420179 *81.3420179 *81.3420179 *81.3420179 *81.3420179 *81.342016 *81.	Hendry Hendry Hendry Hendry Hendry Hendry Hendry Hendry Hendry Highlands
Potential Client Potential Client	26,7244 1002 E Cowi 1140 Pratt B 1100 South 1 301 S Gloida 250 Eroward 700 W Suga 25 E HICHP 27,531021 27,538021 27,1628222 27,465871 27,1628222 27,46571 27,1628222 27,4567039 27,2458578 27,4567039 27,2458578 27,4567039 27,2458578 27,4567039 27,2458578 27,4567039 27,258612 27,457612 27,457612 27,58913 27,476312 27,58913 27,476312 27,58913 27,476312 27,58923 27,476312 27,58923 27,476312 27,58923 27,58752 27,59759 27,5983 27,59534 27,59534 27,59534 27,59554 27,59554 27,59554 27,59554 27,59554	-80.945 ooy Way, Lat lvd, LaBelle, Dympia Ave, St, Clewisto 48, 2000 - 2000 - 2000 - 81.5275757 - 81.370464 - 81.502765 - 81.542768 - 81.542768 - 81.542768 - 81.542768 - 81.542768 - 81.542768 - 81.542768 - 81.542768 - 81.342017 - 81.328075 - 81.328075 - 81.328075 - 81.342016 - 81.44244 - 81.342016 - 81.44245 - 81.48245 - 81.48245 - 81.48245 - 81.48245 - 81.48245 - 81.48245 - 81.48245 - 81.48255 - 81.5933 - 81.48245 - 81.48245 - 81.48245 - 81.48245 - 81.48245 - 81.48245 - 81.48245 - 81.48245 - 81.48245 - 81.4825 - 81.48245 - 81.4825 - 81.48245 - 81.4825 - 81.48245 - 81.4825 - 81.4	Hendry Hendry Hendry Hendry Hendry Hendry Hendry Hendry Hendry Highlands
Potential Client Potential Client	26,7244 1002 E Cowid 1026 C Sowid 1140 Pratt B 1100 South 301 S Gloia 250 Eroward 77,00 W Suga 25 E HICHP 27,591429 27,320141 27,320142 27,433021 27,162282 27,465703 27,162282 27,465703 27,245820 27,245703 27,245820 27,245703 27,245820 27,25821 27,358281 27,45752 27,25828 27,45752 27,58282 27,59752	-80.945 ooy Way, Lat lvd, LaBelle, Val, LaBelle, st, Clewisto, LaBelle, st, Clewisto, st, Clewisto,	Hendry Hendry Hendry Hendry Hendry Hendry Hendry Highlands
Potential Client Potential Client	26,7244 1002 E Cowi 1140 Pratt B 1100 South 1 301 S Gloia 250 Broward 700 W Suga 25 E HICHP 27,591422 27,4583021 27,1622822 27,465871 27,1622822 27,465703 27,24588 27,4567039 27,24588 27,4567039 27,24588 27,4567039 27,24588 27,4567039 27,3634867 27,452868 27,45578 27,452868 27,456703 27,452868 27,456703 27,452868 27,456703 27,45286 27,456703 27,45286 27,45750 27,45286 27,55751 27,55931 27,5155 27,5051 27,51555 27,5155 27,51555 27,51555 27,515	-80.945 ooy Way, Lat lvd, LaBelle, Dympia Ave, St, Clewistor 48, LaBelle -81.527537 -81.370464 -81.50275 -81.527 -81.370464 -81.50275 -81.527537 -81.328057 -81.328057 -81.328057 -81.328057 -81.328057 -81.328057 -81.328057 -81.428514 -81.428514 -81.428514 -81.428514 -81.428514 -81.428514 -81.428514 -81.428514 -81.428514 -81.428578 -81.42857	Hendry Hendry Hendry Hendry Hendry Hendry Hendry Hendry Hendry Highlands
Potential Client Potential Client	26,7244 1002 E Cowi 1140 Pratt B 1100 South 300 S Gloid 250 Broward 700 W Suga 25 E HICHP 27,591429 27,320161 27,33021 27,162282 27,465703 27,162382 27,455703 27,24587 27,245870 27,245870 27,245870 27,245870 27,345870 27,345870 27,345870 27,345870 27,345870 27,345870 27,345870 27,345870 27,345870 27,345870 27,345870 27,345870 27,345870 27,345870 27,345870 27,345870 27,345870 27,345870 27,35987 27,345870 27,35987 27,359872 27,3598 27,3598 27,3598 27,3598 27,3598 27,3598 27,3598 27,3598 27,3598 27,3598 27,3598 27,3598 27,3598 27,3598 27,3598 27,3598 27,3598 27,5594 27,5594 27,5599 27,5	-80.945 ooy Way, Lab loy May, Lab St, Clewisto X, Clewisto X, Labelle -81.527557 -81.370464 -81.502765 -81.542768 -81.4220179 -81.542768 -81.4220179 -81.542768 -81.4220179 -81.328077 -81.3903512 -81.422814 -81.3420179 -81.328077 -81.3903512 -81.422814 -81.342016 -81.428245 -81.428245 -81.428246 -81.42846 -81.43457 -81.46246	Hendry Hendry Hendry Hendry Hendry Hendry Hendry Highlands
Potential Client Potential Client	26,7244 1092 E Cawi 1140 Pratts B 1001 Soluth 1 301 S Gloia 250 Broward 700 W Suga 25 E HICHP, 27,5914229 27,36246 27,353021 27,162822 27,465701 27,162822 27,465701 27,15282105 27,245810 27,245810 27,245810 27,245810 27,25812 27,45812 27,45812 27,45812 27,45812 27,45812 27,45812 27,45812 27,45812 27,45812 27,45812 27,45812 27,45812 27,45812 27,45812 27,45812 27,45812 27,5595 27,5595 2	-80.945 ooy Way, Lat lvd, LaBelle, Olympia Ave, St, Clewisto LaBelle 41.527575 41.370464 -81.50926 41.5425768 -81.5425768 -81.5425768 -81.5425768 -81.5425768 -81.5425768 -81.342045 -81.342045 -81.34295 -81.34295 -81.42251 -81.4251 -81.4551 -81.4551 -81.4551	Hendry Hendry Hendry Hendry Hendry Hendry Hendry Hendry Hendry Hendry Highlands
Potential Client Potential Client	26,7244 1002 E Cowi 1140 Pratt B 1100 South 1 301 S Gloids 250 Broward 700 W Suga 25 E HICHP 27,53422 27,456321 27,456321 27,456321 27,456321 27,456321 27,456321 27,456321 27,45532 27,45532 27,45532 27,45532 27,45532 27,45532 27,45532 27,45532 27,45532 27,45532 27,45532 27,45532 27,45532 27,45532 27,45532 27,55534 27,55544 27	-80.945 ooy Way, Lat lvd, LaBelle, Jympia Ave, St, Clewisto Ave, LaBelle -81.5275.57 -81.370464 -81.50275.67 -81.320464 -81.52275.57 -81.328057 -81.328057 -81.328057 -81.328057 -81.328057 -81.328057 -81.328057 -81.328057 -81.328057 -81.328057 -81.333966 -81.442457 -81.48244 -81.34215 -81.48244 -81.48255 -81.6325 -81.6425 -81.6455 -81.6455 -81.6455 -81.6455 -81.6455 -81.6455 -81.6455 -81.6455 -81.	Hendry Hendry Hendry Hendry Hendry Hendry Hendry Hendry Highlands
Potential Client Potential Client	26,7244 1002 E Cowit 1002 E Cowit 1140 Pratt B 1100 South 301 S Gloia 250 Broward 700 W Suga 25 E HCHP 27,5914229 27,320141 27,320427 27,1628222 27,465701 27,1628222 27,465701 27,1628222 27,465701 27,2392134 27,455702 27,2392134 27,455702 27,239312 27,455702 27,239312 27,457452 27,457052 27,457052 27,457052 27,457052 27,55812 27,55914	-80.945 ooy Way, Lat lvd, LaBelle, Dympia Ave, St, Clewisto LaBelle *81.52757 *81.370464 *81.50926 *81.542768 *81.3420179 *81.324046 *81.5425768 *81.43221 *81.43251 *81.532551 *81.53251 *81.532551 *8	Hendry Hendry Hendry Hendry Hendry Hendry Hendry Hendry Hendry Highlands
Potential Client Potential Client	26,7244 1002 E Cowi 1140 Pratt B 1100 South 1 301 S Gloids 250 Broward 700 W Suga 25 E HICHP 27,53422 27,456321 27,456321 27,456321 27,456321 27,456321 27,456321 27,456321 27,45532 27,45532 27,45532 27,45532 27,45532 27,45532 27,45532 27,45532 27,45532 27,45532 27,45532 27,45532 27,45532 27,45532 27,45532 27,55534 27,55544 27	-80.945 ooy Way, Lat lvd, LaBelle, Jympia Ave, St, Clewisto Ave, LaBelle -81.5275.57 -81.370464 -81.50275.67 -81.320464 -81.52275.57 -81.328057 -81.328057 -81.328057 -81.328057 -81.328057 -81.328057 -81.328057 -81.328057 -81.328057 -81.328057 -81.333966 -81.442457 -81.48244 -81.34215 -81.48244 -81.48255 -81.6325 -81.6425 -81.6455 -81.6455 -81.6455 -81.6455 -81.6455 -81.6455 -81.6455 -81.6455 -81.	Hendry Hendry Hendry Hendry Hendry Hendry Hendry Hendry Highlands

Critical	Facilities

Independent Baptist Church	Church
Lake Placid Seventh Day Adventist Church	Church
Living Waters Church of God	Church
Memorial United Methodist Church	Church Church
Mount Olive African Methodist Episcopal Church New Grace Temple Church of God by Faith	Church
New Life Assembly Church	Church
Our Lady of Grace Catholic Church	Church
Pentecostal Holiness Church	Church
Resurrection Lutheran Church Ridge Area International Seventh Day Adventist Church	Church Church
Saint Mark Baptist Church	Church
Sanctuary Church of God	Church
Seventh Day Adventist Spanish Church	Church
Shiloh Apostolic Church	Church
Shiloh Missionary Baptist Church Sunnyland Church	Church
Union Congregational Church	Church
Walker Memorial Seventh Day Adventist Church	Church
Zion Temple Holiness Church	Church
South Florida Community College	College
Highlands County Criminal Court Division Avon Park Fire Department	Court Fire
Lake Placid Fire Department	Fire
Leisure Lakes Volunteer Fire Department	Fire
Leisure Lakes Volunteer Fire Department	Fire
Lorida Volunteer Fire Department Station 25	Fire
Sebring Fire Department Florida Alcoholism Treatment Center	Fire Hospital
Florida Hospital Heartland Medical Center	Hospital
Highlands Regional Medical Center	Hospital
Walker Memorial Hospital	Hospital
Avon Park Public Library	Library
Sebring Public Library Avon Park Auxiliary Airfield	Library Military
Avon Park Auxiliary Airfield Childrens Museum of the Highlands	Multary Museum
City of Avon Park Depot Museum	Museum
Sebring - Ridge Museum	Museum
Florida Highway Patrol Station	Patrol
Avon Park Police Department Florida Department of Law Enforcement Sebring Field Office	Police Police
Lake Placid Police Department	Police
Sebring Police Department	Police
Avon Park Post Office	Post Office
Lake Placid Post Office	Post Office
Sebring Post Offce	Post Office School
American Heritage Private School of Highlands County Avon Elementary School	School
Avon Park Christian Academy	School
Avon Park Middle School	School
Faith Lutheran School	School
Fred Wild Elementary School	School
Highlands County Achievement Center Hopewell Elementary School	School School
Interlake Academy	School
Lake Placid Elementary School	School
Lake Placid Middle School	School
Lake Placid Senior High School	School
Morning Star Christian School New Prospect Private School	School School
Sebring Christian School	School
Sebring High School	School
Sebring Middle School	School
Sunnyland School	School
West Memorial Junior Academy	School School
Woodlawn Elementary School Highlands County Sheriff's Office	Sheriff
Highlands County Sheriff's Office	Sheriff
Highlands County Sheriff's Office Jail	Sheriff
Lake Placid Library	Library
Highlands County Health Dept	Health Provider/Facility
Kenilworth Care & Rehab Palms of Sebring	Health Provider/Facility Health Provider/Facility
Oaks at Avon	Health Provider/Facility
Royal Care of Avon Park	Health Provider/Facility
Lake Placid Health Care Center	Health Provider/Facility
Florida Hospital Women's Wellness	Health Provider/Facility Health Provider/Facility
Mobility Express of Sebring Matrix Medical LLC	Health Provider/Facility
Sonshine Medical & Surgical Supplies	Health Provider/Facility
Encore Respiratory	Health Provider/Facility
ROTECH Oxygen & Medical Equip	Health Provider/Facility
National Respiratory Med Co	Health Provider/Facility
Avon Park	Public Housing
Doctors Memorial Hospital Heliport Tharpe Airport	Airport Airport
Tri-County Airport	Airport
Bethany Church	Church
Bethel Church	Church
Bethlehem Church	Church
Beulah Anna Church Bridge Creek Church	Church
Camp Creek Church	Church
Camp Meeting Church	Church
Cedar Grove Church	Church
Concord Church	Church
Corinth Church	Church
East Mount Zion Church Faith Church	Church Church
Faith Church Gritney Church	Church Church
Gully Springs Church	Church
Hudson Hill Church	Church
Hurricane Creek Church	Church
Leonia Baptist Church	Church
Liberty Church Liberty Hill Church	Church Church
Little Rock Church	Church

Other Community Support Organization
Other Community Support Organization
Community College
Other Government Facility
Public Safety Entity
Medical or Healthcare Provider
Library
Library
Other Government Facility
Other Community Support Organization
Other Community Support Organization
Other Community Support Organization
Public Safety Entity
Other Government Facility
Other Government Facility Other Government Facility
Other Government Facility
School (k-12)
Other Institution of Higher Education
School (k-12)
School (k-12)
School (k-12)
School (k-12) School (k-12)
School (k-12)
School (k-12) School (k-12)
School (k-12) School (k-12) School (k-12)
School (k-12) School (k-12) School (k-12) School (k-12)
School (k-12) School (k-12) School (k-12) School (k-12) School (k-12)
School (k-12) School (k-12) School (k-12) School (k-12) School (k-12) School (k-12) School (k-12)
School (k:12) School (k:12) School (k:12) School (k:12) School (k:12) School (k:12) School (k:12) School (k:12)
School (k:12) School (k:12) School (k:12) School (k:12) School (k:12) School (k:12) School (k:12) School (k:12) School (k:12)
School (k-12) School (k-12) School (k-12) School (k-12) School (k-12) School (k-12) School (k-12) School (k-12) School (k-12)
School (k:12) School (k:12) School (k:12) School (k:12) School (k:12) School (k:12) School (k:12) School (k:12) School (k:12) School (k:12) Public Safety Entity
School (k:12) School (k:12) School (k:12) School (k:12) School (k:12) School (k:12) School (k:12) School (k:12) School (k:12) School (k:12) Public Safety Entity Public Safety Entity
School (k:12) School (k:12) School (k:12) School (k:12) School (k:12) School (k:12) School (k:12) School (k:12) School (k:12) School (k:12) Public Safety Entity Public Safety Entity
School (k:12) School (k:12) Public Safety Entity Public Safety Entity Public Safety Entity Public Safety Entity
School (k-12) School (k-12) School (k-12) School (k-12) School (k-12) School (k-12) School (k-12) School (k-12) School (k-12) School (k-12) Public Safety Entity Public Safety Entity
School (k:12) School (k:12) Public Safety Entity Public Safety Entity Public Safety Entity Public Safety Entity Health Provider/Facility Health Provider/Facility
School (k:12) School (k:12) Public Safety Entity Public Safety Entity Public Safety Entity Public Safety Entity Health Provider/Facility Health Provider/Facility
School (k:12) School (k:12) Public Safety Entity Public Safety Entity Public Safety Entity Health Provider/Facility Health Provider/Facility
School (k-12) School
School (k-12) School (k-12) Public Safety Entity Public Safety Entity Public Safety Entity Health Provider/Facility Health Provider/Facility Health Provider/Facility Health Provider/Facility
School (k:12) School (k:12) School (k:12) School (k:12) School (k:12) School (k:12) School (k:12) School (k:12) School (k:12) School (k:12) Public Safety Entity Public Safety Entity Public Safety Entity Health Provider/Facility Health Provider/Facility Health Provider/Facility Health Provider/Facility Health Provider/Facility Health Provider/Facility
School (k-12) School (k-12) School (k-12) School (k-12) School (k-12) School (k-12) School (k-12) School (k-12) School (k-12) School (k-12) Public Safety Entity Public Safety Entity Public Safety Entity Public Safety Entity Public Safety Entity Health Provider/Facility Health Provider/Facility Health Provider/Facility Health Provider/Facility Health Provider/Facility
School (k-12) School (k-12) Public Safety Entity Public Safety Entity Public Safety Entity Health Provider/Facility Health Provider/Facility Health Provider/Facility Health Provider/Facility Health Provider/Facility Health Provider/Facility Health Provider/Facility Health Provider/Facility Health Provider/Facility
School (k-12) School (k-12) School (k-12) School (k-12) School (k-12) School (k-12) School (k-12) School (k-12) School (k-12) School (k-12) Public Safety Entity Public Safety Entity Public Safety Entity Public Safety Entity Health Provider/Facility Health Provider/Facility
School (k-12) School (k-12) Public Safety Entity Public Safety Entity Public Safety Entity Public Safety Entity Health Provider/Facility Health Provider/Facility
School (k-12) School (k-12) Sc
School (k-12) School (k-12) Public Safety Entity Public Safety Entity Public Safety Entity Public Safety Entity Public Safety Entity Health Provider/Facility Health Provider/Facility
School (k-12) School (k-12) Sc
School (k-12) School (k-12) School (k-12) School (k-12) School (k-12) School (k-12) School (k-12) School (k-12) School (k-12) School (k-12) Public Safety Ently Public Safety Ently Health Provider/Facility Health Provider/Facility
School (k-12) School (k-12) Public Safety Entity Public Safety Entity Public Safety Entity Public Safety Entity Public Safety Entity Health Provider/Facility Health Provider/Facility
School (k-12) School (k-12) School (k-12) School (k-12) School (k-12) School (k-12) School (k-12) School (k-12) School (k-12) School (k-12) Public Safety Ently Public Safety Ently Health Provider/Facility Health Provider/Facility
School (k-12) School (k-12) Public Safety Entity Public Safety Entity Public Safety Entity Public Safety Entity Public Safety Entity Health Provider/Facility Health Provider/Facility
School (k-12) School (k-12) Public Safety Entity Public Safety Entity Public Safety Entity Public Safety Entity Public Safety Facility Health Provider/Facility Health Provider/Facility
School (k-12) School (k-12) Public Safety Entity Public Safety Entity Public Safety Entity Public Safety Entity Public Safety Entity Public Safety Entity Health Provider/Facility Health Provider/Facility Other Government Facility Other Government Facility
School (k-12) School (k-12) Sc
School (k-12) School (k-12) Public Safety Entity Public Safety Entity Public Safety Entity Public Safety Entity Public Safety Entity Health Provider/Facility Health Provider/Facility Other Government Facility Other Government Facility Other Community Support Organization
School (k-12) School (k-12) Public Safety Entty Public Safety Entty Public Safety Entty Public Safety Entty Health Provider/Facility Health Provider/Facility
School (k-12) School (k-12) Public Safety Entity Public Safety Entity Health Provider/Facility Health Provider/Facility Other Government Facility Other Gommunity Support Organization Other Community Support Organization
School (k-12) School (k-12) Health School (k-12) Health School (k-12) Health Provider/Facility Health Provider/Facili
School (k-12) School (k-12) Public Safety Entity Public Safety Entity Public Safety Entity Public Safety Entity Public Safety Entity Health Provider/Facility Health Provider/Facility Other Government Facility Other Government Facility Other Community Support Organization Other Community Support Organization Other Community Support Organization Other Community Support Organization Other Community Support Organization
School (k-12) School (k-12) Health Provider/Facility Health Provider/Facility Health Provider/Facility Health Provider/Facility Health Provider/Facility Health Provider/Facility Health Provider/Facility Health Provider/Facility Health Provider/Facility Health Provider/Facility Other Government facility Other Government facility Other Government facility Other Gommunity Support Organization Other Community Support Organization Other Community Support Organization Other Community Support Organization Other Community Support Organization
School (k-12) School (k-12) Public Safety Ently Public Safety Ently Public Safety Ently Public Safety Ently Public Safety Ently Public Safety Ently Health Provider/Facility Health Provider/Facility Other Government Facility Other Government Facility Other Community Support Organization Other Community Support Organization
School (k-12) School (k-12) Public Safety Entity Public Safety Entity Health Provider/Facility Health Provider/Facility Health Provider/Facility Health Provider/Facility Health Provider/Facility Health Provider/Facility Health Provider/Facility Health Provider/Facility Health Provider/Facility Other Government Facility Other Gommunity Support Organization Other Community Support Organization
School (k-12) School (k-12) Public Safety Entity Public Safety Entity Public Safety Entity Public Safety Entity Public Safety Entity Health Provider/Facility Health Provider/Facility Other Government Facility Other Government Facility Other Government Facility Other Community Support Organization Other Community Support Organization
School (k-12) School (k-12) Public Safety Entity Public Safety Entity Public Safety Entity Public Safety Entity Public Safety Entity Public Safety Entity Health Provider/Facility Health Provider/Facility Other Government Facility Other Government Facility Other Government Facility Other Community Support Organization Other Community Support Organization
School (k-12) School (k-12) Health Provider/Facility Health Provider/Facility Other Government Facility Other Government Facility Other Gommunity Support Organization Other Community Support Organization
School (k-12) School (k-12) Public Safety Entity Public Safety Entity Public Safety Entity Public Safety Entity Public Safety Entity Health Provider/Facility Health Provider/Facility Other Government Facility Other Government Facility Other Community Support Organization Other Community Support Organization
School (k-12) School (k-12) Health Provider/Facility Health Provider/Facility Health Provider/Facility Health Provider/Facility Health Provider/Facility Health Provider/Facility Health Provider/Facility Health Provider/Facility Health Provider/Facility Other Government facility Other Government facility Other Gommunity Support Organization Other Community Support Organization
School (k-12) School (k-12) Public Safety Enthy Public Safety Enthy Public Safety Enthy Public Safety Enthy Public Safety Enthy Public Safety Enthy Health Provider/Facility Health Provider/Fac
School (k-12) School (k-12) Public Safety Entity Public Safety Entity Public Safety Entity Public Safety Entity Public Safety Entity Public Safety Entity Health Provider/Facility Health Provider/Facility Other Government Facility Other Government Facility Other Gomunity Support Organization Other Community Support Organization
School (k-12) School (k-12) Public Safety Enthy Public Safety Enthy Public Safety Enthy Public Safety Enthy Public Safety Enthy Health Provider/Facility Health Provider/Facility Other Government Facility Other Government Facility Other Government Facility Other Government Facility Other Community Support Organization Other Community Support Organization
School (k-12) School (k-12) Public Safety Entity Public Safety Entity Public Safety Entity Public Safety Entity Public Safety Entity Public Safety Entity Health Provider/Facility Health Provider/Facility Other Government Facility Other Government Facility Other Gomunity Support Organization Other Community Support Organization
School (k-12) School (k-12) Public Safety Enthy Public Safety Enthy Public Safety Enthy Public Safety Enthy Public Safety Enthy Health Provider/Facility Health Provider/Facility Other Government Facility Other Government Facility Other Government Facility Other Government Facility Other Community Support Organization Other Community Support Organization

Potential Client	27.4481	-81.4039	Highlands
Potential Client	27.2933	-81.3655	Highlands
Potential Client	27.4574	-81.4508	Highlands
Potential Client Potential Client	27.3017 27.587	-81.3551	Highlands
Potential Client Potential Client	27.587	-81.4985 -81.3503	Highlands Highlands
Potential Client	27.2755	-81.3503	Highlands
Potential Client	27.5962	-81.4906	Highlands
Potential Client	27.5942	-81.5476	Highlands
Potential Client	27.5953	-81.4946	Highlands
Potential Client	27.5794	-81.5017	Highlands
Potential Client	27.5868	-81.4967	Highlands
Potential Client	27.597148	-81.510757	Highlands
Potential Client	27.6178	-81.5231	Highlands
Potential Client Potential Client	27.5954	-81.5003 -81.3514	Highlands
Potential Client	27.4500368	-81.3514	Highlands Highlands
Potential Client	27.5979	-81.5034	Highlands
Potential Client	27.62955	-81.521204	Highlands
Potential Client	27.5856	-81.4973	Highlands
Potential Client	27.568368	-81.5086863	Highlands
Potential Client	27.49123	-81.4355	Highlands
Potential Client	27.5945976	-81.4982323	Highlands
Potential Client Potential Client	27.2971013 27.3870555	-81.366779 -81.4272585	Highlands
Potential Client	27.3870555	-81.4272585	Highlands Highlands
Potential Client	27.3571743	-81.0452649	Highlands
Potential Client	27.4968524	-81.4396666	Highlands
Potential Client	27.5892007	-81.5153532	Highlands
Potential Client	27.53921	-81.50993	Highlands
Potential Client	27.465871	-81.4331291	Highlands
Potential Client	27.6078112	-81.5136864	Highlands
Potential Client	27.597614	-81.505131	Highlands
Potential Client Potential Client	27.4975362 27.6455547	-81.4206287 -81.2902845	Highlands
Potential Client Potential Client	27.6455547 27.497517	-81.2902845 -81.440754	Highlands Highlands
Potential Client	27.497517	-81.440754	Highlands
Potential Client	27.495732	-81.442276	Highlands
Potential Client	27.3197611	-81.3665325	Highlands
Potential Client	27.5995012	-81.5052751	Highlands
Potential Client	27.4413398	-81.418495	Highlands
Potential Client	27.2972474	-81.3641063	Highlands
Potential Client Potential Client	27.49808 27.594322	-81.44038 -81.500656	Highlands
Potential Client	27.303878	-81.362118	Highlands Highlands
Potential Client	27.500049	-81.439034	Highlands
Potential Client	27.3042105	-81.3447942	Highlands
Potential Client	27.6017003	-81.5089641	Highlands
Potential Client	27.594756	-81.5092418	Highlands
Potential Client	27.5925338	-81.5011861	Highlands
Potential Client	27.4864257	-81.4400737	Highlands
Potential Client Potential Client	27.4814258 27.4755928	-81.4325735 -81.4286845	Highlands Highlands
Potential Client	27.5800342	-81.4280845	Highlands
Potential Client	27.2975441	-81.3609057	Highlands
Potential Client	27.2967109	-81.3609057	Highlands
Potential Client	27.2903222	-81.3575723	Highlands
Potential Client	27.297822	-81.3742393	Highlands
Potential Client	27.4983697	-81.4420181	Highlands
Potential Client	27.4847589	-81.4170176	Highlands
Potential Client Potential Client	27.4800371 27.4872589	-81.4406292 -81.4320179	Highlands
Potential Client	27.4872589	-81.4320179	Highlands Highlands
Potential Client	27.4405928	-81.2484028	Highlands
Potential Client	27.5947561	-81.520631	Highlands
Potential Client	27.5067028	-81.443407	Highlands
Potential Client	27.4932946	-81.4363073	Highlands
Potential Client	27.53924	-81.5036124	Highlands
Potential Client Potential Client	27.494036	-81.4361045 erlake BLvd,	Highlands
Potential Client		George Blvd :	
Potential Client		orth Blvd, Sel	
Potential Client	725 S pine s		Highlands
Potential Client		N, Avon Park	
Potential Client	1213 W Stra	tford Rd, Avc	Highlands
Potential Client		Blvd, Lake P	
Potential Client		N, Lake Placi	
Potential Client Potential Client	215 US 27 S 245 N US 27	, seoring	Highlands Highlands
Potential Client	4011 US 27		Highlands
Potential Client	5606 US Hw		
Potential Client	4131 Sun N	Lake Blvd, Se	Highlands
Potential Client	4409 Sun N	Lake Blvd, Se	Highlands
		Delate Access D	Highlands
Potential Client	406 Tulane		
Potential Client Potential Client	406 Tulane [ 30.7851895	-85.6782643	Holmes
Potential Client Potential Client Potential Client	406 Tulane I 30.7851895 30.8287981	-85.6782643 -85.730765	Holmes Holmes
Potential Client Potential Client Potential Client Potential Client	406 Tulane E 30.7851895 30.8287981 30.8454657	-85.6782643 -85.730765 -85.6013201	Holmes Holmes Holmes
Potential Client Potential Client Potential Client	406 Tulane I 30.7851895 30.8287981 30.8454657 30.9326837	-85.6782643 -85.730765 -85.6013201 -85.6496545	Holmes Holmes Holmes Holmes
Potential Client Potential Client Potential Client Potential Client Potential Client	406 Tulane I 30.7851895 30.8287981 30.8454657 30.9326837 30.9396282	-85.6782643 -85.730765 -85.6013201 -85.6496545 -85.5860435	Holmes Holmes Holmes Holmes Holmes
Potential Client Potential Client Potential Client Potential Client Potential Client Potential Client	406 Tulane I 30.7851895 30.8287981 30.8454657 30.9326837 30.9396282 30.9026843	-85.6782643 -85.730765 -85.6013201 -85.6496545	Holmes Holmes Holmes Holmes Holmes Holmes
Potential Client Potential Client Potential Client Potential Client Potential Client Potential Client Potential Client Potential Client	406 Tulane I 30.7851895 30.8287981 30.8454657 30.9326837 30.9396282 30.9026843 30.9299049 30.7651878	-85.6782643 -85.730765 -85.6013201 -85.6496545 -85.5860435 -85.7160432 -85.9785482 -86.0218822	Holmes Holmes Holmes Holmes Holmes Holmes Holmes
Potential Client Potential Client Potential Client Potential Client Potential Client Potential Client Potential Client Potential Client Potential Client	406 Tulane I 30.7851895 30.8287981 30.8454657 30.9326837 30.9396282 30.9026843 30.9299049 30.7651878 30.9771256	-85.6782643 -85.730765 -85.6013201 -85.6496545 -85.5860435 -85.7160432 -85.9785482 -86.0218822 -86.009938	Holmes Holmes Holmes Holmes Holmes Holmes Holmes Holmes
Potential Client Potential Client Potential Client Potential Client Potential Client Potential Client Potential Client Potential Client Potential Client Potential Client	406 Tulane I 30.7851895 30.8287981 30.8454657 30.9326837 30.9396282 30.9026843 30.9299049 30.7651878 30.9771256 30.8276863	-85.6782643 -85.730765 -85.6013201 -85.6496545 -85.5860435 -85.7160432 -85.9785482 -86.0218822 -86.009938 -85.8863237	Holmes Holmes Holmes Holmes Holmes Holmes Holmes Holmes Holmes
Potential Client Potential Client	406 Tulane I 30.7851895 30.8287981 30.8287981 30.9326837 30.9396282 30.9026843 30.9299049 30.7651878 30.9771256 30.8276863 30.9426825	-85.6782643 -85.730765 -85.6013201 -85.6496545 -85.5860435 -85.7160432 -85.9785482 -86.0218822 -86.009938 -85.8863237 -85.7793774	Holmes Holmes Holmes Holmes Holmes Holmes Holmes Holmes Holmes
Potential Client Potential Client	406 Tulane I 30.7851895 30.8287981 30.845657 30.9326837 30.9396282 30.9026843 30.9299049 30.7651878 30.9771256 30.8276863 30.9426825 30.9426825 30.9760145	-85.6782643 -85.730765 -85.6013201 -85.5496545 -85.5860435 -85.7160432 -85.9785482 -86.0218822 -86.0218822 -86.09938 -85.8863237 -85.7793774 -85.7549327	Holmes Holmes Holmes Holmes Holmes Holmes Holmes Holmes Holmes Holmes
Potential Client Potential Client	406 Tulane I 30.7851895 30.8287981 30.845657 30.9326837 30.9396282 30.9026843 30.9299049 30.7651878 30.9771256 30.8276863 30.9426825 30.9760145 30.8190751	-85.6782643 -85.730765 -85.6013201 -85.5406455 -85.7160432 -85.9785482 -86.0218822 -86.009938 -85.8863237 -85.793774 -85.7549327 -85.9691033	Holmes Holmes Holmes Holmes Holmes Holmes Holmes Holmes Holmes Holmes Holmes
Potential Client Potential Client	406 Tulane E 30.7851895 30.8287981 30.9326837 30.9326837 30.9326843 30.929049 30.7651878 30.9771256 30.8276863 30.9426825 30.9426825 30.9426825 30.9426825 30.9426825 30.9426825 30.9426825	-85.6782643 -85.730765 -85.6013201 -85.6496545 -85.5860435 -85.7160432 -85.9785482 -86.0218822 -86.0218822 -86.09938 -85.8863237 -85.7793774 -85.7549327 -85.9691033 -85.6027097	Holmes Holmes Holmes Holmes Holmes Holmes Holmes Holmes Holmes Holmes Holmes
Potential Client Potential Client	406 Tulane E 30.7851895 30.8287981 30.8454657 30.9396382 30.9026843 30.9026843 30.929049 30.7651878 30.9771256 30.8276863 30.9426825 30.9760145 30.9065741 30.9065741	-85.6782643 -85.730765 -85.6013201 -85.5406455 -85.7160432 -85.9785482 -86.0218822 -86.009938 -85.8863237 -85.793774 -85.7549327 -85.9691033	Holmes Holmes Holmes Holmes Holmes Holmes Holmes Holmes Holmes Holmes Holmes Holmes Holmes
Potential Client Potential Client	406 Tulane E 30.7851895 30.8287981 30.8454657 30.9326837 30.9326837 30.9296483 30.9229049 30.7651878 30.9276145 30.8276863 30.9426825 30.9760145 30.8190751 30.9065741 30.9504613 30.9824141	-85.6782643 -85.730765 -85.6013201 -85.6496545 -85.7860432 -85.7785482 -86.0218822 -86.0218822 -86.00938 -85.863237 -85.7793774 -85.7793774 -85.7549327 -85.960103 -85.6027097 -85.5713214 -85.8316003	Holmes Holmes Holmes Holmes Holmes Holmes Holmes Holmes Holmes Holmes Holmes Holmes Holmes Holmes
Potential Client Potential Client	406 Tulane D 30. 7851895 30. 8287981 30. 8454657 30. 9396282 30. 9026843 30. 9299049 30. 7651878 30. 9771256 30. 8276863 30. 9426825 30. 9760145 30. 8190751 30. 9065741 30. 9204613 30. 8221311 30. 793244 30. 8574073	-85.6782643 -85.730765 -85.611201 -85.6496545 -85.5496545 -85.57160432 -85.9785482 -86.0218822 -86.0218822 -86.0218822 -85.5784927 -85.57649327 -85.57649327 -85.57931214 -85.52718214 -85.53181603 -85.53182544	Holmes Holmes Holmes Holmes Holmes Holmes Holmes Holmes Holmes Holmes Holmes Holmes Holmes Holmes Holmes
Potential Client Potential Client	406 Tulane [ 30.7851895 30.8287981 30.8345657 30.9396282 30.9396282 30.9396282 30.9326837 30.929649 30.7551878 30.9770145 30.82760451 30.99065741 30.93264613 30.8221611 30.932444 30.8574073	-85.6782643 -85.5013201 -85.6013201 -85.6496545 -85.54860435 -85.57160432 -85.0788482 -86.001983 -85.8863237 -85.7549327 -85.5961033 -85.5961033 -85.59182640 -85.5718214 -85.5318050 -85.5318759 -85.59885486	Holmes Holmes Holmes Holmes Holmes Holmes Holmes Holmes Holmes Holmes Holmes Holmes Holmes Holmes Holmes
Potential Client Potential Client	406 Tulane E 30.7851895 30.8287981 30.8287981 30.9326837 30.9392682 30.932683 30.932683 30.929049 30.7551878 30.92970425 30.8276863 30.9426825 30.8426825 30.8426825 30.8426825 30.9407613 30.9507444 30.8574073 30.9507443	-85.6782643 -85.6013201 -85.6013201 -85.5860435 -85.5860435 -85.7160432 -86.00938 -85.8863237 -85.793974 -85.7549327 -85.5749327 -85.5627097 -85.5718214 -85.83116003 -85.5731879 -85.5745 -85.5755 -85.5755 -85.5755 -85.5755 -85.5755 -85.5755 -85.5755 -85.5755	Holmes Holmes Holmes Holmes Holmes Holmes Holmes Holmes Holmes Holmes Holmes Holmes Holmes Holmes Holmes Holmes
Potential Client Potential Client	406 Tulane I 30.7851895 30.8287981 30.824597 30.9326827 30.9392682 30.9326837 30.992684 30.9279126 30.877618 30.9277126 30.877618 30.9426285 30.9760145 30.9426285 30.946613 30.9426451 30.93244 30.93244 30.85870478 30.8574714 30.93244 30.8574714 30.93244 30.8574714 30.93244 30.8574714 30.93244 30.8574714 30.93244 30.8574714 30.93244 30.8574714 30.93244 30.8574714 30.93244 30.8574714 30.93244 30.8574714 30.93244 30.8574714 30.93244 30.93244 30.9374024 30.8594714 30.93547145471454714547145471454714547145471	-85.6782643 -85.6013201 -85.6013201 -85.5860132 -85.5860435 -85.5860435 -85.5860435 -85.5786432 -85.7160432 -85.07983482 -85.7849327 -85.79691033 -85.5749327 -85.5749327 -85.5749327 -85.5749327 -85.5738214 -85.5382548 -85.5382548 -86.01466013	Holmes Holmes Holmes Holmes Holmes Holmes Holmes Holmes Holmes Holmes Holmes Holmes Holmes Holmes Holmes Holmes Holmes Holmes
Potential Client Potential Client	406 Tulane I 30.7851895 30.8287981 30.8345657 30.9392682 30.9326837 30.9392682 30.9295049 30.7551878 30.947665 30.827685 30.977125 30.8370751 30.830751 30.830751 30.830751 30.9506453 30.95906453 30.9592042 30.9597042 30.9597042	-85.6782643 -85.6013201 -85.6013201 -85.5860435 -85.5860435 -85.7160432 -86.00938 -85.8863237 -85.793974 -85.7549327 -85.5749327 -85.5627097 -85.5718214 -85.83116003 -85.5731879 -85.5745 -85.5755 -85.5755 -85.5755 -85.5755 -85.5755 -85.5755 -85.5755 -85.5755	Holmes Holmes Holmes Holmes Holmes Holmes Holmes Holmes Holmes Holmes Holmes Holmes Holmes Holmes Holmes Holmes Holmes Holmes Holmes Holmes

Midway Church Mount Carmel Church Mount Oliva Church Mount Olive Church Mount Olive Church	Church
Mount Ida Church Mount Olive Church	
Mount Olive Church	Church Church
Mount Olive Church	Church
	Church
Mount Pleasant Church Mount Zion Church	Church
New Smyrna Church	Church
New Zion Church	Church
Oak Grove Church	Church
Open Pond Church Otter Creek Church	Church
Pine Ridge Church	Church
Pittman Creek Church	Church
Pleasant Grove Church	Church
Pleasant Grove Church Pleasant Ridge Church	Church
Poplar Head Church	Church
Red Hill Church	Church
Reedy Church	Church
Saint Johns Church Sandy Creek Church	Church
Selma Church	Church
Shady Grove Church	Church
Spring Hill Church	Church
Union Church Union Hill Church	Church Church
West Pittman Church	Church
Whitewater Baptist Church	Church
Winterville Church	Church
Doctors Memorial Hospital Bonifay Elementary School	Hospital School
Cedar Springs School	School
Hillcrest Special Education School	School
Holmes County Adult Education School	School
Holmes County High School Live Oak School	School School
Mount Zion School	School
Mount Zion School	School
Ponce de Leon Elementary School	School
Ponce de Leon High School Poplar Springs School	School School
Prosperity Elementary School	School
Riverside School	School
Sand Ridge School	School
Union School Holmes County Public Library	School Library
Holmes County Health Dept	Health Provide
Holmes County Dental Clinic	Health Provide
Bonifay Nursing & Rehab	Health Provide
Holmes County Rental Assistance Program Washington County Board of C283 Commission	Public Housin Public Housin
Holmes Sheriff	Sheriff
Bonifay Police	Police
Holmes County Fire Dept Holmes County Fire Dept	Fire Fire
Cottondale Airport	Airport
Greenwood Airport	Airport
J D Milton Farm Airport Jackson County Hospital Heliport	Airport Airport
Kilpatrick Farm Airport	Airport
Kirkland Airport	Airport
Lands Field	Airport
Lawrence Airport Marianna Municipal Airport	Airport Airport
North American Farms Airport	
	Airport
Panhandle Aviation Airport	Airport
Panhandle Aviation Airport Watson Airport	Airport Airport
Panhandle Aviation Airport Watson Airport Allen Chapel	Airport Airport Church
Panhandle Aviation Airport Watson Airport Allen Chapel Antioch Church	Airport Airport
Panhandle Aviation Airport Watson Airport Allen Chapel Antioch Church Antioch Church Apostolic Church	Airport Airport Church Church Church Church Church
Panhandle Aviation Airport Watson Airport Allen Chapel Antioch Church Antioch Church Apostolic Church Bascom Church	Airport Airport Church Church Church Church Church
Panhandle Aviation Airport Watson Airport Allen Chapel Antioch Church Antioch Church Apostolic Church Bascom Church Belview Church	Airport Airport Church Church Church Church Church Church
Panhandle Aviation Airport Watson Airport Allen Chapel Antioch Church Apostolic Church Apostolic Church Bascom Church Bellview Church Bellview Church	Airport Airport Church Church Church Church Church
Panhandle Aviation Airport Watson Airport Allen Chapel Antioch Church Apostolic Church Bascom Church Belview Church Belview Church Belvieh Church Bright Prospect Church Gedar Grove Church	Airport Airport Church Church Church Church Church Church Church Church Church
Panhandle Aviation Airport Watson Airport Allen Chapel Antioch Church Apostolic Church Bascom Church Bellview Church Bellview Church Bellview Church Bright Prospect Church Cedar Grove Church Criefe Hill Church	Airport Airport Church Church Church Church Church Church Church Church Church
Panhandle Aviation Airport Watson Airport Antioch Church Antioch Church Apostolic Church Bascom Church Beilvew Church Beilve Church Beilveh Church Beilyth Prospect Church Cedar Grove Church Circle Hill Church	Airport Airport Church Church Church Church Church Church Church Church Church Church
Panhandle Aviation Airport Watson Airport Allen Chapel Antioch Church Apostolic Church Bascom Church Belview Church Beulah Church Beulah Church Beight Prospect Church Ceider Grove Church Circle Hill Church Collin Chapel Coninth Church	Airport Airport Church Church Church Church Church Church Church Church Church Church Church Church
Panhandle Aviation Airport Watson Airport Allen Chapel Antioch Church Apostolic Church Bascom Church Belview Church Belview Church Belvieh Church Beight Prospect Church Cedar Grove Church Circle Hill Church Golin Chapel Corinth Church Cottage Hill Church Cottage Hill Church	Airport Airport Church Church Church Church Church Church Church Church Church Church
Panhandle Aviation Airport Watson Airport Allen Charpel Antioch Church Apostolic Church Bascom Church Belview Church Belview Church Belview Church Gright Prospect Church Cedar Grove Church Coillin Chapel Corinth Church Collin Chapel Corinth Church Cottage Hill Church Cottage Hill Church Cottage Strove Church	Airport Airport Church Church Church Church Church Church Church Church Church Church Church Church Church Church Church
Panhandle Aviation Airport Watson Airport Antioch Church Antioch Church Apostolic Church Bascom Church Belview Church Belview Church Belview Church Belviek Tourch Belviek Church Circle Hill Church Circle Hill Church Cottage Hill Church Cottage Hill Church Cypress Grove Church Damascus Baptist Church	Airport Airport Church Church Church Church Church Church Church Church Church Church Church Church Church Church
Panhandle Aviation Airport Watson Airport Allen Chapel Antioch Church Apostolic Church Bascom Church Bellview Church Bellview Church Bellview Church Gedar Grove Church Cedar Grove Church Corlint Chapel Corinth Church Cottage Hill Church Cottage Hill Church Cottage Hill Church Damascus Baptist Church Damascus Church El Bethel Church	Airport Airport Church Church Church Church Church Church Church Church Church Church Church Church Church Church Church Church Church Church Church
Panhandle Aviation Airport Watson Airport Allen Chapel Antioch Church Antoich Church Bascom Church Beall Beall Beall Church Beilyte Norgeet Church Cedar Grove Church Cedar Grove Church Collin Chapel Corinth Church Cottage Hill Church Cypress Grove Church Damascus Baptis Church Damascus Church Bastis Church Damascus Church El Bethel Church	Airport Airport Church Church Church Church Church Church Church Church Church Church Church Church Church Church
Panhandle Aviation Airport Watson Airport Allen Chapel Antioch Church Antioch Church Apostolic Church Bascom Church Bellview Church Bellview Church Gedar Grove Church Cedar Grove Church Corint Chapel Corinth Chapel Corinth Chapel Corinth Church Cottage Hill Church Cottage Hill Church Cottage Hill Church Damascus Baptis Church Damascus Church El Bethel Church El Bethel Church	Airport Airport Church
Panhandle Aviation Airport Watson Airport Allen Chapel Antioch Church Antoich Church Bascom Church Belait Church Beilwer Church Beilwer Church Beilwer Church Cedar Grove Church Circle Hill Church Circle Hill Church Cottage Hill Church Cottage Hill Church Cottage Hill Church Damascus Church El Bethel Church El Bethel Church El Bethel Church Friendship Church	Airport Airport Church
Panhandle Aviation Airport Watson Airport Allen Chapel Antioch Church Antoich Church Apostolic Church Bascom Church Belview Church Belview Church Belview Church Gedar Grove Church Gride Hill Church Collin Chapel Corinth Church Coltage Hill Church Cottage Hill Church Cottage Hill Church Cottage Hill Church Damascus Baptist Church Damascus Schurch El Bethel Church Fielendship Church Friendship Church	Airport Airport Church
Panhandle Aviation Airport Watson Airport Allen Chapel Antioch Church Antioch Church Apostolic Church Beall Beall Beall Church Beall Beight Prospect Church Cedar Grove Church Cedar Grove Church Collin Chapel Corinth Church Cottage Hill Church Cypress Grove Church Damascus Baptis Church Damascus Baptis Church Damascus Church El Bethel Church El Bethel Church Friendship Church Friendship Church Friendship Church Friendship Church	Airport Airport Church
Panhandle Aviation Airport Watson Airport Allen Chapel Antioch Church Antioch Church Apostolic Church Bealview Church Bealview Church Beilview Church Cedar Grove Church Cedar Grove Church Corlin Chapel Corinth Church Collin Chapel Corinth Church Collin Chapel Corinth Church Collamascus Baptis Church Damascus Burst Church Damascus Church Ei Bethel Church Ei Bethel Church Friendship Church Friendship Church Friendship Church Galise Church Galise Church Galise Church Galise Church Galise Church Galise Church	Airport Airport Church
Panhandle Aviation Airport Watson Airport Antioch Church Antioch Church Abotson Church Bascom Church Belaich Church Beilwew Church Beilwew Church Beilwe Church Circle Hill Church Circle Hill Church Circle Hill Church Cottage Hill Church Cottage Hill Church Cottage Hill Church Damascus Church El Bethel Church Bill Bethel Church Friendship Church Friendship Church Friendship Church Gilses Church	Airport Airport Church
Panhandle Aviation Airport Watson Airport Allen Chapel Antioch Church Antioch Church Apostolic Church Bealview Church Belview Church Belview Church Cedar Grove Church Cedar Grove Church Cirlin Chapel Corinth Church Collin Chapel Corinth Church Cottage Hill Church Cottage Hill Church Cottage Hill Church Damascus Baptist Church Damascus Church El Bethel Church El Bethel Church Friendship Church Friendship Church Friendship Church Gallie Church Giass Church Giass Church Giass Church Giass Church Giass Church Gallee Church Giass Church Greenwood Chapel Hasty Pond Church	Airport Airport Church
Panhandle Aviation Airport Watson Airport Antioch Church Antioch Church Apostolic Church Bessom Church Bessom Church Beilview Church Cedar Grove Church Cedar Grove Church Circle Hill Church Collin Chapel Corinth Church Cottage Hill Church Cottage Hill Church Damascus Baptis Church Damascus Church El Bethel Church El Bethel Church Friendship Church Friendship Church Friendship Church Friendship Church Friendship Church Galilee Church Galile Church Galile Church Friendship Church Friendship Church Galile Church Galile Church Galiec Church Galiec Church Glass Church Glass Church Glass Church Hotary Grove Church Hotary Grove Church Hickory Level Church	Airport Airport Church
Panhandle Aviation Airport Watson Airport Allen Charpel Antioch Church Antoich Church Apostolic Church Belview Church Belview Church Belview Church Cedar Grove Church Cedar Grove Church Circle Hill Church Collin Chapel Corinth Church Collin Chapel Corinth Church Cottage Hill Church Cottage Hill Church Damascus Baptist Church Damascus Schurch El Bethel Church El Bethel Church Friendship Church Friendship Church Friendship Church Galies Church Giass Church Giass Church Giass Church Giass Church Galies Church Galies Church Greenwood Chapel Hasty Pond Church	Airport Airport Church
Panhandle Aviation Airport Watson Airport Allen Charch Antioch Church Antoich Church Bascom Church Belview Church Belview Church Belview Church Belview Church Cadar Grove Church Cirde Hill Church Collin Chapel Corinth Church Collin Chapel Corinth Church Cottage Hill Church Cottage Hill Church Damascus Baptist Church Damascus Schurch El Bethel Church El Bethel Church Friendship Church Friendship Church Galise Church Galise Church Galise Church Galise Church Galise Church Galise Church Galise Church Galise Church Greenwood Chapel Hasty Pond Church Hickory Grove Church	Airport Airport Church
Panhandle Aviation Airport Watson Airport Allen Chapel Antioch Church Antoich Church Bascom Church Bellview Church Bellview Church Bellview Church Cedar Grove Church Cricle Hill Church Collin Chapel Corinth Church Collin Chapel Corinth Church Collin Chapel Corinth Church Cottage Hill Church Cottage Hill Church Cottage Hill Church Damascus Baptist Church Damascus Schurch El Bethel Church El Bethel Church El Bethel Church Friendship Church Friendship Church Friendship Church Friendship Church Galiase Church Galiase Church Galiase Church Hickory Grove Church	Airport Airport Church
Panhandle Aviation Airport Watson Airport Antioch Church Antioch Church Antioch Church Bassom Church Bellview Church Bellview Church Bellyiew Church Cedar Grove Church Cedar Grove Church Coillin Chapel Corinth Church Cottage Hill Church Cottage Hill Church Cottage Hill Church Damascus Baptis Church Damascus Baptis Church Damascus Church El Bethel Church El Bethel Church Friendshig Church Friendshig Church Friendshig Church Friendshig Church Gaillee Church Friendshig Church Gaillee Church Hickory Grove Church Hickory Grove Church Hickory Grove Church Hickory Grove Church Hickory Level Church Hickory Church Hickory Church Hickory Church	Airport Airport Church
Panhandle Aviation Airport Watson Airport Allen Charpel Antioch Church Antoich Church Abostolic Church Beascom Church Bealview Church Bealview Church Cedar Grove Church Cedar Grove Church Collin Chapel Corinth Church Collin Chapel Corinth Church Collin Chapel Corinth Church Cottage Hill Church Cottage Hill Church Damascus Baptist Church Damascus Church El Bethel Church El Bethel Church El Bethel Church El Bethel Church Friendship Church Friendship Church Friendship Church Friendship Church Gaise Church Gaise Church Gaise Church Gaise Church Holy Grove Church Hickory Grove Church	Airport Airport Church
Panhandle Aviation Airport Watson Airport Allen Chapel Antioch Church Antioch Church Bascom Church Besom Church Belview Church Belview Church Cedar Growe Church Cirle Hill Church Collin Chapel Corinth Church Collin Chapel Corinth Church Collin Chapel Corinth Church Collin Church Collin Chapel Corinth Church Collin Church Collin Church Collin Church Collin Church Collin Church Collin Church Collin Church Collin Church Chamascus Baptis Church Damascus Church El Bethel Church Fiendshijn Church Fiendshijn Church Friendshijn Church Friendshijn Church Friendshijn Church Friendshijn Church Hickory Gave Church	Airport Airport Church
Panhandle Aviation Airport Watson Airport Allen Charpel Antioch Church Antoich Church Abostolic Church Beascom Church Bealview Church Bealview Church Cedar Grove Church Cedar Grove Church Collin Chapel Corinth Church Collin Chapel Corinth Church Collin Chapel Corinth Church Cottage Hill Church Cottage Hill Church Damascus Baptist Church Damascus Church El Bethel Church El Bethel Church El Bethel Church El Bethel Church Friendship Church Friendship Church Friendship Church Friendship Church Gaise Church Gaise Church Gaise Church Gaise Church Holy Grove Church Hickory Grove Church	Airport Airport Church
Panhandle Aviation Airport Watson Airport Allen Charch Antioch Church Antioch Church Apostolic Church Bascom Church Belview Church Belview Church Cedar Grove Church Circle Hill Church Collin Chapel Corinth Church Collin Chapel Corinth Church Collin Chapel Corinth Church Cortage Hill Church Cortage All Church Damascus Baptist Church Damascus Schurch El Bethel Church El Bethel Church Galies Church Friendship Church Friendship Church Galies Church Galies Church Galies Church Galies Church Giass Church Hickory Grove Church Little Rocky Creek Church Little Rocky Creek Church Macedonia Church Magenolia Church	Airport Airport Church

	Church
	Church
	Church
	Church
	Church Church
	Church
	Church Church
	Church
	Church Church
	Church
	Church Hospital
	School
	School School
	School
	School School
ary	
	Provider/Facility
	Provider/Facility
	Provider/Facility
	Housing
olic eriff	Housing
ce	
•	Airport
•	Airport
•	Airport Airport
•	Airport Airport Airport
•	Airport Airport Airport Airport
•	Airport Airport Airport
•	Airport Airport Airport Airport Airport
	Airport Airport Airport Airport Airport Airport Airport Airport
	Airport Airport Airport Airport Airport Airport Airport Airport
:	Airport Airport Airport Airport Airport Airport Airport Airport Airport Airport
•	Airport Airport Airport Airport Airport Airport Airport Airport Airport Airport Airport
•	Airport Airport Airport Airport Airport Airport Airport Airport Airport Airport
8	Airport Airport Airport Airport Airport Airport Airport Airport Airport Airport Church Church Church
8	Airport Airport Airport Airport Airport Airport Airport Airport Airport Church Church Church Church Church
8	Airport Airport Airport Airport Airport Airport Airport Airport Airport Airport Church Church Church Church Church Church Church
8	Airport Airport Airport Airport Airport Airport Airport Airport Airport Church Church Church Church Church Church Church Church Church Church
8	Airport Airport Airport Airport Airport Airport Airport Airport Airport Church Church Church Church Church Church Church Church Church Church
8	Airport Airport Airport Airport Airport Airport Airport Airport Airport Church Church Church Church Church Church Church Church Church Church
8	Airport Airport Airport Airport Airport Airport Airport Airport Airport Church Church Church Church Church Church Church Church Church Church Church Church Church Church Church Church
8	Airport Airport Airport Airport Airport Airport Airport Airport Airport Airport Church
8	Airport Airport Airport Airport Airport Airport Airport Airport Airport Church
8	Airport Airport Airport Airport Airport Airport Airport Airport Airport Airport Church
8	Airport Airport Airport Airport Airport Airport Airport Airport Airport Airport Church
8	Airport Airport Airport Airport Airport Airport Airport Airport Airport Airport Airport Church
8	Airport Airport Airport Airport Airport Airport Airport Airport Airport Airport Church
8	Airport Airport Airport Airport Airport Airport Airport Airport Airport Airport Church
8	Airport Airport Airport Airport Airport Airport Airport Airport Airport Airport Church
8	Airport Airport Airport Airport Airport Airport Airport Airport Airport Airport Church
8	Airport Airport Airport Airport Airport Airport Airport Airport Airport Airport Church
8	Airport Airport Airport Airport Airport Airport Airport Airport Airport Airport Church
8	Airport Airport Airport Airport Airport Airport Airport Airport Airport Airport Church
8	Airport Airport Airport Airport Airport Airport Airport Airport Airport Airport Church
8	Airport Airport Airport Airport Airport Airport Airport Airport Airport Airport Church
8	Airport Airport Airport Airport Airport Airport Airport Airport Airport Airport Church
8	Airport Airport Airport Airport Airport Airport Airport Airport Airport Airport Church
8	Airport Airport Airport Airport Airport Airport Airport Airport Airport Airport Church
8	Airport Airport Airport Airport Airport Airport Airport Airport Airport Airport Church
8	Airport Airport Airport Airport Airport Airport Airport Airport Airport Church
8	Airport Airport Airport Airport Airport Airport Airport Airport Airport Airport Church

Other Community Support Organization
Other Community Support Organization Other Community Support Organization
Other Community Support Organization
Other Community Support Organization Other Community Support Organization
Other Community Support Organization Other Community Support Organization
Other Community Support Organization
Other Community Support Organization Other Community Support Organization
Other Community Support Organization
Other Community Support Organization Other Community Support Organization
Other Community Support Organization Other Community Support Organization
Other Community Support Organization
Other Community Support Organization Other Community Support Organization
Other Community Support Organization Other Community Support Organization
Other Community Support Organization
Other Community Support Organization Other Community Support Organization
Other Community Support Organization
Other Community Support Organization Other Community Support Organization
Other Community Support Organization Other Community Support Organization
Other Community Support Organization
Medical or Healthcare Provider School (k-12)
School (k-12) School (k-12)
Other Institution of Higher Education
School (k-12) School (k-12)
School (k-12)
School (k-12) School (k-12)
School (k-12) School (k-12)
School (k-12)
School (k-12) School (k-12)
School (k-12)
Library Health Provider/Facility
Health Provider/Facility Health Provider/Facility
Public Housing
Public Housing Sheriff
Sheriff Police
Sheriff Police Fire Fire
Sheriff Police Fire
Sheriff Police Fire Fire Other Government Facility Other Government Facility Other Government Facility
Sheriff Police Fire Other Government Facility Other Government Facility Other Government Facility Other Government Facility
Sheriff Police Fire Other Government Facility Other Government Facility Other Government Facility Other Government Facility
Sheriff Police Fire Other Government Facility Other Government Facility Other Government Facility Other Government Facility Other Government Facility Other Government Facility Other Government Facility
Sheriff Police Fire Other Government Facility Other Government Facility
Sheriff Police Fire Other Government Facility Other Government Facility
Sheriff Police Fire Other Government Facility Other Government Facility
Sheriff Police Fire Other Government Facility Other Gomunity Support Organization Other Community Support Organization
Sheriff Police Fire Gotter Government Facility Other Community Support Organization Other Community Support Organization Other Community Support Organization
Sheriff Police Fire Fire Other Government Facility Other Government Support Organization Other Community Support Organization Other Community Support Organization
Sheriff Police Fire Other Government Facility Other Gomunity Support Organization Other Community Support Organization Other Community Support Organization Other Community Support Organization
Sheriff Police Fire Fire Other Government Facility Other Gomunity Support Organization Other Community Support Organization
Sheriff Police Fire Fire Other Government Facility Other Gommunity Support Organization Other Community Support Organization
Sheriff Police Fire Fire Other Government Facility Other Gommunity Support Organization Other Community Support Organization
Sheriff Police Police Fire Fire Guther Government Facility Other Gomunity Support Organization Other Community Support Organization
Sheriff Police Fire Fire Other Government Facility Other Gommunity Support Organization Other Community Support Organization
Sheriff Police Fire Fire Other Government Facility Other Gomunity Support Organization Other Community Support Organization
Sheriff Police Pire Pire Pire Other Government Facility Other Gomunity Support Organization Other Community Support Organization
Sheriff Police Fire Fire Other Government Facility Other Gommunity Support Organization Other Community Support Organization
Sheriff Police Fire Police Fire Other Government Facility Other Gommunity Support Organization Other Community Support Organization
Sheriff Police Fire Fire Other Government Facility Other Gommunity Support Organization Other Community Support Organization
Sheriff Police Fire Fire Other Government Facility Other Gomunity Support Organization Other Community Support Organization
Sheriff Police Fire Police Fire Other Government Facility Other Gomunity Support Organization Other Community Support Organization
Sheriff Police Fire Police Cher Government Facility Other Gomunity Support Organization Other Community Support Organization
Sheriff Police Fire Fire Other Government Facility Other Gomunity Support Organization Other Community Suppor
Sheriff Police Fire Police Fire Other Government Facility Other Gommunity Support Organization Other Community Support Organization Oth
Sheriff Police Fire Fire Other Government Facility Other Gommunity Support Organization Other Community Suppo
Sheriff Police Fire Fire Other Government Facility Other Gomunity Support Organization Other Community Suppor
Sheriff Police Fire Police Fire Other Government Facility Other Gomunity Support Organization Other Community Support Organization Othe
Sheriff Police Fire Fire Other Government Facility Other Gomunity Support Organization Other Community Support Organization Other Commu

Potential Client	30.9882364	-85.8632683	Holmes
Potential Client	30.9218504	-85,7024323	Holmes
Potential Client	30.9476822	-85.8652126	Holmes
Potential Client	30.8462982	-85.6688204	Holmes
Potential Client	30.9326827	-85.8838241	Holmes
Potential Client	30.8512965	-85.9054909	Holmes
Potential Client	30.9604602	-85.664377	Holmes
Potential Client	30.869908		Holmes
Potential Client	30.9668483		Holmes
Potential Client	30.7468556		Holmes
Potential Client	30.8826844		Holmes
Potential Client	30.7785209		Holmes
Potential Client	30.9879588		Holmes
Potential Client	30.94796		Holmes
Potential Client	30.986293		Holmes
Potential Client	30.9760158		Holmes
Potential Client	30.850463		Holmes
Potential Client	30.9740702		Holmes
Potential Client	30.9740702		Holmes
Potential Client	30.8971281	-85.9849372	Holmes
Potential Client	30.7668567	-85.694931	Holmes
Potential Client		-86.0127154	Holmes
Potential Client	30.9640718		Holmes
Potential Client	30.8557413		Holmes
Potential Client	30.8451869		Holmes
Potential Client	30.8387972		Holmes
Potential Client	30.9343496		Holmes
Potential Client	30.9343490		Holmes
Potential Client	30.9760145		Holmes
Potential Client	30.8646298		Holmes
Potential Client	30.78564	-85.67784	Holmes
Potential Client	30.8049108		Holmes
Potential Client	30.8496297	-85.9432694	Holmes
Potential Client Potential Client	30.8496297		Holmes
Potential Client Potential Client	30.7924115 30.7946334		Holmes
Potential Client Potential Client	30.7946334		Holmes
Potential Client Potential Client	30.7946334 30.8296312		Holmes
Potential Client	30.8296312		Holmes
Potential Client	30.900741	-85.6027097	Holmes
Potential Client		-85.9324356	Holmes
		-85.9324356	
Potential Client	30.7265781		Holmes
Potential Client Potential Client		-85.5752103	Holmes
Potential Client Potential Client	30.7760215	-85.8591007 -85.8499338	Holmes
Potential Client Potential Client			Holmes
Potential Client Potential Client	30.8571315 30.8385194	-85.6315982	Holmes
			Holmes
Potential Client	303 North J		
Potential Client	603 Scenic C 1177 E Hwy	Sir, Bonifay	Holmes
Potential Client	11// E Hwy	90, Bonitay	Holmes
Potential Client		Ave, Bonifa	
Potential Client		oma St, Boni	
Potential Client	301 North O	klahoma, Bor	Holmes
Potential Client	211 North O	klahoma St, I	Holmes
Potential Client Potential Client	211 North O 301 J Harvey	klahoma St, I / Etheridge, E	Holmes Holmes
Potential Client Potential Client Potential Client	211 North O 301 J Harvey 1892 Pollard	klahoma St, I / Etheridge, E Harris Rd, B	Holmes Holmes Holmes
Potential Client Potential Client Potential Client Potential Client	211 North O 301 J Harvey 1892 Pollard 1508 Skeltor	klahoma St, I / Etheridge, E Harris Rd, B h St, Ponce D	Holmes Holmes Holmes Holmes
Potential Client Potential Client Potential Client Potential Client Potential Client	211 North O 301 J Harvey 1892 Pollard 1508 Skeltor 30.7826925	klahoma St, I / Etheridge, E Harris Rd, B h St, Ponce D -85.3777074	Holmes Holmes Holmes Holmes Jackson
Potential Client Potential Client Potential Client Potential Client Potential Client Potential Client	211 North O 301 J Harvey 1892 Pollard 1508 Skeltor 30.7826925 30.8862997	klahoma St, I / Etheridge, E Harris Rd, B N St, Ponce D -85.3777074 -85.1635406	Holmes Holmes Holmes Jackson Jackson
Potential Client Potential Client Potential Client Potential Client Potential Client Potential Client Potential Client	211 North O 301 J Harvey 1892 Pollard 1508 Skeltor 30.7826925 30.8862997 30.883522	klahoma St, I / Etheridge, E Harris Rd, B N St, Ponce D -85.3777074 -85.1635406 -85.1913188	Holmes Holmes Holmes Jackson Jackson Jackson
Potential Client Potential Client Potential Client Potential Client Potential Client Potential Client Potential Client	211 North O 301 J Harvey 1892 Pollard 1508 Skeltor 30.7826925 30.8862997 30.883522 30.7871369	klahoma St, I / Etheridge, E Harris Rd, B o St, Ponce D -85.3777074 -85.1635406 -85.1913188 -85.2407628	Holmes Holmes Holmes Jackson Jackson Jackson Jackson
Potential Client Potential Client Potential Client Potential Client Potential Client Potential Client Potential Client Potential Client	211 North O 301 J Harvey 1892 Pollard 1508 Skeltor 30.7826925 30.8862997 30.883522 30.7871369 30.7274138	klahoma St, F / Etheridge, E Harris Rd, B N St, Ponce D -85.3777074 -85.1635406 -85.1913188 -85.2407628 -84.9174223	Holmes Holmes Holmes Jackson Jackson Jackson Jackson Jackson
Potential Client Potential Client Potential Client Potential Client Potential Client Potential Client Potential Client Potential Client Potential Client	211 North O 301 J Harvey 1892 Pollard 1508 Skeltor 30.7826925 30.8862997 30.88522 30.7871369 30.7274138 30.9818492	klahoma St, I y Etheridge, E Harris Rd, B 1 St, Ponce D -85.3777074 -85.1635406 -85.1913188 -85.2407628 -84.9174223 -85.4921552	Holmes Holmes Holmes Jackson Jackson Jackson Jackson Jackson
Potential Client Potential Client Potential Client Potential Client Potential Client Potential Client Potential Client Potential Client Potential Client Potential Client	211 North O 301 J Harvey 1892 Pollard 1508 Skeltor 30.7826925 30.883522 30.7871369 30.7274138 30.9818492 30.6946383	klahoma St, I / Etheridge, E Harris Rd, B 1 St, Ponce D -85.3777074 -85.1635406 -85.1913188 -85.2407628 -85.4921552 -85.3104836	Holmes Holmes Holmes Jackson Jackson Jackson Jackson Jackson Jackson
Potential Client Potential Client	211 North O 301 J Harvey 1892 Pollard 1508 Skeltor 30.7826925 30.8862997 30.883522 30.7871369 30.7274138 30.9818492 30.6946383 30.7154702	klahoma St, I y Etheridge, E Harris Rd, B o St, Ponce D -85.377074 -85.1635406 -85.1913188 -85.2407628 -84.9174223 -85.4921552 -85.3104836 -85.0240908	Holmes Holmes Holmes Jackson Jackson Jackson Jackson Jackson Jackson Jackson
Potential Client Potential Client	211 North O 301 J Harvey 1892 Pollard 1508 Skeltor 30.7826925 30.8862997 30.883522 30.7871369 30.7274138 30.9818492 30.6946383 30.7154702 30.835746	klahoma St, ł / Etheridge, E Harris Rd, B o St, Ponce D -85.3777074 -85.1635406 -85.1913188 -85.2407628 -84.9174223 -85.4921552 -85.3104836 -85.049088 -85.1835402	Holmes Holmes Holmes Jackson Jackson Jackson Jackson Jackson Jackson Jackson
Potential Client Potential Client	211 North O 301 J Harvey 1892 Pollard 1508 Skeltor 30.7826925 30.8862997 30.883522 30.7871369 30.7274138 30.9818492 30.6946383 30.7154702 30.835746 30.9646305	klahoma St, I / Etheridge, E Harris Rd, B I St, Ponce D -85.3777074 -85.1635406 -85.1913188 -85.2407628 -85.910188 -85.921552 -85.3104836 -85.0240908 -85.0240908 -85.0690959	Holmes Holmes Holmes Jackson Jackson Jackson Jackson Jackson Jackson Jackson Jackson
Potential Client Potential Client	211 North O 301 J Harvey 1892 Pollard 1508 Skeltor 30.7826925 30.8862997 30.883522 30.7871369 30.7274138 30.9781492 30.6946383 30.7154702 30.835746 30.9646305 30.8882441	klahoma St, I / Etheridge, E Harris Rd, B St, Ponce D -85.3777074 -85.1635406 -85.1913188 -85.2407628 -85.407628 -85.407628 -85.4074223 -85.4074296	Holmes Holmes Holmes Jackson Jackson Jackson Jackson Jackson Jackson Jackson Jackson Jackson
Potential Client Potential Client	211 North O 301 J Harvey 1892 Pollard 1508 Skeltor 30.7826925 30.8862997 30.883522 30.7871369 30.7274138 30.9818492 30.6946383 30.7154702 30.835746 30.9646305 30.8882441 30.9526846	klahoma St, I / Etheridge, E Harris Rd, B S1, Ponce D -85.3777074 -85.1635406 -85.1913188 -85.49174223 -85.4921552 -85.3104836 -85.304836 -85.304908 -85.1835402 -85.1674296 -85.4717545	Holmes Holmes Holmes Jackson Jackson Jackson Jackson Jackson Jackson Jackson Jackson
Potential Client Potential Client	211 North O 301 J Harvey 1892 Pollard 1508 Skeltor 30.7826925 30.7871369 30.7274138 30.6946383 30.7154702 30.885746 30.9846305 30.8882441 30.9526846 30.8526893	klahoma St, I / Etheridge, E Harris Rd, B St, Ponce D -85.3777074 -85.1635406 -85.1913188 -85.2407628 -85.407628 -85.407628 -85.407628 -85.407525 -85.3104836 -85.024908 -85.1674296 -85.4171545 -85.065483	Holmes Holmes Holmes Jackson Jackson Jackson Jackson Jackson Jackson Jackson Jackson Jackson Jackson Jackson
Potential Client Potential Client	211 North O 301 J Harvey 1892 Pollard 1508 Skeltor 30.7826925 30.8852297 30.883522 30.7871369 30.7274138 30.9818492 30.6946383 30.7154702 30.835746 30.9646305 30.8852481 30.9526846 30.6526893	klahoma St, I F Etherldge, E F Etherldge, E Harris Rd, B St, Ponce D -85.377074 -85.1635406 -85.1635406 -85.2407628 -85.5104386 -85.5104436 -85.5104436 -85.5104436 -85.6164568 -85.6643688	Holmes Holmes Holmes Jackson Jackson Jackson Jackson Jackson Jackson Jackson Jackson Jackson Jackson Jackson
Potential Client Potential Client	211 North O 301 J Harvey 1892 Pollard 1508 Skeltor 30.7826925 30.8862997 30.883522 30.7871369 30.7274138 30.9818492 30.6346383 30.7154702 30.8852461 30.98526846 30.8526893 30.6326937 30.7829705	klahoma SI, I / Etheridge, E Harris Rd, B s St, Ponce D -85:377074 -85:1633406 -85:1913188 -85:2407628 -85:1913188 -85:4921522 -85:3104836 -85:1833402 -85:1833402 -85:1833402 -85:1833402 -85:183400 -85:183400	Holmes Holmes Holmes Jackson Jackson Jackson Jackson Jackson Jackson Jackson Jackson Jackson Jackson Jackson
Potential Client Potential Client	211 North O 301 J Harve; 1892 Pollard 1508 Skeltor 30.782692 30.8862997 30.883522 30.787149 30.787149 30.747138 30.7154702 30.638746 30.638648 30.7154702 30.835746 30.954634 30.38526846 30.8526847 30.8526937 30.7829705 30.7829705	klahoma St, I, y Etheridge, F Harris Rd, B St, Ponce D 485.377074 485.1633406 485.191188 485.2407628 485.32407628 485.32407628 485.32407628 485.3104836 485.0240908 485.1674296 485.0690999 485.1674296 485.0690999 485.0690499 485.0690499 485.0690499 485.0694368 485.068458 485.068458 485.068458 485.0884588 485.0884588 485.0884588 485.0884588 485.088	Holmes Holmes Holmes Jackson Jackson Jackson Jackson Jackson Jackson Jackson Jackson Jackson Jackson Jackson Jackson Jackson Jackson Jackson
Potential Client Potential Client	211 North O 301 J Harvey 1892 Pollard 1508 Skeltor 30.7826925 30.8862997 30.883522 30.7871369 30.7274138 30.9724138 30.97154702 30.885246 30.9646305 30.882441 30.9526846 30.8526893 30.6326937 30.7829705	klahoma SI, I / Etheridge, E Harris Rd, B s St, Ponce D -85:377074 -85:1633406 -85:1913188 -85:2407628 -85:1913188 -85:492152 -85:3104836 -85:1833402 -85:1833402 -85:1833402 -85:183402 -8	Holmes Holmes Holmes Jackson Jackson Jackson Jackson Jackson Jackson Jackson Jackson Jackson Jackson Jackson
Potential Client Potential Client	211 North O 301 J Harvy 1892 Pollard 1508 Skeltor 30.782692 30.8862997 30.883522 30.7871369 30.774138 30.981342 30.6946383 30.9318492 30.6346383 30.383746 30.93646393 30.383746 30.3838248 30.3838248 30.3838248 30.3838248 30.3828249 30.9285204 30.9285204	klahoma St, I, Uetheridge, E Harris Rd, B Harris Rd, B St, Ponce D 453.377074 -85.1635406 -85.2407628 -85.2407628 -85.2407628 -85.3104836 -85.0240908 -85.1835402 -85.063483 -85.065483 -85.055483 -85	Holmes Holmes Holmes Jackson Jackson Jackson Jackson Jackson Jackson Jackson Jackson Jackson Jackson Jackson Jackson Jackson Jackson
Potential Client Potential Client	211 North O 301 J Harvey 1892 Pollard 1508 Skeltor 30.7826925 30.8862997 30.782135 30.7871369 30.7274138 30.7154702 30.3837447 30.39514702 30.3837441 30.9526846 30.8582684 30.8582684 30.59526849 30.582594 30.592594 30.582594 30.592594 30.582594 30.582594 30.592594 30.582594 30.592594 30.592594 30.592594 30.592594 30.592594 30.592594 30.592594 30.592594 30.592594 30.592594 30.592594 30.592594 30.592594 30.59259595 30.592595959595959595959595959595959595959	klahoma St, I, V P Eheridge, F Harris Rd, B St, Ponce D 35.377074 485.1635406 -85.1913188 -85.2407628 -84.9174223 -85.2407628 -85.3104836 -85.0204908 -85.1835402 -85.069059 -85.1674296 -85.069059 -85.0674296 -85.0774296 -85.0674296 -85.074446 -85.067446 -85.067446 -85.067446 -85.067446 -85.067446 -85.067446 -85.067446 -85.067446 -85.067446 -85.067446 -85.067446 -85.067446 -85.067446 -85.067446 -85.067446 -85.07466 -85.07466	Holmes Holmes Holmes Jackson Jackson Jackson Jackson Jackson Jackson Jackson Jackson Jackson Jackson Jackson Jackson Jackson Jackson Jackson
Potential Client Potential Client	211 North O 301 J Harvy 1892 Pollard 1508 Skeltor 30.7826925 30.8862997 30.883522 30.777138 30.981842 30.6946383 30.71274138 30.918462 30.9484635 30.9484635 30.9484635 30.9484635 30.9484635 30.9484635 30.9484635 30.9484635 30.9484635 30.9484635 30.948455 30.9485244 30.9582649 30.9285244 30.8522632 30.8622132 30.8627132 30.8627132	kiahoma St, I, UEheridge, F, Harris Rd, B (Harris Rd, B St, Ponce D -85.3777074	Holmes Holmes Holmes Jackson Jackson Jackson Jackson Jackson Jackson Jackson Jackson Jackson Jackson Jackson Jackson Jackson Jackson Jackson Jackson
Potential Client Potential Client	211 North O 301 J Harvey 1892 Pollard 1508 Skeltor 30.782692 30.8862997 30.885222 30.7871369 30.7274138 30.9318492 30.6346303 30.9318492 30.6346305 30.8382441 30.9326846 30.5326893 30.6326937 30.7829705 30.787	klahoma St, I, P. Etheridge, E, Harris Rd, B St, Ponce D = 85.3777074 = 85.3777074 = 85.377074 = 85.371074 = 85.371074 = 85.371074 = 85.371074 = 85.371074 = 85.371074 = 85.024908 = 85.2870741 = 85.2765951 = 85.277595	Holmes Holmes Holmes Jackson Jackson Jackson Jackson Jackson Jackson Jackson Jackson Jackson Jackson Jackson Jackson Jackson Jackson Jackson
Potential Client Potential Client	211 North O 301 J Harwy 1892 Pollard 1508 Skeltor 30.8862997 30.885295 30.9871369 30.981492 30.9741389 30.914633 30.931492 30.946433 30.3715470 30.935646 30.956269 30.956269 30.952629 30.952729 30.955729 30.955729 30	klahoma St, I, U Etheridge, E Harris Rd, B St, Ponce D 453.377074 485.1633406 485.377074 485.1633406 485.492152 485.3104326 485.042098 485.1674296 485.1674296 485.1674296 485.1674296 485.1674296 485.1674296 485.1674296 485.1674296 485.1674296 485.1674297 485.167477 485.167477 485.167477 485.167477 485.1674777 485.16	Holmes Holmes Holmes Jackson
Potential Client Potential Client	211 North O 301 J Harvy 1892 Pollard 1508 Skeltor 30.782692 30.8862997 30.88322 30.7871369 30.774138 30.981342 30.6946383 30.9318492 30.6346383 30.931849 30.93526846 30.93626947 30.9828204 30.93626949 30.9285204 30.9362949 30.9285204 30.9362949 30.9285204 30.9362499 30.9285204 30.9362499 30.936249 30.936449 30.936449 30.936449 30.936449 30.936449 30.95	klahoma St, I, P. Etheridge, E, Harris Rd, B S3, 770074 - 85, 3770074 - 85, 3770074 - 85, 3770074 - 85, 377074 - 85, 377	Holmes Holmes Holmes Jackson Jackson Jackson Jackson Jackson Jackson Jackson Jackson Jackson Jackson Jackson Jackson Jackson Jackson Jackson Jackson Jackson Jackson
Potential Client Potential Client	211 North O 301 J Harvey 1892 Pollard 1508 Skeltor 30.7826925 30.8862997 30.7821625 30.885522 30.6846383 30.7154702 30.9318492 30.6346383 30.7154702 30.8382441 30.9526846 30.8582683 30.6326937 30.7822705 30.582949 30.9526849 30.9526846 30.85821342 30.9526846 30.85871340 30.9526846 30.85871340 30.952684630.9526846 30.9526846 30.952686 30.952686 30.952686 30.956	klahoma St, I, P. Efteridge, E, P. Efteridge, E, eS. 3777074 - eS. 3777074 - eS. 3777074 - eS. 377074 - eS. 37407423 - eS. 42407628 - eS. 4240768 - eS. 42	Holmes Holmes Holmes Jackson
Potential Client Potential Client	211 North O 301 J Harvey 1892 Pollard 1508 Skeltor 30.7826925 30.8862997 30.883522 30.7871369 30.7871369 30.7871369 30.981842 30.981842 30.981842 30.981857 30.9828461 30.9828461 30.9828461 30.9828504 30.9828504 30.9828504 30.88271304 30.882149 30.98271304 30.882149 30.98271304 30.882149 30.982149 30.982149 30.982149 30.982149 30.982149 30.982149 30.982149 30.982149 30.982149 30.982149 30.982149 30.9940748 30.9940748 30.98149749 30.98149749 30.98149749 30.9940748 30.9940748 30.98149749 30.9940748 30.9940748	klahoma St, I, UEheridge, F, Harris Rd, B (Harris Rd, B SS, Pronce D SS, Pronce D	Holmes Holmes Holmes Jackson
Potential Client Potential Client	211 North O 301 J Harvey 1892 Pollard 1508 Skeltor 30.782692 30.8862997 30.885222 30.7871369 30.7274138 30.931842 30.6346383 30.9318492 30.6346305 30.7154702 30.8882441 30.9526349 30.9526	klahoma St, I, P. Etheridge, E, Harris Rd, B St, Ponce D es5, 3777074 es5, 3770747 es5, 3770747 es5, 3740762 es5, 3740762 es5, 3740762 es5, 3740762 es5, 3740762 es5, 3740762 es5, 3740762 es5, 3740762 es5, 374076 es5, 374076	Holmes Holmes Holmes Jackson
Potential Client Potential Client	211 North O 301 J Harvy 1892 Pollard 1508 Skeltor 30.8862997 30.887252 30.871369 30.971369 30.971369 30.971369 30.97141 30.952646 30.952646 30.8882441 30.952646 30.8882441 30.952646 30.8526937 30.9526349 30.9285244 30.8526349 30.9285244 30.8526349 30.9285244 30.8526349 30.9285244 30.8526349 30.9285244 30.8526349 30.9285244 30.852732 30.852739 30.9285244 30.852739 30.9285244 30.852739 30.9285244 30.852739 30.9285244 30.852739 30.9285244 30.852739 30.9285244 30.852739 30.9285244 30.9285244 30.9285244 30.9285244 30.9285244 30.9285244 30.9285244 30.9285244 30.9295644 30.832439 30.9376447 30.937647 30.	klahoma St, I, U Etheridge, E Harris Rd, B St, Ponce D 85.377074 485.1633406 485.377074 485.1633406 485.191188 485.492152 485.3104326 485.0649059 485.1674296 485.1674296 485.1674296 485.1674296 485.1674296 485.1674296 485.1674296 485.1674296 485.1674296 485.1674296 485.1674296 485.1674296 485.1674297 485.167457 485.1674575 485.0549212 485.0549212 485.0549212 485.0549212 485.1768752 485.1768752 485.1768752 485.0549212 485.1768752 485.0429418 485.1768752 485.0429418 485.1768752 485.0429418 485.1768752 485.0429418 485.1768752 485.0429418 485.1768752 485.0429418 485.1768752 485.0429418 485.1768752 485.0429418 485.1768752 485.0429418 485.1768752 485.0429418 485.1768752 485.0429418 485.1768752 485.0429418 485.1768752 485.0429418 485.1768752 485.0429418 485.1768752 485.0429418 485.1768752 485.0429418 485.0	Holmes Holmes Holmes Jackson
Potential Client Potential Client	211 North O 301 J Harvey 301 J Harvey 303 J Harvey 30, 782692 30, 7827438 30, 7827438 30, 7871369 30, 774138 30, 981842 30, 6946383 30, 981849 30, 981849 30, 981849 30, 981849 30, 981849 30, 981849 30, 982849 30, 982844 30, 992844 30, 9928444 30, 9928444 30, 992844444444444444444444444444444444444	klahoma St, I, L P. Etheridge, E, B. Harris Rd, B S, S. PRONCE D. 485.3777074 485.1633406 485.1913188 485.4027628 485.1913188 485.4027628 485.1913188 485.4027628 485.1417145 485.0629059 485.1674296 485.1417145 485.0629059 485.1417145 485.0629059 485.1417145 485.0629059 485.1417145 485.1429418 485.0629428 485.0629428 485.0629428 485.0629428 485.0629428 485.0629428 485.0629428 485.0629428 485.0629428 485.0629428 485.0629428 485.0629428 485.0629428 485.0629428 485.0629428 485.0629428 485.0629428 485.062944 485.0629428 485.0629428 485.062944 485.0629428 485.062944 485.062944 485.062944 485.0629428 485.062944 485.0629428 485.062944 485.0629428 485.062948 485.06294	Holmes Holmes Holmes Jackson
Potential Client Potential Client	211 North O 301 J Harvey 301 J Harvey 303 J Harvey 30, 782692 30, 7827438 30, 7827438 30, 7871369 30, 774138 30, 981842 30, 6946383 30, 981849 30, 981849 30, 981849 30, 981849 30, 981849 30, 981849 30, 982849 30, 982844 30, 992844 30, 9928444 30, 9928444 30, 992844444444444444444444444444444444444	klahoma St, I, P. Etheridge, E, Harris Rd, B St, R, Ponce D 455.3777074 485.1633406 485.3770747 485.103118 485.402152 485.101248 485.1024908 485.1024908 485.1024908 485.1024908 485.1024908 485.1024908 485.1024908 485.1024908 485.1024908 485.1024908 485.1024908 485.1024908 485.002904	Holmes Holmes Holmes Jackson
Potential Client Potential Client	211 North O 301 J Harwy 1892 Pollard 1508 Skeltor 30.8862997 30.885295 30.871369 30.981492 30.971389 30.971418 30.974633 30.97147 30.985749 30.952684 30.952684 30.952684 30.9526354 30.952635455555	klahoma St, I, P. Efteridge, E, Harris Rd, B St, Pronce D es5, 3777074 - 85, 3777074 - 85, 377074 - 85, 372074 - 85, 372074 - 85, 372074 - 85, 372074 - 85, 372074 - 35, 372	Holmes Holmes Holmes Jackson
Potential Client Potential Client	211 North O 301 J Harvey 1892 Pollard 1508 Skeltor 30.782692 30.8862997 30.885222 30.7871369 30.7274138 30.981842 30.6946305 30.918442 30.6346305 30.7154702 30.8882441 30.9526349 30.95263	klahoma St, I, P. Efteridge, E, Harris Rd, B St, Pronce D es5, 3777074 - 85, 3777074 - 85, 377074 - 85, 372074 - 85, 372074 - 85, 372074 - 85, 372074 - 85, 372074 - 85, 372074 - 35, 372	Holmes Holmes Holmes Jackson
Potential Client Potential Client	211 North O 301 J Harvey 1892 Pollard 1508 Skeltor 30.782692 30.8862997 30.885222 30.7871369 30.7274138 30.981842 30.6946305 30.918442 30.6346305 30.7154702 30.8882441 30.9526349 30.95263	klahoma St, I, P. Etheridge, E, Harris Rd, B, St, Pronce D, es5, 3777074 , es5, 3777074 , es5, 3777074 , es5, 3777074 , es5, 377074 , es5, 276795 , es5, 276795 , es5, 178752 ,	Holmes Holmes Holmes Jackson
Potential Client Potential Client	211 North O 301 J Harvey 1892 Pollard 1508 Skeltor 30.782692 30.8862997 30.885222 30.7871369 30.7274138 30.9818442 30.6946305 30.7154702 30.8887441 30.952646 30.93646305 30.7154702 30.8887441 30.952646 30.952649 30.9285204 30.9526349 30.9525243 30.9526349 30.9526349 30.9526349 30.9526345 30.7326345 30.7326345 30.7326345 30.7326345 30.7326345 30.7326345 30.7326345 30.7326345 30.7326345 30.9526345 30.9526345 30.7326345 30.7326345 30.952634530.9526345 30.952634530.9526345 30.952634530.9526345 30.95263455555555555555555555555555555555555	klahoma St, I, P. Etheridge, E, Harris Rd, B, St, Pronce D, es5, 3777074 , es5, 3777074 , es5, 3777074 , es5, 3777074 , es5, 377074 , es5, 276795 , es5, 276795 , es5, 178752 ,	Holmes Holmes Holmes Jackson
Potential Client Potential Client	211 North O 301 J Harwy 1892 Pollard 1508 Skeltor 30.8862997 30.885295 30.8872597 30.8872597 30.9814492 30.9814492 30.9314492 30.9314492 30.9314492 30.9314492 30.9314492 30.9314492 30.9314492 30.9312449 30.9312449 30.9312449 30.931249 3	klahoma St, I, U etheridge, E Harris Rd, B St, Ponce D ets 3777074 485.1633406 485.3770744 485.1633406 485.4207628 484.9174223 485.0407628 485.1833402 485.0407628 485.1833402 485.064968 485.1833407 485.1833407 485.183407 485.183407 485.183407 485.2897074 485.2895103 485.0643688 485.2895104 485.269511 485	Holmes Holmes Holmes Jackson
Potential Client Potential Client	211 North O 301 J Harwy 1892 Pollard 1508 Skeltor 30.8862997 30.885295 30.8872597 30.8872597 30.9814492 30.9814492 30.9314492 30.9314492 30.9314492 30.9314492 30.9314492 30.9314492 30.9314492 30.9312449 30.9312449 30.9312449 30.931249 3	kiahoma St, I, PEnteridge, E, PEnteridge, E, 85.3777074 - 85.3777074 - 85.377074 - 85.377074 - 85.371074 - 85.492155 - 85.492155 - 85.107428 - 85.28704 - 85.28704 - 85.28704 - 85.2765911 - 85.2765911 - 85.2765911 - 85.2765911 - 85.2115943 - 85.2115943 - 85.2885402 - 85.288540 - 85.2885402 - 85.28	Holmes Holmes Holmes Jackson
Potential Client Potential Client	211 North O 301 J Harwy 1892 Pollard 1508 Skeltor 30.8862997 30.885292 30.871369 30.981492 30.981492 30.941633 30.9318492 30.941630 30.952684 30.952684 30.952684 30.952684 30.952684 30.952684 30.952684 30.952684 30.952634 30.9555524 30.955554 30.955554 30.955554 30.955554 30.955554 30.955554 30.955554 30.955554 30.955554 30.955554 30.955554 30.955554 30.955554 30.955554 30.955554 30.95555454 30.95555454 30.95555454 30.95555454 30.95555454 30.95555454 30.95555454555555555555555555555555555555	kiahoma St, I, PEnteridge, E, PEnteridge, E, 85.3777074 - 85.3777074 - 85.377074 - 85.377074 - 85.371074 - 85.492155 - 85.492155 - 85.107428 - 85.28704 - 85.28704 - 85.28704 - 85.2765911 - 85.2765911 - 85.2765911 - 85.2765911 - 85.2115943 - 85.2115943 - 85.2885402 - 85.288540 - 85.2885402 - 85.28	Holmes Holmes Holmes Jackson
Potential Client Potential Client	211 North O 301 J Harwy 1892 Pollard 1508 Skeltor 30, 782692 30, 8862997 30, 885297 30, 885297 30, 873159 30, 7871369 30, 7882491 30, 7882491 30, 782149 30, 7829149 30, 7829149 30, 782149 30, 7829149 30, 7829149 30, 782149 30, 782149	klahoma St, I, P. Ehenidge, E. Harris Rd, B. St, R. Ponce D. 485.3777074 . 485.1633406 . 485.1717074 . 485.101318 . 485.101318 . 485.101318 . 485.1014836 . 485.1014836 . 485.1014836 . 485.1014836 . 485.1014836 . 485.1014836 . 485.1014836 . 485.1014836 . 485.1014836 . 485.1014936 . 485.101496 . 485.1	Holmes Holmes Holmes Jackson
Potential Client Potential Client	211 North O 301 J Harwy 1892 Pollard 1508 Skeltor 30.7826925 30.8862997 30.885222 30.7871369 30.7274138 30.9818422 30.6946305 30.7274138 30.9818442 30.6946305 30.7154702 30.8882441 30.952646 30.952646 30.952646 30.952649 30.9285204 30.952649 30.9285204 30.952646 30.952647 30.954646 30.952646 30.952646 30.952646 30.952646 30.952646 30.952646 30.952646 30.952647 30.656673 30.656673 30.883793 30.883773 30.883793 30.883793 30.883773 30.8877575 30.877757575757575757575757575757575757575	kiahoma St, I, U Etheridge, E Harris Rd, B St, Ponce D S5, 3770704 455, 1633406 455, 3770744 455, 1633406 455, 142125 455, 142125455, 142125 455, 142155 455, 142155455, 142155 455, 142155 455, 142155455, 142155 455, 1421555455, 142155 455, 14215556455, 1421556 455, 142155656455, 142155665656565656565656565656565656565656	Holmes Holmes Holmes Jackson
Potential Client Potential Client	211 North O 301 J Harwy 1892 Pollard 1508 Skeltor 30.8862997 30.885222 30.7871369 30.7220922 30.6971369 30.727138 30.638240 30.93140 30.93140 30.93140 30.93140 30.93140 30.83526 30.8882441 30.9352634 30.8352637 30.8352637 30.832439 30.632937 30.832439 30.832439 30.832439 30.832439 30.832439 30.9460748 30.832439 30.931264 30.371344 30.931264 30.37424086 30.9324074 30.37424086 30.93240748 30.37424086 30.93240748 30.37424086 30.93240748 30.37424086 30.93240748 30.37424086 30.37424086 30.37424086 30.37424086 30.37424086 30.37424086 30.37424086 30.37424086 30.37424086 30.37440829 30.744082930.7440829 30.7440829 30.7440829 30.7440829 30.7440829 3	klahoma St, I, Vertheright St,	Holmes Holmes Holmes Jackson
Potential Client Potential Client	211 North O 301 J Harvey 301 J Harvey 301 J Harvey 301 J Harvey 303 J Harvey 30, 782692 30, 8826997 30, 882697 30, 88372 30, 3083742 30, 3083742 30, 3083742 30, 3083742 30, 3083742 30, 3083742 30, 3083742 30, 3083743 30, 3083743 30, 3083743 30, 3083743 30, 3083743 30, 3083743 30, 3083743 30, 3083743 30, 3084374 30, 30847572 30, 3084374 30, 308474 30, 30847474 30, 308474 30, 30847474 30, 30847474 30, 30847474 30, 30	klahoma St, I, L PEnchique, E, Petheridge, E, B S-3777074 - 485.1633406 - 485.3777074 - 485.1633406 - 485.3770744 - 485.1633406 - 485.4921552 - 485.4921552 - 485.1674269 - 485.1674269 - 485.1674269 - 485.1674269 - 485.1674269 - 485.1674269 - 485.1674269 - 485.1674269 - 485.1674276 - 485.486877 - 485.1674276 - 485.486877 - 485.54846877 - 485.54844175 - 485.24844175 - 485.2484375 - 485.448475 - 485.448	Holmes Holmes Holmes Jackson
Potential Client Potential Client	211 North O 201 J Harvey 1892 Pollard 1508 Skeltor 30.8862997 30.885292 30.871369 30.9814492 30.944638 30.91741 30.93574 30.93574 30.93574 30.93574 30.93574 30.93574 30.93574 30.93574 30.93574 30.93574 30.93574 30.93574 30.93574 30.93574 30.93574 30.93784 30.93784 30.93784 30.93784 30.93784 30.93784 30.93784 30.93784 30.73134 30.93784 30.73134 30.93784 30.73134 30.93784 30.73134 30.833783 30.73134 30.833783 30.73134 30.833783 30.93282 30.73134 30.833783 30.93282 30.73134 30.835782 30.73134 30.83783 30.73134 30.83782 30.73134 30.83782 30.73134 30.83782 30.73134 30.83782 30.73134 30.83782 30.73134 30.83782 30.73134 30.83782 30.73134 30.83782 30.73134 30.83782 30.73134 30.83782 30.73134 30.83782 30.73134 30.83782 30.73134 30.83782 30.73134 30.83782 30.73134 30.83782 30.73134 30.83782 30.73134 30.83782 30.73134 30.83782 30.73134 30.83782 30.73134 30.83783 30.93144 30.83782 30.73144 30.832783 30.93144 30.83144 30.832783 30.832783 30.93144 30.8327837 30.93144 30.832783 30.93144 30.8327837 30.9314437 30.	kiahoma St, I, P. Etheridge, E, Harris Rd, B S. 3770074 485.1633406 485.3770074 485.1633406 485.3770074 485.1633406 485.1833402 485.1833402 485.1833402 485.083495 485.1833402 485.083495 485.083444 485.083495 485.083444 485.083495 485.083444 485.083495 485.083444 485.083495 485.083444 485.083495 485.083444 485.083495 485.083444 485.083495 485.083444 485.083495 485.083444 485.083495 485.083444 485.083495 485.083444 485.083495 485.083444 485.083495 485.083444 485.083495 485.083455 485.083455 485.083455 485.0834555 485.0834555 485.08345555 485.0834555555555555555555555555555555555555	Holmes Holmes Holmes Jackson
Potential Client Potential Client	211 North O 301 J Harwy 1892 Pollard 1508 Skelfor 30.7826925 30.8862997 30.887222 30.67871369 30.77871369 30.77871369 30.7874138 30.9814633 30.3715470 30.9814633 30.3715470 30.882441 30.954646 30.954630 30.882441 30.954646 30.882644 30.954646 30.882644 30.9562949 30.9562949 30.9562949 30.9562949 30.9562949 30.9567134 30.9567134 30.9567134 30.9567134 30.95672931 30.947672 30.7789129 30.7480829 30.7481406 30.939249 30.7481406 30.939249 30.7481406 30.939249 30.7481406 30.939249 30.7481406 30.939249 30.7481406 30.939249 30.7481406 30.939249 30.7481406 30.939249 30.7481406 30.939249 30.7481406 30.939249 30.7481406 30.939249 30.7481406 30.939249 30.7481406 30.939249 30.7481406 30.939249 30.7481406 30.939249 30.7481406 30.939249 30.7481406 30.939249 30.758140 30.9382429 30.758140 30.9382429 30.758140 30.8383743 30.858522 30.767159 30.9582129 30.554633 30.751593 30.951219	klahoma St, I, L PEnteridge, E, PEnteridge, E, S 95.3777074 485.1633406 485.1913188 485.2407628 485.1913188 485.2407628 485.1913188 485.242152 485.1913188 485.042918 485.042918 485.042918 485.042918 485.042408 485.042408 485.042408 485.042408 485.176875 485.2487074 485.18511593 485.042818 485.042818 485.042918 485.18551128 485.1855132 485.3288402 484.9586077 485.3288402 485.3288402 485.3288402 485.3288402 485.3288402 485.3288402 485.3288402 485.3288402 485.3288402 485.3288402 485.3288402 485.3288402 485.3288402 485.3288402 485.3288402 485.3329841 485.1153356 485.3329841 485.1153356 485.3329841 485.1153356 485.3329841 485.1153356 485.3329841 485.1153356 485.3329841 485.133356 485.3329841 485.133356 485.3329841 485.133356 485.3329841 485.133356 485.3329841 485.133356 485.3329841 485.133356 485.3329841 485.133356 485.3329841 485.133356 485.3329841 485.133356 485.3329841 485.133356 485.3329841 485.133356 485.3329841 485.332941 485.334941 485.334941 485.334941 485.334941 485.342941 485.342941 485.342941 485.342941 485.342941 49	Holmes Holmes Holmes Jackson
Potential Client Potential Client	211 North O 201 J Harvey 1892 Pollard 1508 Skeltor 30.8862997 30.88522 30.7871369 30.981492 30.931492 30.931492 30.931492 30.931492 30.931492 30.93262937 30.9326393 30.932639 30.93	klahoma St, I, Le Harris Rd, B Harris Rd, B St, ST, Pronce D St, ST, Pronce D St, ST, Pronce D St, ST, Pronce D St, ST, ST, ST, ST, ST, ST, ST, ST, ST, ST	Holmes Holmes Holmes Jackson
Potential Client Potential Client	211 North O 301 J Harwy 1892 Pollard 1508 Skeltor 30, 782692 30, 8862997 30, 8862997 30, 78271369 30, 78271369 30, 7871369 30, 7871369 30, 7871369 30, 7871369 30, 7871369 30, 7871369 30, 7871369 30, 788240 30, 788440 30, 788440 30, 7889139 30, 7840829 30, 7840	klahoma St, İ, P. Elheridge, E. Harris Rd, B. Harris Rd, B. St, P. Ponce D. 85.3777074 485.1633406 485.191188 485.201728 485.191188 485.201728 485.191188 485.201728 485.1014296 485.4171545 485.0629099 485.1674296 485.4171545 485.0629099 485.1674296 485.4171545 485.0629059 485.1674296 485.4171545 485.0629439 485.062443 485.062443 485.062443 485.1115943 485.0429818 485.1115943 485.0429818 485.1115343 485.0429818 485.1115343 485.052885402 484.992075 485.1988177 485.2988140 485.51881217 485.21885402 484.992075 485.51881217 485.21885402 484.992075 485.5188127 485.219813 485.5188217 485.5188127 485.5188127 485.5188127 485.5188127 485.5188127 485.5188127 485.5188127 485.5188127 485.5188127 485.5188127 485.5188127 485.5188127 485.51882107 485.5188217 485.5189207 485.51402057 485.5198027 485.51198027 485.5189207 485.51198027 485.51198027 485.51198027 485.51198027 485.5189207 485.5189207 485.51198027 485.5189207 485.51198027 485.51198027 485.51198027 485.51198027 485.51198027 485.51198027 485.51198027 485.51115942 485.5115952 485.5115952 485.5115952 485.5115952 485.5115952 485.5115952 485.5115952 485.5115952 485.5115952 485.5115952 485.5115952 485.5115952 485.5115952 485.5115	Holmes Holmes Holmes Jackson
Potential Client Potential Client	211 North O 301 J Harvey 301 J Harvey 301 J Harvey 305 J Harvey 30, 782692 30, 8862997 30, 7827438 30, 7827438 30, 981842 30, 6946305 30, 715740 30, 931842 30, 6346305 30, 931842 30, 931842 30, 931842 30, 931842 30, 931842 30, 931842 30, 931842 30, 931842 30, 931842 30, 931843 30, 9318443 30, 9318445 30, 931845 30,	klahoma St, I, Vertherman St, I, Vertheridge, E, Vertheridge, E, Vertheridge, E, Sel 3777074 - 485.1633406 - 485.3770744 - 485.1633406 - 485.4207628 - 485.42017628 - 485.42017628 - 485.42017628 - 485.42017628 - 485.42017628 - 485.42017628 - 485.42017628 - 485.42017628 - 485.42017628 - 485.42017628 - 485.42017628 - 485.42017628 - 485.42017628 - 485.4201762 - 485.4201762 - 485.4201763 - 485.420176 - 485.485.420176 - 485.485.420176 - 485.485.420176 - 485.485.420176 - 485.4	Holmes Holmes Holmes Jackson
Potential Client Potential Client	211 North O 301 J Harwy 1892 Pollard 1508 Skeltor 30, 8262997 30, 8262997 30, 8362997 30, 83724 30, 9314492 30, 931244 30, 931244 30, 931244 30, 9312408 30, 93124	kiahoma Si, I, Verthering Si, Petheridge, E, Vertheridge, E, Seb, Sar770704, 485, 1635406, 485, 3770744, 485, 1635406, 485, 3740744, 485, 1635406, 485, 49174223, 485, 3740744, 485, 4849174223, 485, 374074, 485, 484917423, 485, 484917423, 485, 484917423, 485, 48491744, 485, 486877, 484, 49568697, 485, 51287074, 485, 51287074, 485, 51287074, 485, 51287174, 485, 51288124, 485, 51288142, 485, 51288142, 485, 51288142, 485, 51288142, 485, 51288142, 485, 51288142, 485, 51288142, 485, 51288142, 485, 51288142, 485, 51288127, 485, 51288127, 485, 51288127, 485, 51288127, 485, 51288127, 485, 5128127, 485, 5128127, 485, 5128127, 485, 5128127, 485, 5128127, 485, 5128127, 485, 5128127, 485, 5121823, 485, 5121842, 485, 5128127, 485, 5128127, 485, 5128127, 485, 5128127, 485, 5121822, 52, 201042, 485, 5128127, 485, 5128127, 485, 5128127, 485, 5128127, 485, 5128127, 485, 5128127, 485, 5128127, 485, 512122, 52, 3231192, 22, 484, 92735, 243, 425, 51225, 25, 5123129, 22, 484, 92735, 243, 92735, 243, 92754, 253, 212152, 243, 92754, 253, 212152, 243, 92754, 253, 212152, 243, 92754, 253, 227615, 243, 2115942, 244, 927562, 244, 927562, 244, 927562, 244, 927562, 244, 927562, 243, 92757, 253, 299715, 253, 212142, 252, 22054, 253, 22054, 253, 22054, 253, 22054, 253, 22054, 253, 22054, 253, 22054, 253, 22054, 253, 22054, 253, 22056, 22056, 253, 22056, 253, 22056, 22056, 22056, 253, 22056, 2205	Holmes Holmes Holmes Jackson
Potential Client Potential Client	211 North O 301 J Harwy 1892 Pollard 1508 Skelfor 30.782692 30.8862997 30.885222 30.67871369 30.774138 30.981542 30.6946383 30.95146383 30.67154702 30.8852484 30.956464 30.956646 30.956646 30.956646 30.9562499 30.9562499 30.9562499 30.9562499 30.9562499 30.956249 30.956249 30.956249 30.956249 30.956249 30.956249 30.956249 30.956249 30.956249 30.957644 30.9571344 30.9571344 30.9571344 30.9571344 30.9571344 30.9571344 30.9571344 30.9571344 30.9571344 30.9571344 30.9571344 30.9571344 30.9571344 30.957134	kiahoma St, I, P. Eherdique, E. Harris Rd, B. S. 3770074 - 85.3770074 - 85.3770074 - 85.3770074 - 85.1913188 - 85.4921525 - 85.1074296 - 85.1074376 - 85.1074377 - 85.20745 - 85.20745 - 85.20745 - 85.20142 - 85.20142 - 85.107457 - 85.20142 - 85.2014 - 85.20	Holmes Holmes Holmes Jackson
Potential Client Potential Client	211 North O 201 J Harvey 1892 Pollard 1508 Skeltor 30.862997 30.885297 30.887252 30.772149 30.9814492 30.944633 30.9317439 30.9317439 30.9317439 30.9317439 30.9317439 30.9317439 30.932639 30.932634 30.832639 30.832639 30.932634 30.832639 30.932634 30.832639 30.932634 30.832439 30.932634 30.832439 30.932634 30.832439 30.932634 30.832439 30.932634 30.832439 30.932634 30.7317134 30.832439 30.932634 30.7317134 30.832439 30.932634 30.7317134 30.832439 30.932634 30.7317134 30.832439 30.932634 30.7317134 30.832439 30.932634 30.7317134 30.833749 30.932634 30.7317134 30.833749 30.734134 30.833749 30.734134 30.83782 30.735134 30.832743 30.932634 30.735134 30.932634 30.932634 30.932634 30.932634 30.932634 30.735134 30.932634 30.932634 30.932634 30.932634 30.932634 30.932634 30.932634 30.93274 30.932634 30.9327474 30.9327474 30.9327474 30.9327474 30.9327474 30.9327474 30.9327474 30.9327474 30.9327474 30.9327474 30.9327474 30.932747474 30.9327474	kiahoma Si, I, P. Ehenidge, E. Harris Rd, B. S. 3770074 485.1633406 485.3770074 485.1633406 485.3770074 485.1633406 485.1833402 485.193188 485.20162 485.10164 485.100164 485.10000000000000000000000000000	Holmes Holmes Holmes Jackson
Potential Client Potential Client	211 North O 301 J Harwy 1892 Pollard 1508 Skeltor 30, 782692 30, 8862997 30, 8862997 30, 873125 30, 8862997 30, 7871369 30, 7872150 30, 7821370 30, 78	klahoma St, I, L PEnteridge, E, P Barris Rd, B S, S, Pronce D S, SJ, 777074 85, 1633406 85, 3777074 85, 1633406 85, 121423 85, 121433 85, 12145	Holmes Holmes Holmes Jackson
Potential Client Potential Client	211 North O 201 J Harvey 1892 Pollard 1508 Skeltor 30.862997 30.88322 30.7871369 30.981492 30.981492 30.931492 30.931492 30.931492 30.931492 30.931492 30.93262 30.93	kiahoma Si, I, Karana Si, I, Karana Si, I, Karana Si, I, Karana Si, Si Si, Charana Si, Si Si, Charana Si, Si	Holmes Holmes Holmes Jackson
Potential Client Potential Client	211 North O 301 J Harwy 1892 Pollard 1508 Skeltor 30, 782692 30, 8862997 30, 8862997 30, 873125 30, 8862997 30, 7871369 30, 7872150 30, 7821370 30, 78	kiahoma Si, I, Karana Si, I, Karana Si, I, Karana Si, I, Karana Si, Si Si, Charana Si, Si Si, Charana Si, Si	Holmes Holmes Holmes Jackson

Mills Church	Church
Mount Ararat Church Mount Cello Church	Church Church
Mount Olive Church	Church
Mount Olive Church	Church
Mount Olive Church	Church
Mount Zion Church New Bethel Church	Church Church
New Hope Church	Church
New Hope Church	Church
New Hope Church	Church Church
New Salem Church New Union Church	Church
Newhome Church	Church
Oak Grove Church	Church
Pebble Hill Church	Church Church
Pilgrim Rest Church Pilgrim Rest Church	Church
Pine Ridge Church	Church
Piney Grove Church	Church
Pittman Hill Church Pleasant Grove Church	Church Church
Pleasant Grove Church Pleasant Hill Church	Church
Pleasant Ridge Church	Church
Poplar Springs Church	Church
Post Oak Church	Church Church
Providence Church Rocky Grove Church	Church
Saint Mark Church	Church
Saint Marys Church	Church
Saint Michael Church	Church
Saint Paul Church Saint Phillips Church	Church Church
Saint Rose Church	Church
Salem Church	Church
Salem Church	Church
Sand Ridge Church Sapp Church	Church Church
Scott Church	Church
Shady Grove Church	Church
Shady Grove Church	Church
Shiloh Church Spring Hill Church	Church Church
Sunnyside Church	Church
Tabernacle Church	Church
Union Hill Church	Church
United Church Welcome Church	Church Church
White Pond Church	Church
Wildwood Church	Church
Chipola Junior College	College
Campellton-Graceville Hospital Jackson Hospital	Hospital Hospital
Northwest Florida State Hospital	Hospital
Sunland Mariana Cox Medical Services Center	Hospital
Alford Elementary School	School
Alliance School Raptist Rible Institute	School
Alliance School Baptist Bible Institute Bethlehem School	School School School
Baptist Bible Institute	School
Baptist Bible Institute Bethlehem School Buckhorn School Caniehead School	School School School School
Baptist Bible Institute Bethlehem School Buckhorn School Canlehead School Cedar Pond School	School School School School School
Baptist Bible Institute Bethlehem School Buckhorn School Caniehead School Cedar Pond School Central School	School School School School
Baptist Bible Institute Bethlehem School Buckhorn School Caniehead School Cedar Pond School Central School Chertokee School Chetakee School	School School School School School School
Baptist Bible Institute Bethlehem School Buckhorn School Caniehead School Cedar Pond School Central School Cherokee School Cottage Hill School Cottage Liementary School	School School School School School School School School
Baptist Bible Institute Bethlehem School Buckhor School Caniehead School Cedar Pond School Central School Central School Cottage Hill School Cottage Hill School	School School School School School School School School School
Baptist Bible Institute Bethlehem School Buckhorn School Caniehead School Cedar Pond School Central School Cherokee School Cottage Hill School Cottage Liementary School	School School School School School School School School
Baptist Bible Institute Bethlehem School Buckhor School Caniehead School Central School Central School Cherokee School Cottage Hill School Cottage Hill School Cottondale Elementary School Country Training School Dozier Training School Dozier Training School	School School School School School School School School School School School
Baptist Bible Institute Bethlehem School Buckhorn School Caniehead School Cedar Pond School Central School Cherokee School Cottondale Elementary School Cottondale High School Cottondale High School Dozier Training School Paith Baptist Church School Faith Baptist Church School	School School School School School School School School School School School School School School
Baptist Bible Institute Bethlehem School Buckhor School Caniehead School Cedar Pond School Central School Central School Cottondale Eiementary School Cottondale High School Couttory Training School Dozier Training School Faith Baptist Church School Fork of the Creeks School Fork M Giosen Elementary School	School School School School School School School School School School School School School School
Baptist Bible Institute Bethlehem School Buckhor School Caniehead School Ceatar Pond School Central School Central School Cottage Hill School Cottage Hill School Cottondale Elementary School County Training School Dozier Training School Dozier Training School Faith Baptist Church School Fork of the Creeks School Frank M Golson Elementary School Graceville Film School	School School School School School School School School School School School School School School
Baptist Bible Institute Bethlehem School Buckhor School Caniehead School Central School Central School Central School Cottage Hill School Cottage Hill School Coutondale Elementary School Coutry Training School Dozier Training School Dozier Training School Farkt M Gitson Elementary School Graceville Elementary School Graceville High School Grand Ridge High School	School School School School School School School School School School School School School School School School School School School
Baptist Bible Institute Bethlehem School Buckhorn School Caniehead School Central School Central School Central School Cottondale High School Cottondale High School County Training School Dozier Training School Dozier Training School Frank M Golson Elementary School Graceville High School Graceville High School Graceville High School Graceville High School Grand Ridge High School	School School
Baptist Bible Institute Bethlehem School Buckhorr School Caniehead School Cedar Pond School Central School Cherokee School Cottage Hill School Cottondale Elementary School Cottondale High School County Training School Outer Training School Faith Baptist Church School Faith Baptist Church School Farak M Glosson Elementary School Graceville High School Graceville High School Graceville High School Hasty Pond School Hasty Pond School	School School School School School School School School School School School School School School School School School School School
Baptist Bible Institute Bethlehem School Buckhorn School Caniehead School Cedar Pond School Central School Central School Cottage Hill School Cottondale Elementary School Cottondale High School Dozier Training School Dozier Training School Faith Baptist Church School Faith Baptist Church School Fork of the Creeks School Fork of the Creeks School Gracewille High School Gracewille High School Gracewille High School Masty Pond School Hasty Pond School Jackson County Adult Education Division Kings School	School School
Baptist Bible Institute Bethlehem School Buckhor School Caniehead School Central School Central School Central School Cottage Hill School Cottage Hill School Couttondale Elementary School Couttondale High School Dozier Training School Dozier Training School Fork of the Creeks School Fork of the Creeks School Fork of the Creeks School Graceville Elementary School Graceville Elementary School Graceville High School Grand Ridge High School Hasty Pond School Hasty Pond School Jackson County Adult Education Division Kings School Jackson County Adult Education Division	School School
Baptist Bible Institute Bethlehem School Buckhorn School Caniehead School Central School Central School Central School Cottondale Elementary School Cottondale High School Cottondale High School Dozier Training School Dozier Training School Fraith Baptist Church School Frak Haptist Church School Frak M Golson Elementary School Graceville High School Graceville High School Hasty Pond School Hope School Jackson County Adult Education Division Kings School Liberty Hill School	School School
Baptist Bible Institute Bethlehem School Buckhorr School Caniehead School Cedar Pond School Central School Cherokee School Cottage Hill School Cottondale Elementary School County Training School Outer Training School Dozier Training School Parkb Agtist Church School Fark M Glossn Elementary School Graceville Hijl School Graceville Hijl School Graceville Hijl School Graceville Hijl School Hasty Pond School Jackson County Adult Education Division Kings School Liberty Hill School Liberty Hill School	School School
Baptist Bible Institute Bethlehem School Buckhorn School Caniehead School Central School Central School Central School Cottondale Elementary School Cottondale High School Cottondale High School Dozier Training School Dozier Training School Fraith Baptist Church School Frak Haptist Church School Frak M Golson Elementary School Graceville High School Graceville High School Hasty Pond School Hope School Jackson County Adult Education Division Kings School Liberty Hill School	School School
Baptist Bible Institute Bethlehem School Buckhor School Caniehead School Central School Central School Cottage Hill School Cottage Hill School Cottondale Elementary School Coutny Training School Dozier Training School Dozier Training School Dozier Training School Fork of the Creeks School Fork of the Creeks School Fork of the Creeks School Graceville Elementary School Graceville Elementary School Graceville Elementary School Graceville Bible School Hasty Pond School Hasty Pond School Jackson County Adult Education Division Kings School Liberty Hill School Long Branch School Long Wanch School	School School
Baptist Bible Institute Bethlehem School Buckhor School Caniehead School Central School Central School Central School Cottage Hill School Cottondale Elementary School Cottondale High School Dozier Training School Dozier Training School Fraith Baptist Church School Frak Haptist Church School Frank M Golson Elementary School Graceville High School Graceville High School Graceville High School Graceville High School Basty Pond School Hope School Jackson County Adult Education Division Kings School Liberty Hill School Liberty Hill School Liberty Hill School Liberty Hill School Liberty Hill School Liberty Hill School Long Branch School Long Isranch School	School School
Baptist Bible Institute Bethlehem School Buckhorr School Caniehead School Central School Central School Cottage Hill School Cottage Hill School Cottondale Elementary School County Training School County Training School Dozier Training School Dozier Training School Fark M Glosson Elementary School Graceville Hijl School Graceville Hijl School Graceville Hijl School Graceville Hijl School Hasty Pond School Jackson County Adult Education Division Kings School Liberty Hill School Liberty Hill School Liberty Hill School Liberty Hill School Long Branck School Long Branck School Long Branck School Majone High School Majone High School	School School
Baptist Bible Institute Bethlehem School Buckhor School Caniehead School Central School Central School Central School Cottage Hill School Cottondale Elementary School Cottondale High School Dozier Training School Dozier Training School Fraith Baptist Church School Frak Haptist Church School Frank M Golson Elementary School Graceville High School Graceville High School Graceville High School Graceville High School Basty Pond School Hope School Jackson County Adult Education Division Kings School Liberty Hill School Liberty Hill School Liberty Hill School Liberty Hill School Liberty Hill School Liberty Hill School Long Branch School Long Isranch School	School School
Baptist Bible Institute Bethlehem School Buckhorn School Caniehead School Central School Central School Central School Cottondale Eigenetary School Cottondale Eigenetary School Cottondale Eigenetary School County Training School Dozier Training School Dozier Training School Frank M Golson Elementary School Graceville Eigenstary School Graceville High School Hasty Pond School Hape School Jackson County Adult Education Division Jackson County Adult Education Division Liberty Hill School Liberty Hill School Liberty Hill School Long Branch School Long Branch School Angenola School Majona School Majona High School Marianan High School Marianan Middle School Marianan Middle School Marianan Middle School Marianan Middle School Marianan Middle School Mardes Academy	School School
Baptist Bible Institute Bethlehem School Buckhor School Caniehead School Central School Central School Central School Cottage Hill School Cottondale Elementary School Cottondale High School Dozier Training School Dozier Training School Dozier Training School Farik Haptist Church School Fork of the Creeks School Fork of the Creeks School Graceville High School Graceville High School Graceville High School Graceville High School Hasty Pond School Hope School Jackson County Adult Education Division Kings School Liberty Hill School Liberty Hill School Liberty Hill School Longview School Longview School Magnonia School Magnonia School Marianan High School Marianan High School Marianan High School Marianan School Marianan School Marianan School Marianan School Marianan High School Marianan School	School School
Baptist Bible Institute Bethlehem School Buckhorn School Caniehead School Central School Central School Central School Cottondale Eigenetary School Cottondale Eigenetary School Cottondale Eigenetary School County Training School Dozier Training School Dozier Training School Frank M Golson Elementary School Graceville Eigenstary School Graceville High School Hasty Pond School Hape School Jackson County Adult Education Division Jackson County Adult Education Division Liberty Hill School Liberty Hill School Liberty Hill School Long Branch School Long Branch School Angenola School Majona School Majona High School Marianan High School Marianan Middle School Marianan Middle School Marianan Middle School Marianan Middle School Marianan Middle School Mardes Academy	School School
Baptist Bible Institute Bethlehem School Buckhor School Caniehead School Central School Central School Central School Cottondale Eiementary School Cottondale High School County Training School Dozier Training School Dozier Training School Fark M Glossn Elementary School Graceville High School Graceville High School Graceville High School Graceville High School Graceville High School Hasty Pond School Jackson County Adult Education Division Kings School Liberty Hill School Liberty Hill School Liberty Hill School Liberty Kings School Magnon Lishool Magnon School Marianna High School Pape School Paper School Papar Spring School	School School
Baptist Bible Institute Bethlehem School Buckhorn School Caniehead School Caniehead School Central School Central School Cottandale Elementary School Cottondale High School Cottondale High School Cottondale High School Cottondale High School Cotter School Frank M Galson Elementary School Graceville High School Graceville School Hope School Liberty High School Marianna High School Marianna High School Marianna High School Mariana High School Mariana High School Mariana High School Mordes Academy Mount Tabor School Popar Popar School Popar Popa	School School
Baptist Bible Institute Bethlehem School Buckhor School Caniehead School Central School Central School Central School Cottage Hill School Cottondale Elementary School Cottondale High School Dozier Training School Dozier Training School Pork of the Creeks School Farik Maptist Church School Farak Magnet School Graceville High School Graceville High School Graceville High School Graceville High School Graceville High School Hasty Pond School Hasty Pond School Hasty Pond School Liberty Hill School Liberty Hill School Liberty Hill School Liberty Hill School Magnet High School Magnet High School Magnet High School Magnet School Long Branch School Magnet School Magnet Hill School Marianna High School Marianna High School Marianas Hill School Marianas Hill School Marianas Hill School Plesast Hill School	School School
Baptist Bible Institute Bethlehem School Buckhorn School Caniehead School Caniehead School Central School Central School Cottandale Elementary School Cottondale High School Cottondale High School Cottondale High School Cottondale High School Cotter School Frank M Galson Elementary School Graceville High School Graceville School Hope School Liberty High School Marianna High School Marianna High School Marianna High School Mariana High School Mariana High School Mariana High School Mordes Academy Mount Tabor School Popar Popar School Popar Popa	School School
Baptist Bible Institute Bethlehem School Buckhor School Caniehead School Central School Central School Central School Cottondale Eimentary School Cottondale High School Cottondale High School Coutry Training School Dozier Training School Dozier Training School Fark M Glosson Elementary School Graceville High School Graceville High School Graceville High School Graceville High School Graceville High School Hasty Pond School Hasty Pond School Jackson County Adult Education Division Kings School Libter y Hill School Libter y Hill School Libter y Hill School Majone High School Majone High School Majone High School Majone High School Majone High School Majone School Majone School Majone School Majone School Paesant Hill School Paesant Hill School Papal School Papal School School School Papal School School Number 2 Shilb Aschool School School School School	School School
Baptist Bible Institute Bethlehem School Buckhor School Caniehead School Central School Central School Central School Cottondale Elementary School Cottondale High School Cottondale High School Dozier Training School Dozier Training School Faith Baptist Church School Frak M Golson Elementary School Graceville High School Graceville High School Graceville High School Graceville High School Graceville High School Graceville High School Hope School Jackson County Adult Education Division Kings School Litte Rocky Creek School Litte Rocky Creek School Luberty Hill School Luberty Hill School Luberty Hill School Luberty Hill School Long Branch School Magnolia School Magnolia School Marianna High School Marianna High School Marianan High School Mordes Academy Mount Tabor School Piesant Hill School Piesant Hill School Popar School School Number 2 Shiloh School School School	School School
Baptist Bible Institute Bethlehem School Buckhor School Caniehead School Central School Central School Cottage Hill School Cottage Hill School Cottage Hill School Cottage Hill School Dozier Training School Dozier Training School Park Haptist Church School Fark M Gölson Elementary School Graceville High School Graceville High School Graceville High School Graceville High School Hasty Pond School Hasty Pond School Jackson County Adult Education Division Kings School Liberty Hill School Liberty Hill School Liberty Hill School Liberty Hill School Majone High School Majone High School Majone High School Marianna Hidb School Marianna Hidb School Marianna High School Marianna Hill School Mort Tabor School Pepas Anti School Pepas Anti School School Number 2 Schiol School School Number 2 Shioh School Senedas High School	School School
Baptist Bible Institute Bethlehem School Buckhor School Caniehead School Central School Central School Central School Cottondale Elementary School Cottondale High School Cottondale High School Dozier Training School Dozier Training School Faith Baptist Church School Frak M Golson Elementary School Graceville High School Graceville High School Graceville High School Graceville High School Graceville High School Graceville High School Hope School Jackson County Adult Education Division Kings School Litte Rocky Creek School Litte Rocky Creek School Luberty Hill School Luberty Hill School Luberty Hill School Luberty Hill School Long Branch School Magnolia School Magnolia School Marianna High School Marianna High School Marianan High School Mordes Academy Mount Tabor School Piesant Hill School Piesant Hill School Popar School School Number 2 Shiloh School School School	School School
Baptist Bible Institute Bethlehem School Buckhorn School Caniehead School Caniehead School Central School Central School Central School Cottodale High School Frank M Golson Elementary School Graceville Elementary School Graceville High School Graceville High School Hope School Jackson County Adult Education Division Jackson County Adult Education Division Longview School Marianna Middle School Poplar School Saint Johns School Sonol Namer Z Shiolh School Sint Johns	School School
Baptist Bible Institute Bethlehem School Buckhor School Caniehead School Caniehead School Central School Central School Central School Cottage Hill School Cottage Hill School Cottage Hill School Cottage Hill School Cottage Kip School Cottage Kip School Cottage Kip School Frank M Golson Elementary School Gracewille High School Lowg Branch School Magnolia School Magnolia School Marianan High School Marianan High School Marianan High School School School Number 2 Schiol School School Number 2 Snich School S	School School
Baptist Bible Institute Bethlehem School Buckhorn School Caniehead School Caniehead School Central School Central School Central School Cottodale High School Frank M Golson Elementary School Graceville Elementary School Graceville High School Graceville High School Hope School Jackson County Adult Education Division Jackson County Adult Education Division Longview School Marianna Middle School Poplar School Saint Johns School Sonol Namer Z Shiolh School Sint Johns	School School

Other	
	Community Support Organization
	Community Support Organization Community Support Organization
Other	Community Support Organization
Other Other	Community Support Organization Community Support Organization
Other	Community Support Organization
	Community Support Organization Community Support Organization
	Community Support Organization
	Community Support Organization
	Community Support Organization Community Support Organization
Other	Community Support Organization
	Community Support Organization Community Support Organization
	Community Support Organization
	Community Support Organization
	Community Support Organization Community Support Organization
Other	Community Support Organization
	Community Support Organization Community Support Organization
	Community Support Organization
	Community Support Organization
	Community Support Organization Community Support Organization
Other	Community Support Organization
	Community Support Organization Community Support Organization
	Community Support Organization
	Community Support Organization
	Community Support Organization Community Support Organization
Other	Community Support Organization
	Community Support Organization Community Support Organization
	Community Support Organization
Other	Community Support Organization
	Community Support Organization Community Support Organization
Other	Community Support Organization
	Community Support Organization
	Community Support Organization Community Support Organization
Other	Community Support Organization
	Community Support Organization Community Support Organization
Other	Community Support Organization
Other	Community Support Organization Institution of Higher Education
Medic	al or Healthcare Provider
Medic	al or Healthcare Provider
	al or Healthcare Provider al or Healthcare Provider
	l (k-12)
	l (k-12)
	l (k-12) l (k-12)
Schoo	l (k-12)
	l (k-12) l (k-12)
	l (k-12)
	l (k-12)
	l (k-12) l (k-12)
Schoo	l (k-12)
	I (k-12) Institution of Higher Education
	l (k-12)
Schoo	l (k-12)
	l (k-12) l (k-12)
	I (K-12)
Schoo	l (k-12)
	l (k-12) l (k-12)
	l (k-12)
Schoo	l (k-12)
	l (k-12) l (k-12)
	l (k-12)
	l (k-12)
Schoo	
Schoo Schoo	
Schoo Schoo Schoo Schoo	i (k-12) i (k-12)
Schoo Schoo Schoo Schoo Schoo	l (k-12) l (k-12) l (k-12)
Schoo Schoo Schoo Schoo Schoo Schoo	i (k-12) i (k-12)
Schoo Schoo Schoo Schoo Schoo Schoo Schoo Schoo	(k-12)   (k-12)   (k-12)   (k-12)   (k-12)   (k-12)   (k-12)
Schoo Schoo Schoo Schoo Schoo Schoo Schoo Schoo Schoo	(k-12)   (k-12)   (k-12)   (k-12)   (k-12)   (k-12)   (k-12)   (k-12)
Schoo Schoo Schoo Schoo Schoo Schoo Schoo Schoo Schoo	(k-12)   (k-12)   (k-12)   (k-12)   (k-12)   (k-12)   (k-12)
Schoo Schoo Schoo Schoo Schoo Schoo Schoo Schoo Schoo Schoo Schoo Schoo	(k-12)   (k-12)
Schoo Schoo Schoo Schoo Schoo Schoo Schoo Schoo Schoo Schoo Schoo Schoo	( (6.12) ( (6.1
Schoo Schoo Schoo Schoo Schoo Schoo Schoo Schoo Schoo Schoo Schoo Schoo Schoo	( (c.12) ( (c.12)
Schoo Schoo Schoo Schoo Schoo Schoo Schoo Schoo Schoo Schoo Schoo Schoo Schoo Schoo Schoo	( [(-12) ( [(-1
Schoo Schoo Schoo Schoo Schoo Schoo Schoo Schoo Schoo Schoo Schoo Schoo Schoo Schoo Schoo Schoo Schoo Schoo Schoo Schoo	( (6.12) ( (6.1
Schoo Schoo	( (4.2) ( (
Schoo Schoo	( (4.2) ( (
Schoo Schoo	( (c.12) ( (c.1
Schoo Schoo	( (4.2) ( (

Potential Client	30.6851939	-85.2388162	Jackson
Potential Client	30.7699154	-85.3138183	Jackson
Potential Client	30.6957491	-85.1627039	Jackson
Potential Client Potential Client	30.6185272 30.7210272	-85.1121452 -85.3060396	Jackson Jackson
Potential Client	30.9754635	-85.0888185	Jackson
Potential Client	30.9568528	-85.2399317	Jackson
Potential Client	30.9451853	-85.3879877	Jackson
Potential Client	30.7832483	-85.2824296	Jackson
Potential Client Potential Client	30.8501893 30.9129637	-85.0354825 -85.4879874	Jackson Jackson
Potential Client	30.7457496	-85.307429	Jackson
Potential Client	30.6729717	-85.2396493	Jackson
Potential Client	30.8818535	-85.5574315	Jackson
Potential Client	30.8699108	-84.9921486	Jackson
Potential Client	30.7582492	-85.2418735 -85.3199274	Jackson
Potential Client Potential Client	30.6640828 30.8529669	-85.3199274 -85.4390974	Jackson Jackson
Potential Client	30.6799161	-85.3404834	Jackson
Potential Client	30.7615823	-85.4210404	Jackson
Potential Client	30.6565828	-85.2360377	Jackson
Potential Client	30.8829664	-85.3038199	Jackson
Potential Client Potential Client	30.6776931 30.9654634	-85.0385343 -85.2660431	Jackson Jackson
Potential Client	30.8396337	-85.5077084	Jackson
Potential Client	30.9301871	-85.1013181	Jackson
Potential Client	30.7307477	-85.0165911	Jackson
Potential Client	30.9346313	-85.1502078	Jackson
Potential Client	30.7929702	-85.2493741	Jackson
Potential Client Potential Client	30.8954651 30.9060199	-85.4057647 -85.4382649	Jackson Jackson
Potential Client	30.9000199	-85.4074321	Jackson
Potential Client	30.9304644	-85.3032649	Jackson
Potential Client	30.6099161	-84.9793644	Jackson
Potential Client	30.7638023	-84.9788133	Jackson
Potential Client	30.7246383	-85.3860398	Jackson
Potential Client	30.8185232	-84.9921478	Jackson Jackson
Potential Client Potential Client	30.7268606 30.6760272	-85.4254844 -85.2821497	Jackson
Potential Client	30.6590821	-85.001033	Jackson
Potential Client	30.6799144	-84.8874205	Jackson
Potential Client	30.9782414	-85.0329845	Jackson
Potential Client	30.899909	-85.4560426	Jackson
Potential Client Potential Client	30.9096301 30.7518582	-85.536043 -84.9779798	Jackson Jackson
Potential Client	30.7921368	-84.9779798	Jackson
Potential Client	30.6851939	-85.2382606	Jackson
Potential Client	30.8315786	-85.0271487	Jackson
Potential Client	30.667416	-85.4088168	Jackson
Potential Client	30.7799134	-85.0443703	Jackson
Potential Client Potential Client	30.8340793 30.96427	-85.17104 -85.50768	Jackson Jackson
Potential Client	30.7863036	-85.2374294	Jackson
Potential Client	30.8274128	-85.1727067	Jackson
Potential Client	30.7685262	-85.2052064	Jackson
Potential Client Potential Client	30.697416 30.6210272	-85.3999283 -85.1363125	Jackson Jackson
Potential Client	30.9565725	-85.5179882	Jackson
Potential Client	30.8079693	-85.3382633	Jackson
Potential Client	30.8699115	-85.2027077	Jackson
Potential Client	30.9601849	-85.3535433	Jackson
Potential Client Potential Client	30.9340759 30.8812994	-85.037706 -85.0110381	Jackson Jackson
Potential Client	30.6596383	-85.3157606	Jackson
Potential Client	30.8143574	-85.1110387	Jackson
Potential Client	30.7926921	-85.3724297	Jackson
Potential Client	30.7932477	-85.3668742	Jackson
Potential Client Potential Client	30.7743597 30.7621379	-85.2427072 -85.2602071	Jackson Jackson
Potential Client	30.7085253	-84.9268664	Jackson
Potential Client	30.9437973	-85.2854874	Jackson
Potential Client	30.7851926	-85.2413184	Jackson
Potential Client	30.9635166	-85.5046549	Jackson
Potential Client Potential Client		-85.5068773 -85.0179793	Jackson Jackson
Potential Client		-85.1940906	Jackson
Potential Client		-85.1893715	Jackson
Potential Client	30.7801928	-85.2390961	Jackson
Potential Client		-85.0182612	Jackson
Potential Client Potential Client		-85.1102073 -85.1638151	Jackson Jackson
Potential Client	30.714916		Jackson
Potential Client		-85.3510414	Jackson
Potential Client	30.8113021	-85.4565968	Jackson
Potential Client	30.7129714		Jackson
Potential Client		-85.1643749	Jackson
Potential Client Potential Client		-85.2368738	Jackson Jackson
Potential Client		-85.2518738 -85.2354868	Jackson
Potential Client		-85.2013175	Jackson
Potential Client		-85.1360394	Jackson
Potential Client		-85.0363137	Jackson
Potential Client		-85.1874285 -85.1360383	Jackson
Potential Client Potential Client		-85.1360383 -85.2152067	Jackson Jackson
Potential Client		-85.2696523	Jackson
Potential Client		-85.2532628	Jackson
Potential Client	30.9487956	-85.4535434	Jackson
Potential Client		-84.9418666	Jackson
Potential Client Potential Client		-84.9218663 -85 1599307	Jackson Jackson
Potential Client Potential Client		-85.1599307 -85.3474309	Jackson Jackson
Potential Client		-83.3474309	Jackson
Potential Client	30.8935216	-85.1463182	Jackson
Potential Client	30.8812983	-85.5168758	
Potential Client			lackson
	3094 Indian C		
Potential Client		street, Marianna Street, Maria	

Jackson County Learning Center Graceville Branch Jackson County Health Dept Graceville Dept Sneads Dept Dental Clinic Jackson County Health Signature Healthcare Nursing Pavillon at Chipola Marianna Health & Rehab Signature Healthcare North Florida Pediatrics Women's Healthcare of the Panhandle Sunland Marianna Cox Medical Center Sunland center FAC I Marianna NW Florida Regional Jackson Sheriff Marianna Police Sneads Police Marianna Fire Dept Jackson County Fire Dept Blue Creek Church Eureka Church Galilee Church Good Hope Church Hawkins Lane Church Humility Church Humility Church Lake Mystic Church Poley Branch Church Rock of Will Church Saint Luke Church Saint Stenhens Church Victory Temple Liberty County Health Dept Liberty Sheriff Liberty County Fire Dept Liberty County Fire Dept Bass River Airpark Citrus Hedging Ranch Airport Flying B Ranch Airport HCA-Raulerson Hospital Heliport Indian Hammock Airport Okeechobee County Airport Paxton Airport River Acres Airpor River Oak Airport Sunniland Ranch Airport Sunset Strip Airpark The Mulgrew Ranch Airport Big Lake Church of Christ Brethren Church Church of God Church of God by Faith Church of Our Saviour Church of the Nazarene First Baptist Church First Baptist Church of Basinger First Missionary Baptist Church Fountain of Life Church Oakview Baptist Church Okeechobee Christian Church Okeechobee Church of Christ Okeechobee Missionary Baptist Church Peace Lutheran Church Sacred Heart Catholic Church Treasure Island Baptist Church United Pentecostal Church Victory Baptist Church Okeechobee County Clerk's Office - Criminal Fort Drum Volunteer Fire Department Station 3 Okeechobee County Fire Rescue Okeechobee Fire Department Treasure Island Fire Department Station 2 Raulerson Hospital Okeechobee Correctional Institution Heartland Library Cooperative Okeechobee County Library Adams School Basinger School Brown High School Central Elementary School Florida School for Boys North Elementary School Okeechobee 5th/6th Grade Center Okeechobee Adult Education Center Okeechobee High School Okeechobee Rehabilitation Facility Okeechobee South Elementary School Sunrise Private School of Okeechobee Okeechobee County Sheriff's Office South Florida Water Management District Pumping Station 133 Indian River State College Okeechobee County Health Dept Florida Community Health Center Florida Community Pediatric Gateway Medical Group Waters Edge Dermatology Lake Shore Urology Tim Ioannides MD Suncoast Medical Equipment Professional Respiratory Home care Lincare, INC Northwest Florida Community Hospital Heliport Orange Hill Airport Pate Lake Seaplane Base Redhead Airport

Library Library Health Provider/Facility Public Housing Public Housing Sheriff Police Police Fire Fire Church Health Provider/Facility Sheriff Fire Fire Airport Church Court Fire Fire Fire Fire Hospita Institution Library Schoo School Sheriff Water/Waste College Health Provider/Facility Airport Airport Airport Airport

Library Library Health Provider/Facility Health Provider/Eacility Health Provider/Facility Health Provider/Facility Health Provider/Facility Public Housing Public Housing Sheriff Police Police Fire Fire Other Community Support Organization Health Provider/Facility Sheriff Fire Fire Other Government Facility Other Community Support Organization Other Government Facility Public Safety Entity Public Safety Entity Public Safety Entity Public Safety Entity Medical or Healthcare Provider Other Government Facility Library School (k-12) Other Institution of Higher Education School (k-12) Other Institution of Higher Education School (k-12) School (k-12) Public Safety Entity Other Government Facility Okeechobee Campus Health Provider/Facility Health Provider/Facility Health Provider/Facility Health Provider/Facility Health Provider/Facility Health Provider/Facility Health Provider/Eacility Health Provider/Facility Health Provider/Facility Health Provider/Facility Other Government Facility Other Government Facility Other Government Facility

Potential Client 2925B Ontimist Dr. Maria Jackson 29256 Optimist Dr, Maria Jackson 5314 Brown St, Graceville Jackson 3045 4th St, Marianna Jackson 951 Prim Ave, Ste 16, Gr: Jackson Potential Client Potential Client Potential Client Potential Client 8021 Old Spanish Trail, S Jackson 3028-B 4th St, Marianna Jackson 4487 Lafayette St, Marian Jackson Potential Client Potential Client Potential Client 2600 Forest Glen Trail, M Jackson Potential Client Potential Client 4294 3rd Ave, Marianna Jackson 4295 5th Ave, Marianna Jackson 1083 Sanders Ave Potential Client Jackson Potential Client 4316 5th Ave Marianna Jackson 4298 5th Ave, Marianna Jackson 3641 Conally Dr, Mariann Jackson Potential Client Potential Client Potential Client 3700 Williams Drive, Mar Jackson 2912 Albert St, Marianna Jackson 5302 Brown St, Graceville Jackson 4012 Lafayette st, Marian Jackson Potential Client Potential Client Potential Client 2890 Greet St, Marianna Jackson 2033 3rd Ave, Sneads Jackson 4225 Quinton St, Mariann Jackson Potential Client Potential Client Potential Client Potential Client 4487 Lafavette St. Marian Jackson 30.3682525 -84.700745 30.2335312 -85.0246376 30.5646385 -84.9018622 Potential Client Liherty Potential Client Liberty Potential Client Liberty Potential Client 30.2649206 -84.7440777 Liberty Potential Client 30 5296386 -84 845472 Liberty Liberty 30.2435309 -85.0557489 Potential Client Potential Client 30.282975 -85.041027 Liberty Potential Client 30.3935299 -84.9735271 Liberty Potential Client Potential Client -84.8154716 -84.9046402 Liberty 30.5221385 30.569083 Potential Client 30.4410295 -84.9732496 Liberty Potential Client 30 5138066 -84 9710282 Liberty 30.4415851 -84.9710282 Libe 12832 NW Central Ave Bi Liberty Potential Client Potential Client Liberty Potential Client 12499 NW Pogo St. Brist Liberty 1244 NW Virginia G Wea Liberty 10598 SW 8th St, Bristol Liberty Potential Client Potential Client Potential Client 27.3950408 -81.0356208 Okeechobee Potential Client 27.3336547 -80.7358918 Okeechobee Potential Client Potential Client 27 3964302 -80 9203406 Okeechobee Okeechobee 27.2658787 -80.8300606 -80.8328385 Potential Client 27.5422593 Okeechobee Potential Client 27 263101 -80 8495055 Okeechobee 27.3614317 27.3255988 -80.7606146 -81.0283986 Potential Client Okeechobee Potential Client Okeechobee Potential Client 27.2311574 -80.968953 Okeechobee Potential Client 27.3633762 -80.7725594 Okeechobee 27.2344908 -80.9033957 Potential Client Okeechobee Potential Client 27.5983682 -80.8456163 Okeechobee Potential Client 27.232883 -80.832527 Okeechobee Potential Client Potential Client 27.3925411 27.246191 -81.0083981 -80.826874 Okeechobee Okeechobee Potential Client 27.252935 -80.839503 Okeechobee Potential Client 27 246171 -80 831424 Okeechobee 27.246171 27.218723 27.246182 Potential Client -80.83398 Okeechobee Potential Client -80.827006 Okeechobee Potential Client 27.3891 -81.0341 Okeechobee Potential Client 27.2514 -80.8388 Okeechobee 27.2434 27.215502 Potential Client -80.8291 Okeechobee Potential Client -80.835332 Okeechobee Potential Client 27.215838 -80.810774 Okeechobee Okeechobee Potential Client 27.229923 80 829398 27.281738 -80.827835 Potential Client Potential Client 27.264851 -80.836014 Okeechobee Potential Client 27 237147 -80 838663 Okeechobee 27.2087 27.2392 Potential Client -80.7854 Okeechobee Potential Client -80.841 Okeechobee Potential Client 27.2351 -80.8347 Okeechobee Potential Client 27.2453505 -80.8328031 Okeechobee 27.5306608 27.2486246 Potential Client -80.8075618 Okeechobee Potential Client -80.8353043 Okeechobee Potential Client 27.2431759 -80.8272173 Okeechobee Potential Client Potential Client 27.2104702 27.26155 -80.7901255 -80.82953 Okeechobee Okeechobee Potential Client 27.3971 -80,7844 Okeechobee Potential Client 27 228964 -80 83184 Okeechobee 27.2397684 27.3964298 -80.8150603 -81.0247873 Potential Clien Okeechobee Potential Client Okeechobee Potential Client 27.2503236 -80.812838 Okeechobee 27.2372684 27.3036554 27.2772672 Potential Client -80 8356163 Okeechobee -80.8330103 -80.8200604 -80.8431165 Potential Client Okeechobee Potential Client Okeechobee Potential Client 27.2372684 -80.8317273 Okeechobee 27.2364352 27.2678231 -80.8317273 -80.8281161 Potential Client Okeechobee Okeechobee Potential Client Potential Client 27.2422683 -80.8336718 Okeechobee Potential Client 27 2189358 -80 8361719 Okeechobee 27.246157 27.2474013 -80.8333394 -80.8358828 Okeechobee Okeechobee Potential Client Potential Client Potential Client 27.20652 -80.800617 Okeechobee Potential Client 2229 Northwest 9th Aveni Okeechobee Potential Client 1728 NW 9th Ave, Okeer Okeerhobee 308 NW 5th Ave, Okeerh Okeerhobee Potential Client 1100 N Parrott Ave, Okee Okeechobee 1110 N Parrott Ave, Okee Okeechobee 111 NE 19th Drive, Okeer Okeechobee 301 NE 19th, Okeechober Okeechobee Potential Client Potential Client Potential Client 215 NE 19th, Okeechober Okeechobee Potential Client 1796 Hwy 441 N, Okeech Okeechobee 1212 NF Park St, Okeech Okeechobee 1020 N Parrot Ave, Okeer Okeechobee 107 Sw 17th St, Okeecho Okeechobee Potential Client Potential Client Potential Client Potential Client 
 30.7643592
 -85.5418741
 Washington

 30.6585268
 -85.5296509
 Washington

 30.6921352
 -85.7565982
 Washington
 Potential Client Potential Client Potential Client Potential Client 30.4904729 -85.8391001 Washington

Other Government Facility

Critical	Facilities

Sids Strip	Airport
Vosikas Airport	Airport
Abigail Church	Church
Bennet Pond Church Bethel Church	Church
Bethesda Church	Church
Blue Lake Church	Church
Cypress Creek Church	Church
Double Pond Church	Church
Ebenezer Church	Church
Flat Creek Church Gap Pond Church	Church Church
Hard Labor Church	Church
Holmes Creek Church	Church
Lake View Church	Church
Liberty Church	Church
Moss Hill Church	Church
New Bethany Church New Effort Church	Church
New Effort Church New Home Church	Church
New Orange Church	Church
New Prospect Church	Church
Oak Grove Church	Church
Orange Hill Church	Church
Perch Pond Church	Church
Piney Grove Church	Church
Pleasant Grove Church Pleasant Hill Church	Church
Rock Hill Church	Church
Saint Lukes Church	Church
Saint Marys Church	Church
Saint Matthews Church	Church
Salem Church	Church
Shiloh Church	Church
Shiloh Church Sylvania Church	Church
Unity Church	Church
White Oak Church	Church
Northwest Florida Community Hospital	Hospital
Millers Ferry Post Office	Post Office
Brink Hill School	School
Chipley High School	School
Davis School Ebro School	School School
Greenhead School	School
Kate M Smith Elementary School	School
Massalene School	School
New Prospect School	School
Oak Grove School	School
Oakie Ridge School Red Head School	School
Rocky Mount School	School
Roulbac Middle School	School
Saint Joseph School	School
Saint Lukes School	School
Saint Marys School	School
Sand Hill School Union Hill School	School
Vernon School	School
Washington-Holmes Area Vocational Technical Center	School
Washington Rehab & Nursing Center	Health Provider/Facility
Chipley Medical Group	Health Provider/Facility
Family Healthcare of Chipley	Health Provider/Facility
Chipley Washington Sheriff	Public Housing Sheriff
Chipley Police	Police
Washington County Fire Dept	Fire
Sam Mitchell Library Wausau	Library Library
Country Oaks Literacy Center	Library
Florida Highway Patrol	Highway Patrol
- *	• •

Other Government Facility	
Other Government Facility	
Other Community Support Organization	
Other Community Support Organization	
Other Community Support Organization	n
Other Community Support Organization	
Other Community Support Organization	n
Other Community Support Organization	
Other Community Support Organization	
Other Community Support Organization	
Other Community Support Organization	n
Other Community Support Organization	n
Other Community Support Organization	
Other Community Support Organization	
Other Community Support Organization	
Other Community Support Organization Other Community Support Organization	
Other Community Support Organization	
Other Community Support Organization	
Other Community Support Organization	
Other Community Support Organizatio	
Other Community Support Organization	
Medical or Healthcare Provider	
Medical or Healthcare Provider Other Government Facility	
Medical or Healthcare Provider Other Government Facility School (k-12)	
Medical or Healthcare Provider Other Government Facility School (k-12) School (k-12)	
Medical or Healthcare Provider Other Government Facility School (k-12) School (k-12) School (k-12)	
Medical or Healthcare Provider Other Government Facility School (k-12) School (k-12) School (k-12) School (k-12)	
Medical or Healthcare Provider Other Government Facility School (k-12) School (k-12) School (k-12) School (k-12) School (k-12)	
Medical or Healthcare Provider Other Government Facility School (k-12) School (k-12) School (k-12) School (k-12) School (k-12) School (k-12)	
Medical or Healthcare Provider Other Government Facility School (k-12) School (k-12) School (k-12) School (k-12) School (k-12) School (k-12) School (k-12)	
Medical or Healthcare Provider Other Government Facility School (k-12) School (k-12) School (k-12) School (k-12) School (k-12) School (k-12) School (k-12) School (k-12)	
Medical or Healthcare Provider Other Government Facility School (k-12) School (k-12) School (k-12) School (k-12) School (k-12) School (k-12) School (k-12) School (k-12) School (k-12)	
Medical or Healthcare Provider Other Government Facility School (k-12) School (k-12) School (k-12) School (k-12) School (k-12) School (k-12) School (k-12) School (k-12) School (k-12)	
Medical or Healthcare Provider Other Government Facility School (k-12) School (k-12)	
Medical or Healthcare Provider Other Government Facility School (k-12) School (k-12)	
Medical or Healthcare Provider Other Government Facility School (k-2) School (k-2)	
Medical or Healthcare Provider Other Government Facility School (k-12) School (k-12)	
Medical or Healthcare Provider Other Government Facility School (k-12) School (k-12)	
Medical or Healthcare Provider Other Government Facility School (k-12) School (k-12)	
Medical or Healthcare Provider Other Government Facility School (k-12) School (k-12)	
Medical or Healthcare Provider Other Government Facility School (k-12) School (k-12)	
Medical or Healthcare Provider Other Government Facility School (k-12) School (k-12)	
Medical or Healthcare Provider Other Government Facility School (k-12) School (k-12)	
Medical or Healthcare Provider Other Government Facility School (k-12) School (k-12) S	
Medical or Healthcare Provider Other Government Facility School (k-12) School (k-12) S	
Medical or Healthcare Provider Other Government Facility School (k-12) School (k-12) S	
Medical or Healthcare Provider Other Government Facility School (k-12) School (k-12) S	
Medical or Healthcare Provider Other Government Facility School (k-12) School (k-12) S	
Medical or Healthcare Provider Other Government Facility School (k-22) School (k-22) S	
Medical or Healthcare Provider Other Government Facility School (k-12) School (k-12) S	
Medical or Healthcare Provider Other Government Facility School (k-12) School (k-12) S	
Medical or Healthcare Provider Other Government Facility School (k-12) School (k-12) School (k-2) School (k-2) School (k-2) School (k-12) School (k-12) Bchool (k-12) School (k-12) Scho	
Medical or Healthcare Provider           Other Government Facility           School (k-12)	
Medical or Healthcare Provider Other Government Facility School (k-12) School (k-12) S	
Medical or Healthcare Provider Other Government Facility School (k-12) School (k-12) S	
Medical or Healthcare Provider           Other Government Facility           School (k-12)	
Medical or Healthcare Provider Other Government Facility School (k-12) School (k-12) S	
Medical or Healthcare Provider           Other Government Facility           School (k-12)	
Medical or Healthcare Provider Other Government Facility School (k-12) School (k-12) S	

Potential Client	30.8143564	-85.571875	Washington
Potential Client	30.7799131	-85.5977081	Washington
Potential Client	30.6040815	-85.7399312	Washington
Potential Client	30.6390816	-85.6354855	Washington
Potential Client	30.7226902	-85.7507647	Washington
Potential Client	30.6901916	-85.6860418	Washington
Potential Client	30.7446374	-85.5502073	Washington
Potential Client	30.6996382	-85.4332618	
Potential Client	30.6321377	-85.5524288	
Potential Client	30.5757488	-85.7099308	Washington
Potential Client	30.7124158	-85.5168733	Washington
Potential Client	30.5424158	-85.5668729	Washington
Potential Client	30.6751926	-85.6085408	Washington
Potential Client	30.8085234	-85.5593748	Washington
	30.8085234		
Potential Client	30.6926908	-85.7563204 -85.7629873	Washington
Potential Client			Washington
Potential Client	30.5843598	-85.6774303	Washington
Potential Client	30.6649133	-85.8427113	Washington
Potential Client	30.7929659	-85.7549317	Washington
Potential Client	30.7029704	-85.5927075	Washington
Potential Client	30.7026938	-85.479373	Washington
Potential Client	30.7860254	-85.490763	Washington
Potential Client	30.4751954	-85.8404891	Washington
Potential Client	30.6888046	-85.5218732	Washington
Potential Client	30.5763045	-85.5952069	Washington
Potential Client	30.7035259	-85.5924297	Washington
Potential Client	30.657969	-85.8432668	Washington
Potential Client	30.7007466	-85.7202089	Washington
Potential Client	30.7518605	-85.4590958	Washington
Potential Client	30.544916	-85.8349333	Washington
Potential Client	30.7618557	-85,7979881	Washington
Potential Client	30.7288011	-85.778821	Washington
Potential Client	30.8671316	-85.5793758	
Potential Client	30.6201925	-85.7035419	
Potential Client	30.7432478	-85.5993743	Washington
Potential Client	30.6135261	-85.6707636	Washington
Potential Client	30.6135261	-85.8721564	
Potential Client	30.5390805	-85.8721564	Washington
			Washington
Potential Client	30.76519	-85.54271	Washington
Potential Client	30.5435272	-85.8738231	Washington
Potential Client	30.5974148	-85.8110439	Washington
Potential Client	30.7813027	-85.5438188	Washington
Potential Client	30.732412	-85.7888212	Washington
Potential Client	30.4288079	-85.8879902	Washington
Potential Client	30.502972	-85.6707633	Washington
Potential Client	30.7760251	-85.5474299	Washington
Potential Client	30.5135273	-85.6540965	Washington
Potential Client	30.7757443	-85.7693764	Washington
Potential Client	30.6643596	-85.5852072	Washington
Potential Client	30.6474159	-85.482706	Washington
Potential Client	30.4946393	-85.835489	Washington
Potential Client	30.7057494	-85.4585397	Washington
Potential Client	30.7821362	-85.5310409	Washington
Potential Client	30.6693599	-85.5513179	Washington
Potential Client	30.5451938	-85.8349333	Washington
Potential Client	30.7657444	-85.7999326	Washington
Potential Client	30.6951938	-85.4979842	Washington
Potential Client	30.6879693	-85.6954864	Washington
Potential Client	30.6138036	-85.7127087	Washington
Potential Client	30.7743585	-85.5527077	Washington
Potential Client	879 Usery R		Washington
Potential Client	1376 Brickya	rd Rd Chink	Washington
Potential Client	1410 Brickya	rd Rd, Chiple	Washington
Potential Client	1370 Old Bo		
Potential Client		kson Ave Blo	
Potential Client			
		ckson Ave, (	
Potential Client	3560 Roche	vernon	Washington
Potential Client	4288 Dougla	s ⊢erry Rd, C	vvashington
Potential Client	1430 Jackso		
Potential Client	268 Quail Ho		
Potential Client	5872 Hwy 77	, Chipley	Washington
Potential Client	1927 Orange	e Hill Road, C	Washington
Potential Client	3731 Roche		
Potential Client	1607 Second	Ave, Wausa	Washington
Potential Client			
	Iollow Bouleva	rd, Chipley	Washington
Potential Client	Iollow Bouleva		Washington

Title: Florida Rural Broadband Alliance
Easy Grants ID: 7380

							Interconnectio			
Facility Type	Address Line 1	City	State	Zip	Longitude	Latitude	n Available at this Location	Status in Proposed Network	Party Facility is/will be Owned By	Brief Description
Tower (microwave link)			FL		-81.2387	26.4452	Yes	Existing - Leased from Third Party	TowerCo Assets LLC	ASR# 1211556 AGL(m) 106.7
Tower (microwave link)			FL		-81.7734	27.5022	Yes	Existing - Leased from Third Party	American Towers, Inc.	ASR# 1054835 AGL(m) 100.5
Tower (microwave link)			FL		-81.4272	26.7781	Yes	Existing - Leased from Third Party	American Towers, Inc.	ASR# 1021866 AGL(m) 121.9
Tower (microwave link) Tower (microwave link)			FL FL		-81.5305	27.5915	Yes	Existing - Leased from Third Party	Avon Park, City of	ASR# 1249921 AGL(m) 9.1
Tower (microwave link) Tower (microwave link)			FL		-81.8019 -81.3674	27.079 27.2956	Yes Yes	Existing - Leased from Third Party Existing - Leased from Third Party	ClearShot Communications, LLC- Tampa Highlands County BCC	ASR# 1230183 AGL(m) 97.5 ASR# 1252310 AGL(m) 76.2
Tower (microwave link) Tower (microwave link)			FL		-81.3674	27.2956	Yes	Existing - Leased from Third Party	OKEECHOREE CITY FIRE DEPT.	ASR# 1252310 AGL(m) 76.2 ASR# 1241133 AGL(m) 51.8
Tower (microwave link)			FL		-80.8276	27.5594	Yes	Existing - Leased from Third Party	PRODUCE CENTRAL INC.	ASR# 1241155 AGL(m) 51.8 ASR# 1053151 AGL(m) 128
Tower (microwave link)			FL		-81.8594	27.2156	Yes	Existing - Leased from Third Party	SBA Properties. Inc.	ASR# 1028922 AGL(m) 79.2
Tower (microwave link)			FL		-81.3567	27.2133	Yes	Existing - Leased from Third Party	STATE OF FLORIDA, FDLE	ASR# 1033131 AGL(m) 106.7
Tower (microwave link)			FL		-81.8255	27.6322	Yes	Existing - Leased from Third Party	TowerCo Assets LLC	ASR# 1270515 AGL(m) 60.3
Tower (microwave link)			FL		-81.3056	26.7756	Yes	Existing - Leased from Third Party	American Towers, Inc.	ASR# 1040923 AGL(m) 85.4
Tower (microwave link)			FL		-80.6937	27.1509	Yes	Existing - Leased from Third Party	American Towers, Inc.	ASR# 1052320 AGL(m) 92.9
Tower (microwave link)			FL		-81.416	27.494	Yes	Existing - Leased from Third Party	American Towers, Inc.	ASR# 1056777 AGL(m) 150
Tower (microwave link)			FL		-81.9333	27.2297	Yes	Existing - Leased from Third Party	FLORIDA, STATE OF	ASR# 1028767 AGL(m) 88
Tower (microwave link)			FL		-81.1448	26.9756	Yes	Existing - Leased from Third Party	Glades County Sheriff's Office	ASR# 1239820 AGL(m) 85.3
Tower (microwave link)			FL		-80.7858	27.2528	Yes	Existing - Leased from Third Party	South Florida Water Management District	ASR# 1247853 AGL(m) 58.2
Tower (microwave link)			FL		-80.896	26.736	Yes	Existing - Leased from Third Party	South Florida Water Management District	ASR# 1270599 AGL(m) 60.9
Tower (microwave link)			FL		-81.0202	27.5329	Yes	Existing - Leased from Third Party	South Florida Water Management District	ASR# 1261183 AGL(m) 76.2
Tower (microwave link)			FL		-80.9818	26.5142	Yes	Existing - Leased from Third Party	South Florida Water Management District	ASR# 1270585 AGL(m) 60.9
Tower (microwave link)			FL FL		-81.1386	26.8571 27.3137	Yes Yes	Existing - Leased from Third Party	South Florida Water Management District	ASR# 1271294 AGL(m) 58.4
Tower (microwave link) Tower (microwave link)			FL		-81.0255 -85.2053	30.2739	Yes	Existing - Leased from Third Party Existing - Leased from Third Party	South Florida Water Management District AAT Communications	ASR# 1271293 AGL(m) 58.7 ASR# 1240434 AGL(m) 88.4
Tower (microwave link)			FL		-85.2055	30.6945	Yes	Existing - Leased from Third Party	American Towers. Inc.	ASR# 1240454 AGL(m) 88.4 ASR# 1027961 AGL(m) 68.9
Tower (microwave link)			FL		-84.4567	30.5058	Yes	Existing - Leased from Third Party	American Towers, Inc.	ASR# 1027901 AGL(m) 08.9 ASR# 1037990 AGL(m) 76.5
Tower (microwave link)			FL		-85.9172	30.7244	Yes	Existing - Leased from Third Party	American Towers, Inc.	ASR# 1037990 AGL(m) 70.5
Tower (microwave link)			FL		-85.3906	30.7507	Yes	Existing - Leased from Third Party	American Towers, Inc.	ASR# 1044468 AGL(m) 101.4
Tower (microwave link)			FL		-85.3745	30.8953	Yes	Existing - Leased from Third Party	American Towers, Inc.	ASR# 1212163 AGL(m) 106.4
Tower (microwave link)			FL		-85.3997	30.5908	Yes	Existing - Leased from Third Party	American Towers, Inc.	ASR# 1212165 AGL(m) 106.4
Tower (microwave link)			FL		-85.6658	30.4539	Yes	Existing - Leased from Third Party	American Towers, Inc.	ASR# 1220688 AGL(m) 91.4
Tower (microwave link)			FL		-85.0413	30.4537	Yes	Existing - Leased from Third Party	BLOUNTSTOWN COMMUNICATIONS DBAWPHK WYBT	ASR# 1060938 AGL(m) 112
Tower (microwave link)			FL		-84.8124	30.6087	Yes	Existing - Leased from Third Party	Crown Castle USA Inc.	ASR# 1000460 AGL(m) 76.5
Tower (microwave link)			FL		-84.701	30.5936	Yes	Existing - Leased from Third Party	Crown Castle USA Inc.	ASR# 1001542 AGL(m) 76.2
Tower (microwave link)			FL		-84.7106	30.5069	Yes	Existing - Leased from Third Party	FLORIDA GAS TRANSMISSION COMPANY	ASR# 1037252 AGL(m) 76.5
Tower (microwave link)			FL		-85.7217	30.7933	Yes	Existing - Leased from Third Party	FLORIDA, STATE OF	ASR# 1028758 AGL(m) 133
Tower (microwave link)			FL		-84.91	30.4214	Yes	Existing - Leased from Third Party	FLORIDA, STATE OF	ASR# 1028759 AGL(m) 76
Tower (microwave link)			FL		-85.7417	30.92	Yes	Existing - Leased from Third Party	Gray Television Group, Inc.	ASR# 1056648 AGL(m) 554.7
Tower (microwave link) Tower (microwave link)			FL FL		-85.1981 -85.2764	30.115 29.8203	Yes Yes	Existing - Leased from Third Party Existing - Leased from Third Party	Gulf County Emergency Management GULF, COUNTY OF BOARD OF COMMISSION	ASR# 1212449 AGL(m) 76.2 ASR# 1063262 AGL(m) 100.6
Tower (microwave link)			FL		-83.2764	29.8203	Yes	Existing - Leased from Third Party	HARRIS CORPORATION	ASR# 1005202 AGL(m) 100.0 ASR# 1027342 AGL(m) 106.6
Tower (microwave link)			FL		-84.6532	29.8772	Yes	Existing - Leased from Third Party	HARRIS CORPORATION	ASR# 1233619 AGL(m) 106.7
Tower (microwave link)			FL		-85.1364	29,9084	Yes	Existing - Leased from Third Party	HARRIS CORPORATION	ASR# 1233825 AGL(m) 103.6
Tower (microwave link)			FL		-85.2413	30.7854	Yes	Existing - Leased from Third Party	Jackson County School Board	ASR# 1233378 AGL(m) 98.5
Tower (microwave link)			FL		-85.1082	30.7827	Yes	Existing - Leased from Third Party	Marianna Educational Broadcasting Foundation, Inc.	ASR# 1233596 AGL(m) 91.4
Tower (microwave link)			FL		-85.551	30.7752	Yes	Existing - Leased from Third Party	Panhandle Area Educational Consortium	ASR# 1233332 AGL(m) 108.8
Tower (microwave link)			FL		-85.8772	30.4444	Yes	Existing - Leased from Third Party	Pinnacle Towers Acquisition LLC	ASR# 1233917 AGL(m) 76.2
Tower (microwave link)			FL		-85.8077	30.5685	Yes	Existing - Leased from Third Party	Pinnacle Towers LLC	ASR# 1039192 AGL(m) 140.2
Tower (microwave link)			FL		-85.8069	30.7856	Yes	Existing - Leased from Third Party	Pinnacle Towers LLC	ASR# 1039202 AGL(m) 140.2
Tower (microwave link)			FL		-85.0208	30.7403	Yes	Existing - Leased from Third Party	PowerSouth Energy Cooperative	ASR# 1030864 AGL(m) 91.4
Tower (microwave link)			FL		-85.5403	30.9625	Yes	Existing - Leased from Third Party	PowerSouth Energy Cooperative	ASR# 1030865 AGL(m) 103.6
Tower (microwave link)			FL		-85.7009	30.6412	Yes	Existing - Leased from Third Party	SBA Towers II LLC	ASR# 1247356 AGL(m) 85.3
Tower (microwave link)			FL		-85.1572	30.896	Yes	Existing - Leased from Third Party	SBA Towers II LLC	ASR# 1247888 AGL(m) 91.4
Tower (microwave link) Tower (microwave link)			FL FL		-84.8393	30.6938 30.5842	Yes	Existing - Leased from Third Party	SBA Towers, Inc.	ASR# 1253531 AGL(m) 91.4
Tower (microwave link) Tower (microwave link)			FL		-84.5967 -84.8122	30.5842	Yes Yes	Existing - Leased from Third Party Existing - Leased from Third Party	TALQUIN ELECTRIC CO OP INC TALQUIN ELECTRIC CO OP INC	ASR# 1029197 AGL(m) 115.8 ASR# 1029198 AGL(m) 100.6
Tower (microwave link)			FL		-84.3696	29.9157	Yes	Existing - Leased from Third Party	Wireless Applications Corporation	ASR# 1029198 AGL(m) 100.6 ASR# 1030578 AGL(m) 74.7
Tower (microwave link)			FL		-84.9869	29.7299	Yes	Existing - Leased from Third Party	wireless Applications corporation	ASR# 1030378 AGL(m) 74.7 ASR# 1028185 AGL(m) 61.2
Tower (microwave link)			FL		-85.1456	30.4269	Yes	Existing - Leased from Third Party		ASR# 1020105 AGL(m) 01.2 ASR# 1031025 AGL(m) 79
Tower (microwave link)			FL		-85.5849	30.6526	Yes	Existing - Leased from Third Party		ASR# 1226349 AGL(m) 91.4
Tower (microwave link)			FL		-84.9005	30.7099	Yes	Existing - Leased from Third Party		ASR# 1234102 AGL(m) 90.5
Tower (microwave link)			FL		-85.9709	30.4763	Yes	Existing - Leased from Third Party	SBA Towers II LLC	ASR# 1247761 AGL(m) 76.2
Tower (microwave link)			FL		-85.1262	30.5705	Yes	Existing - Other		ASR# AGL(m) 76.2
Tower (microwave link)			FL		-85.6373	30.9812	Yes	Existing - Other		ASR# AGL(m) 76.2
Tower (microwave link)			FL		-85.3982	30.9508	Yes	Existing - Other		ASR# AGL(m) 98.5
Tower (microwave link)			FL		-85.9133	30.9428	Yes	Existing - Other		ASR# AGL(m) 76.2
Tower (microwave link)			FL		-84.407	30.6367	Yes	Existing - Other		ASR# AGL(m) 88
Connection to Service Pro			FL		-81.7624	27.0199	Yes	Existing - Leased from Third Party		PNGRFL02
Connection to Service Pro			FL		-80.6918	27.152	Yes	Existing - Leased from Third Party		OKCBFLBH
Connection to Service Pro		loore Haven RUCF	FL		-81.2644	26.7695	Yes	Existing - Leased from Third Party		MRHNFL01
Connection to Service Pro Connection to Service Pro			FL FL		-85.969 -85.1474	30.4724 30.4256	Yes Yes	Existing - Leased from Third Party Existing - Leased from Third Party		BRUCFLAA CLVLFLAA
connection to service Pro	1-040 0114V1 20 CL	S MAD VILLE			-05.1474	50.4230	162	esisting - ceased if utili filling rdrty		



# Comprehensive Community Infrastructure Budget Narrative Template

**Applicant Name: Florida Rural Broadband Alliance, LLC** 

**EasyGrants Number: 7380** 

**Organization Type: LLC** 

**Proposed Period of Performance: 2010-2013** 

Total Project Costs: \$34,149,665

Total Federal Grant Request: \$23,693,665

Total Matching Funds (Cash): \$6,000,000

Total Matching Funds (In-Kind): \$4,456,000

Total Matching Funds (Cash + In-Kind): \$10,456,000

**Total Matching Funds (Cash + In-Kind) as Percentage of Total Project Costs: 30.62%** 

#### 1. Administrative and legal expenses - \$1,750,000

**\$950,000** of this expense is for professional fees related to contract administrationand legal services.

**\$800,000** of this expense is for those project expenses incurred prior to grant award.

# 2. Land, structure, rights-of-way, appraisals, etc. - \$816,370

**\$24,120** of this expense is for Outdoor Shield Category 5E structures.

**\$318,250** of this expense is for enclosures for electrical, stabilization, air conditioning and other site requirements.

**\$18,000** of this expense is for Customer Premise Equipment Outdoor Shielded Category 5E.

**\$456,000** of this expense is for in kind contributions of access to structures and buildings for the use and placement of network equipment.

# 3. Relocation expenses and payment - \$0

N/A

# 4. Architectural and engineering fees - \$3,641,000

**\$201,000** of this expense is for the professional fees related to structural analysis for engineering and structural improvements.

**\$3,190,000** of this expense is for professional fees related to project management and engineering design including on site engineers for deployment and turnup approval, mapping and network design for customer premise equipment.

**\$250,000** of this expense is for Intermapper Development including the automation and remote management of the Intermapper SNMP License.

# 5. Other architectural and engineering fees - \$1,989,000

**\$1,989,000** of this expense is for professional fees related to program management, project inspections, and customer provisioning.

# 6. Project inspection fees - \$450,000

**\$450,000** of this expense is for professional fees related to inspection of network installation and structures.

# 7. <u>Site work - \$0</u>

N/A

#### 8. Demolition and removal - \$0

N/A

# 9. Construction - \$0

N/A

# 10. Equipment - \$21,503,295

**\$438,580** of this expense relates to testing equipment including Intermapper SNMP license, digital meters, calibrating equipment, spectrum analyzer, network emulation server & software, and a complete lab duplicate (router, switch, radios,etc).

**\$16,706,200** of this expense is related to the acquisition of network and access equipment including switching equipment necessary to support Layer 2 transport; switching equipment necessary to support Layer 3 Transport; Turnkey Microwave Links (600 mbps to 1 gbps); commercial tower leases; Indefeasible Right of Use (IRU) Transport and DIA leases; and high capacity point to multi point transport access. Out of this total, \$6,000,000 will be funded via Cash Matching funds, source: XIOCOM strategic partner.

**\$2,760,000** of this expense is related to customer premise equipment including high capacity CPE, and radios capable of supporting 300 mbps client connections.

**\$1,582,515** of this expense relates to billing support and operations support systems such as billing software and OSS, the configuration and installation of WaVENOCs (wireless and virtual entity network operations center) from the Tower POPs and the fiber upstream POPs.

# 11. <u>Miscellaneous - \$4,000,000</u>

**\$4,000,000** of this expense is for IRU Capacity on the Rapid Systems network. This item will be funded via In Kind contribution as an IRU; source: Hardee County IDA strategic partner.

# 13. Contingencies - \$0

N/A

# 15. Project (program) income - \$0

- The value for this line-item on the SF-424C is \$0. Please do not provide an estimated Project (program income) on the SF-424C.

#### U.S. Department of Commerce Broadband Technology Opportunities Program Authentication and Certifications

1. I certify that I am the duly Authorized Organization Representative (AOR) of the applicant organization, and that I have been authorized to submit the attached application on its behalf.

2. I certify that I have examined this application, that all of the information and responses in this application, including certifications, and forms submitted, all of which are part of this grant application, are material representations of fact and true and correct to the best of my knowledge, that the entity(ies) that is requesting grant funding pursuant to this application and any subgrantees and subcontractors will comply with the terms, conditions, purposes, and federal requirements of the grant program; that no kickbacks were paid to anyone; and that a false, fictitious, or fraudulent statements or claims on this application are grounds for denial or termination of a grant award, and/or possible punishment by a fine or imprisonment as provided in 18 U.S.C. §1001 and civil violations of the False Claims Act.

3. I certify that the entity(ies) I represent has and will comply with all applicable federal, state, and local laws, rules, regulations, ordinances, codes, orders and programmatic rules and requirements relating to the project. I acknowledge that failure to do so may result in rejection or deobligation of the grant or loan award. I acknowledge that failure to comply with all federal and program rules could result in civil or criminal prosecution by the appropriate law enforcement authorities.

4. I certify that the entity(ies) I represent has and will comply with all applicable administrative and federal statutory, regulatory, and policy requirements set forth in the Department of Commerce Pre-Award Notification Requirements for Grants and Cooperative Agreements ("DOC Pre-Award Notification"), published in the Federal Register on February 11, 2008 (73 FR 7696), as amended; DOC Financial Assistance Standard Terms and Conditions (Mar. 8, 2009); the Department of Commerce American Recovery and Reinvestment Act Award Terms (Apr. 9, 2009); and any Special Award Terms and Conditions that are included by the Grants Officer in the award.

5. I certify that any funds awarded to the entity(ies) I represent as a result of this application will not result in any unjust enrichment of such entity(ies) or duplicate any funds such entity(ies) receives under federal universal service support programs administered by the Universal Service Administrative Corporation (USAC).

6. I certify that the entity(ies) I represent has secured access to pay the 20% of total project cost or has petitioned the Assistant Secretary of NTIA for a waiver of the matching requirement.

<u>3/23/10</u> Date

Kythorized Organization Representative Signature Johnny Eubanks Print Name Onairman

Title

# **Income Statement**

# \*\*\*NOTE THE FLORIDA RURAL BROADBAND AUTHORITY IS A NEWLY CREATED ENTITY WITH NO HISTORICAL FINANCIAL STATEMENTS

				Forecas	st Period			
	Year 1	Year 2	Year 3	Year 4	Year 5	Year 6	Year 7	Year 8
Revenues								
Des e dh eus d Offenie es								
Broadband Offerings			·					
Wholesale Data	<u> </u>						\$	- \$
Retail Data	\$	<u> </u>	\$ -	\$		\$	\$	- \$
Dark Fiber	\$ -	\$ -	\$ -	\$ -		\$	\$	- \$ -
Collocation	\$ -	\$ -	\$ -	\$ -	\$ -	\$	\$	- \$ -
Other (list specific services)	\$ -	\$	\$	<u> </u>		\$	\$	- \$ -
Other Network Driven Revenues								
Video Services	\$ -	\$	\$	\$	\$	\$	\$	- \$ -
Voice Services (local/toll/long distance)	\$-	\$-	\$ -	\$ -	\$-	\$	\$	- \$ -
Other (list specific services)	\$-	\$-	\$-	\$-	\$-	\$	\$	- \$ -
Universal Service Fund	<u>\$</u> - \$-	\$-	\$-	\$-	\$-	\$ -	\$	- \$ -
Installation Revenues	\$-	\$-	\$-	\$-	\$-	\$ -	\$	- \$ -
Other Revenues	\$ -	\$-	\$-	\$-	\$-	\$ -	\$	- \$ -
Total Revenues	\$ -	\$-	\$-	\$-	\$-	\$ -	\$	- \$ -
				- <u>-</u>				
Expenses								
Backhaul	\$ -	\$	\$-	\$ -	\$ -	\$ -	\$	- \$ -
Network Maintenance/Monitoring	<u>\$</u> - \$-	\$ -	\$ -	\$ -	\$ -	\$ -	\$	- \$ -
Utilities	\$ \$	\$ -	\$ -	\$ -	<u> </u>	\$	*	- \$ -
Leasing	<u> </u>		<u> </u>	<u> </u>	<u> </u>	\$	\$	- \$ -
Sales/Marketing	φ	<u> </u>	<u> </u>	<u> </u>	φ - \$ -	φ •	\$	
	<u> </u>			*	<u> </u>	φ •		- <u>ə</u>
Customer Care	<u>\$</u>	\$	\$	<u> </u>		<u> </u>	\$	- <u>\$</u> -
Billing	\$	\$	<u>\$</u>	<u>\$</u> -		\$	\$	- \$
Corporate G&A	\$	\$	\$			\$	\$	- \$
Other Operating Expense	<u> </u>	\$	\$	\$	\$-	\$	\$	- \$ -
Total	<u>\$</u> -	\$	\$	<u> </u>		\$	\$	- \$ -
EBITDA	<u> </u>	\$	\$	<u> </u>		\$	\$	- \$
Depreciation	\$	<u>\$</u> - \$-	\$	\$	\$	\$	\$	- \$ -
Amortization	\$-	\$ -	\$-	\$-	\$-	\$	\$	- \$ -
Earnings Before Interest and Taxes	\$ -	\$-	\$-	\$-	\$-	\$ -	\$	- \$ -
Interest Expense	\$ -	\$ -	\$ -	\$-	\$-	\$ -	\$	- \$ -
				1				
Income Before Taxes	\$ -	\$ -	\$ -	\$-	\$ -	\$ -	\$	- \$ -
Property Tax	\$ -	\$-	\$-	\$ -	\$ -	\$ -	\$	- \$ -
Income Taxes	\$-	\$-	\$-	\$ -	\$ -	\$ -	\$	- \$ -
	¥	-*		- <u> -</u>		- <u>*</u>		
Net Income	¢	\$-	\$-	\$-	\$-	\$-	\$	- \$ -
	φ -	φ -	φ -	φ -	φ -	φ -	φ ·	- p -

# **Balance Sheet**

# \*\*\*NOTE THE FLORIDA RURAL BROADBAND AUTHORITY IS A NEWLY CREATED ENTITY WITH NO HISTORICAL FINANCIAL STATEMENTS

	1			Foreca	st Period			
Assets	Year 1	Year 2	Year 3	Year 4	Year 5	Year 6	Year 7	Year 8
Current Assets		1						
Cash	\$ -	\$ -	\$ -	- \$ -	\$	- \$ .	- \$ -	- \$
Marketable Securities	\$-	\$ -	\$ -	- \$ -	\$	- \$	- \$ -	· \$
Accounts Receivable	\$-	\$ -	\$ -	- \$ -	\$	- \$ .	- \$ -	• \$
Notes Receivable	\$ -	\$ -	\$	- \$ -	\$	- \$	ф.	
	φ -	<u> </u>	\$	- \$ -	\$	- \$		
Inventory	<u> </u>					T	- 5	Ψ
Prepayments	\$	\$ -	\$ -	- \$ -	\$	- \$	- \$ -	Ψ
Other Current Assets	\$ -	\$ -	\$ -	- \$ -	\$	- \$	Ψ	Ψ
Total Current Assets	\$ -	\$ -	\$ -	- \$ -	\$	- \$ -	- \$ -	• \$
Ion-Current Assets								
Long-Term Investments	\$ -	\$ -	\$ -	- \$ -	\$	- \$ -	- \$ -	\$
Amortizable Asset (Net of Amortization)	\$ -	\$ -	\$ -	- \$ -	\$ \$	- \$ -	\$ -	\$
Plant in Service	\$	\$ -	\$ -	Ψ	\$	- \$ -	- \$ -	<u>Ψ</u>
Less: Accumulated Depreciation	\$ -	\$ -	\$ -	Ψ	\$	Ψ	Ψ	Ψ
Net Plant		\$ -	\$ -	- \$ -	\$	- \$ -	- \$ -	Ψ
Other	\$	- \$		- \$ -	\$	- \$	- \$	- \$
Total Non-Current Assets	\$ -	\$-	\$ -	- \$ -	\$	- \$	- \$ -	- \$
Total Assets	\$-	\$-	\$	- \$ -	\$	- \$	- \$	- \$
Liabilities and Owners' Equity	Year 1	Year 2	Year 3	Year 4	Year 5	Year 6	Year 7	Year 8
Liabilities	i cui i				l cui o	i cui o	i cui i	i cui o
Current Liabilities								
Accounts Payable	\$-	\$ -	\$ -	- \$ -	\$	- \$ .	- \$ -	- \$
Notes Payable		*	Ψ	Ψ	Ψ	Ψ	Ψ	Ψ
	\$-	\$ -	\$ -	- \$ -	\$	- \$	\$	\$
Other Current Liabilities	\$ \$	*		- \$ -	\$	- \$		• \$
Other Current Liabilities Total Current Liabilities	\$ -	\$ -	\$ \$	- \$ -	\$ \$	- \$ -	- <u>\$</u> - <u>\$</u>	- \$ - \$
Total Current Liabilities	\$ -	\$- \$-	\$ \$	- <u>\$</u> - - \$-	\$ \$	- <u>\$</u> - \$	\$ \$	\$ \$
Total Current Liabilities	\$ \$	\$ \$ \$	\$ \$ \$	- \$ - - \$ - - \$ -	\$ \$ \$	- \$ - \$ - - \$ -	\$ \$ \$	- \$ \$ - \$
Total Current Liabilities ong-Term Liabilities Long Term Notes Payable	\$ \$	\$ <u>-</u> \$- \$ \$ \$-	\$ \$ \$	- <u>\$ -</u> - <u>\$ -</u> - <u>\$ -</u> - <u>\$ -</u>	\$ \$ \$ \$	- \$	\$	- <u>\$</u> - <u>\$</u> - <u>\$</u> - <u>\$</u>
Total Current Liabilities ong-Term Liabilities Long Term Notes Payable Other Long Term Liabilities	\$ - \$ - \$ - \$ -	\$ <u>-</u> \$	\$	- <u>\$</u>	\$ \$ \$ \$ \$	- \$	\$	- <u>\$</u> - <u>\$</u> - <u>\$</u> - <u>\$</u> - <u>\$</u>
Total Current Liabilities ong-Term Liabilities Long Term Notes Payable	\$ - \$ - \$ - \$ -	\$ <u>-</u> \$- \$ \$ \$-	\$ \$ \$	- \$ - - \$ - - \$ - - \$ - - \$ - - \$ -	\$ \$ \$ \$	- \$ - - \$ - - \$ - - \$ - - \$ - - \$ -	- \$	- \$ - \$ - \$ - \$ - \$
Total Current Liabilities ong-Term Liabilities Long Term Notes Payable Other Long Term Liabilities	\$ - \$ - \$ - \$ - \$ - \$ -	\$ <u>-</u> \$	\$	- <u>\$</u>	\$ \$ \$ \$ \$	- \$ - \$ - \$ - \$ - \$ - \$	\$	- <u>\$</u> - <u>\$</u> - <u>\$</u> - <u>\$</u> - <u>\$</u>
Total Current Liabilities ong-Term Liabilities Long Term Notes Payable Other Long Term Liabilities Total Long-Term Liabilities Total Liabilities	\$ - \$ - \$ - \$ - \$ - \$ -	\$ <u>-</u> \$ <u>-</u> \$ <u>-</u> \$ <u>-</u> \$ <u>-</u>	\$	- \$ - - \$ - - \$ - - \$ - - \$ - - \$ - - \$ -	\$ \$ \$ \$ \$ \$	- \$	\$	- \$ - \$ - \$ - \$ - \$ - \$ - \$ - \$
Total Current Liabilities ong-Term Liabilities Long Term Notes Payable Other Long Term Liabilities Total Long-Term Liabilities <b>Total Liabilities</b> Owner's Equity	\$ - \$ - \$ - \$ - \$ - \$ - \$ - \$ -	\$ <u>-</u> \$ <u>-</u> \$ <u>-</u> \$ <u>-</u> \$ <u>-</u> \$ <u>-</u> \$	\$	- \$ - - \$ -	\$ \$ \$ \$ \$ \$	- \$	- \$	- \$ - \$ - \$ - \$ - \$ - \$ - \$ - \$
Total Current Liabilities ong-Term Liabilities Long Term Notes Payable Other Long Term Liabilities Total Long-Term Liabilities <b>Total Liabilities</b> <b>Dwner's Equity</b> Capital Stock	\$ - \$ - \$ - \$ - \$ - \$ - \$ - \$ -	\$ <u>-</u> \$ <u>-</u> \$ <u>-</u> \$ <u>-</u> \$ <u>-</u> \$ <u>-</u> \$ <u>-</u> \$ <u>-</u>	\$	- \$ - - \$ -	\$ \$ \$ \$ \$ \$ \$ \$ \$ \$ \$ \$ \$ \$	- \$ - \$	- \$	- \$ - \$ - \$ - \$ - \$ - \$ - \$
Total Current Liabilities ong-Term Liabilities Long Term Notes Payable Other Long Term Liabilities Total Long-Term Liabilities <b>Total Liabilities</b> <b>Dwner's Equity</b> Capital Stock Additional Paid-In Capital	\$         -           \$         -           \$         -           \$         -           \$         -           \$         -           \$         -           \$         -           \$         -           \$         -           \$         -           \$         -           \$         -           \$         -           \$         -           \$         -	\$ <u>-</u> \$ <u>-</u> \$ <u>-</u> \$ <u>-</u> \$ <u>-</u> \$ <u>-</u> \$ <u>-</u> \$ <u>-</u>	\$	- \$ - - \$ -	\$ \$ \$ \$ \$ \$ \$ \$ \$ \$ \$ \$ \$ \$	- \$	\$     -       \$     -       \$     -       \$     -       \$     -       \$     -       \$     -       \$     -       \$     -       \$     -       \$     -       \$     -       \$     -       \$     -	\$       \$       \$       \$       \$       \$       \$       \$       \$       \$       \$       \$       \$       \$       \$       \$       \$       \$
Total Current Liabilities ong-Term Liabilities Long Term Notes Payable Other Long Term Liabilities Total Long-Term Liabilities <b>Total Liabilities</b> <b>Dwner's Equity</b> Capital Stock Additional Paid-In Capital Retained Earnings	%     -       %     -       %     -       %     -       %     -       %     -       %     -       %     -       %     -       %     -       %     -       %     -       %     -       %     -       %     -	\$ <u>-</u> \$ <u>-</u> \$ <u>-</u> \$ <u>-</u> \$ <u>-</u> \$ <u>-</u> \$ <u>-</u> \$ <u>-</u>	\$	- \$ - - \$ -	\$ \$ \$ \$ \$ \$ \$ \$ \$ \$ \$ \$ \$ \$	- \$	\$     -       \$     -       \$     -       \$     -       \$     -       \$     -       \$     -       \$     -       \$     -       \$     -       \$     -       \$     -       \$     -       \$     -       \$     -       \$     -	S       S
Total Current Liabilities ong-Term Liabilities Long Term Notes Payable Other Long Term Liabilities Total Long-Term Liabilities <b>Total Liabilities</b> <b>Dwner's Equity</b> Capital Stock Additional Paid-In Capital	%     -       %     -       %     -       %     -       %     -       %     -       %     -       %     -       %     -       %     -       %     -       %     -       %     -       %     -       %     -	\$ <u>-</u> \$ <u>-</u> \$ <u>-</u> \$ <u>-</u> \$ <u>-</u> \$ <u>-</u> \$ <u>-</u> \$ <u>-</u>	\$	- \$ - - \$ -	\$ \$ \$ \$ \$ \$ \$ \$ \$ \$ \$ \$ \$ \$	- \$	\$     -       \$     -       \$     -       \$     -       \$     -       \$     -       \$     -       \$     -       \$     -       \$     -       \$     -       \$     -       \$     -       \$     -	\$       \$       \$       \$       \$       \$       \$       \$       \$       \$       \$       \$       \$       \$       \$       \$       \$       \$

# Statement of Cash Flows NOTE THE FLORIDA RURAL BROADBAND AUTHORITY IS A NEWLY CREATED ENTITY WITH

				Forecas	st Period			
	Year 1	Year 2	Year 3	Year 4	Year 5	Year 6	Year 7	Year 8
Beginning Cash	\$-	\$-	\$-	\$-	\$-	\$-	\$-	\$-
CASH FLOWS FROM OPERATING ACTIVITIES:								
Net Income	-	-	-	-	-	-	-	-
Adjustments to Reconcile Net Income to Net								
Cash Provided by Operating Activities								
Add: Depreciation	-	-	-	-	-	-	-	-
Add: Amortization	-	-	-	-	-	-	-	-
Changes in Current Assets and Liabilities:								
Marketable Securities	-	-	-	-	-	-	-	-
Accounts Receivable	-	-	-	-	-	-	-	-
Inventory	-	-	-	-	-	-	-	-
Prepayments	-	-	-		-		-	-
Other Current Assets	-	-	-		-		-	-
Accounts Payable	-	-	-	-	-		-	-
Other Current Liabilities	-	-	-	-	-		-	-
Net Cash Provided (Used) by Operations	\$-	\$-	\$-	\$-	\$-	\$-	\$-	\$-
CASH FLOWS FROM INVESTING ACTIVITIES:								
Capital Expenditures	-		-	-	-		-	-
Amortizable Asset (Net of Amortization)	-		-		-			-
Long-Term Investments	-		-	-	-	-	-	-
Net Cash Used by Investing Activities	\$-	\$-	\$-	\$-	\$-	\$-	\$-	\$-
CASH FLOWS FROM FINANCING ACTIVITIES:								
Notes Receivable								
Notes Payable								
Principal Payments								
New Borrowing								
Additional Paid-in Capital		<u>-</u> -	<u>-</u>	<u>-</u> -				<u>-</u>
Additions to Patronage Capital Credits		<u>-</u> -				<sup>-</sup> -		
Payment of Dividends						<sup>-</sup> -		
Net Oach Haad hu burations Asthetic	¢	¢	¢	¢	¢	¢	¢	¢
Net Cash Used by Investing Activities	\$-	\$-	\$-	\$-	\$-	\$-	\$-	\$-
	¢	¢	¢	¢	¢	¢	¢	¢
Net Increase (Decrease) in Cash	\$-	\$-	\$-	\$-	\$-	\$-	\$-	\$-
Ending Cash	¢	\$-	\$-	\$ -	<b>\$</b> -	\$-	\$ -	\$ -
	φ -	φ -	φ -	φ -	φ -	φ -	φ -	φ -

**MANAGEMENT SERVICES AGREEMENT** 

by and between

# FLORIDA RURAL BROADBAND ALLIANCE, LLC,

and

## **GOVERNMENT SERVICES GROUP, INC.**

#### TABLE OF CONTENTS

.

r

PAGE

## ARTICLE I DEFINITIONS AND CONSTRUCTION

SECTION 1.01 DEFINITIONS
SECTION 1.02 INTERPRETATION
SECTION 1.03 SECTION HEADINGS

#### ARTICLE II BASIC SERVICES

SECTION 2.01 BOARD MEETINGS.
SECTION 2.02 GENERAL ADMINISTRATION
SECTION 2.03 ACCOUNTING.
SECTION 2.04 BUDGETS AND FINANCIAL REPORTS.
SECTION 2.05 OTHER FINANCIAL SERVICES
SECTION 2.06 OPERATIONAL OVERSIGHT.
SECTION 2.07 CAPITAL IMPROVEMENT PLANNING.
SECTION 2.08 CAPITAL PROJECTS ADMINISTRATION SERVICES.
SECTION 2.09 GRANT COMPLIANCE
SECTION 2.10 COMPENSATION FOR BASIC SERVICES

## ARTICLE III ADDITIONAL SERVICES

SECTION 3.02 SERVICE PROVIDERS SECTION 3.03 SPECIAL ASSESSMENTS SECTION 3.04 OPERATIONS AGREEMENT.
SECTION 3.04 OPERATIONS AGREEMENT.
SECTION 3.05 CAPITAL PROJECT INSPECTION SERVICES.
SECTION 3.06 OTHER SERVICES
SECTION 3.07 COMPENSATION FOR ADDITIONAL SERVICES

## ARTICLE IV GENERAL PROVISIONS

.

.

SECTION 4.01 FRBA RESPONSIBILITIES.	
SECTION 4.02 TERM OF AGREEMENT	
SECTION 4.03 INSURANCE	
SECTION 4.04 INDEMNIFICATION	
SECTION 4.05 DEFAULT AND TERMINATION.	
SECTION 4.06 DISCLOSURE	
SECTION 4.07 GENERAL COUNSEL APPROVAL REQUIRED	
SECTION 4.08 ENTIRE AGREEMENT	
SECTION 4.9 AMENDMENTS AND WAIVERS.	
SECTION 4.10 NOTICES	
SECTION 4.11 ASSIGNMENT AND BINDING EFFECT	
SECTION 4.12 SEVERABILITY	
SECTION 4.13 EXECUTION IN COUNTERPARTS.	
SECTION 4.14 APPLICABLE LAW	

,

#### MANAGEMENT SERVICES AGREEMENT

.

THIS MANAGEMENT SERVICES AGREEMENT ("Agreement") is made and entered into this 19th day of March, 2010, by and between Florida Rural Broadband Alliance, LLC, a Florida limited liability company (hereinafter referred to as the "FRBA") and Government Services Group, Inc., a Florida corporation, whose business address is 1500 Mahan Drive, Suite 250, Tallahassee, Florida 32308 (hereinafter referred to as the "Manager").

#### WITNESSETH:

WHEREAS, the FRBA desires to obtain the professional management and planning services of the Manager to provide administration, management and consulting services to the FRBA; and

WHEREAS, the Manager represents that it has expertise in the type of professional services required by the FRBA;

**NOW, THEREFORE,** in consideration of the following mutual promises, covenants, provisions, representations, agreements and provisions, the parties hereto agree as follows:

#### **ARTICLE I**

#### **DEFINITIONS AND CONSTRUCTION**

**SECTION 1.01 DEFINITIONS.** As used in this Agreement, the following terms shall have the following meanings unless the context hereof otherwise requires.

"Additional Services" means the administration, management and consulting services described in Sections 3.01 through 3.07 hereof.

"Agreement" means this Management Services Agreement, including any amendments and supplements hereto executed and delivered in accordance with the terms hereof.

"Basic Services" means the administration, management and consulting services described in Sections 2.01 through 2.07 hereof.

"Billing Contractor" means the firm or firms contracting with the FRBA to provide customer service and billing for the Systems.

"Board" shall mean the governing board of the FRBA.

**"Broadband"** shall mean two-way data transmission with advertised speeds of at least 768 kilobits per second (kbps) downstream and at least 200 kbps upstream to end users and providing sufficient capacity in a Middle Mile project to support the provision of broadband service to end users.

"Financing Documents" shall mean the resolution or resolutions duly adopted by the Board, as well as any loan agreement, indenture of trust, trust agreement or other instrument relating to the issuance or security of the obligations by the FRBA or any affiliated entity.

"Fiscal Year" means the period commencing on October 1 of each year and continuing through the next succeeding September 30, or such other period as may be prescribed by law as the fiscal year for the FRBA.

"FRBA" or "Alliance" means the Florida Rural Broadband Alliance, LLC, a Florida limited liability company formed through the regional cooperation of local and tribal governments, economic development agencies and community activists from rural disadvantaged communities located in 15 Florida counties designed to meet the essential and advanced broadband network needs of unserved and underserved communities in the Northwest Florida Rural Areas of Critical Economic Concern and the South Central Rural Area of Critical Economic Concern (RACECs). These RACECs consist of Calhoun, Franklin, Gadsden, Gulf, Holmes, Jackson, Liberty and Washington Counties in the Northwest Florida region and De Soto, Glades, Hardee, Hendry, Highlands and Okeechobee Counties, as well as the unincorporated area of Immokalee in Collier County in the Southwest region of Florida.

"Manager" means Government Services Group, Inc., a Florida corporation.

"Members" means Florida's Heartland REDI, Inc. and the Northwest Florida Business Development Council, Inc. as the members of FRBA.

"Operations Contractor" means the firm or firms contracting with the FRBA to operate the Systems.

"Service Providers" means the last mile service providers who will access the Middle Mile systems of the Alliance to provide broadband infrastructure service to end users or end user devices.

"Systems" means the broadband and any other facilities owned, operated or managed by the FRBA during the term of this Agreement. As the term is used herein it shall also mean any broadband facilities or other system, separately accounted for and designated as such by the Board.

SECTION 1.02 INTERPRETATION. Words importing the singular number shall include the plural in each case and vice versa, and words importing persons shall include firms and corporations. The terms "herein," "hereunder," "hereby," "hereto," "hereof," and any similar terms, shall refer to this Agreement; the term "heretofore" shall mean before the effective date of this Agreement; and the term "hereafter" shall mean after the effective date of this Agreement. This Agreement shall not be construed more strongly against any party regardless that such party, or its counsel, drafted this Agreement.

**SECTION 1.03 SECTION HEADINGS.** Any headings preceding the texts of the several Articles and Sections of this Agreement and any table of contents or marginal notes appended to copies hereof, shall be solely for convenience of reference and shall neither constitute a part of this Agreement nor affect its meaning, construction or effect.

#### **ARTICLE II**

#### **BASIC SERVICES**

**SECTION 2.01** BOARD MEETINGS. The Manager will furnish the following administrative support to meetings of the Board:

(A) provide timely notice of all regular and special Board meetings to the FRBA Board of Governors;

(B) prepare and distribute an agenda to the FRBA Board for all Board meetings, including appropriate supporting documentation; and

(C) maintain minutes and records of regular and special Board meetings.

1

**SECTION 2.02 GENERAL ADMINISTRATION.** The Manager will furnish the following general administrative support to the Board:

(A) assist in identifying, selecting and contracting with system operations, rate consultants, auditors, insurance consultants, consulting engineers and other consultants or professionals required by the FRBA;

(B) act as custodian of the FRBA's books and records consistent with best management practices and all applicable grant requirements;

(C) serve as liaison between the Board, the local governments, economic development agencies, community, anchor institutions and other parties to which the FRBA provides broadband infrastructure facilities and/or services as follows: (1) coordinate service extensions; (2) communicate with local public officials and other parties on all matters that pertain to the FRBA; and (3) attend meetings, when requested, to discuss FRBA issues;

(D) provide the Members and the Board, or individual members thereof, upon request, with data or information concerning the Systems and provide advice and recommendations on System operations to the Board and the Members;

(E) develop and maintain accounting, budgeting and purchasing procedures;

(F) negotiate leases, contracts, and other agreements, including consultant services, for the FRBA, subject to approval of the Board;

(G) oversee and advise the FRBA on all local, state or federal filings identified to the Manager; and

(H) monitor the performance of all terms and conditions in all leases, contracts, and agreements and notify the Board and the Members of any noted violation thereof.

4

**SECTION 2.03 ACCOUNTING.** The Manager will provide the following accounting services to the FRBA:

4

.

(A) The Manager will oversee the FRBA's accounting system and coordinate the systems billing function with the Billing Contractor to facilitate the management and investment of all cash in accordance with law, the Financing Documents, Board policy and generally accepted accounting principles.

(B) The Manager will require the Billing Contractor to provide a daily financial transactions report and a monthly financial report.

(C) The Manager will prepare statements of accounts payable, reconcile accounts receivable, maintain the general ledger, prepare monthly financial reports for the FRBA and coordinate with outside auditors in conducting an annual audit.

(D) Upon the request of the Members or any board member but not more often than monthly, the Manager will submit to the Board a statement of income and expenses for the FRBA Board together with a list of vouchers paid, if requested by the Board, and any financial matters requiring Board attention.

**SECTION 2.04 BUDGETS AND FINANCIAL REPORTS.** The Manager will provide the following budgeting and reporting services to the FRBA:

(A) On or before July 1 of each year, the Manager will prepare a proposed operating budget and capital improvement program for the ensuing Fiscal Year to be submitted to the Board for its review and approval.

(B) The Manager will prepare and file all financial reports required by the Financing Documents, Board policy and applicable law.

**SECTION 2.05 OTHER FINANCIAL SERVICES.** The Manager will provide the following additional financial services to the FRBA:

(A) The Manager will coordinate with the FRBA's rate consultant to develop rates when required that comply with the state and federal reporting requirements and any applicable Financing Documents.

(B) The Manager will coordinate with the FRBA's insurance consultant to insure the FRBA's assets in accordance with generally accepted industry practices.

**SECTION 2.06 OPERATIONAL OVERSIGHT.** The Manager will monitor the performance of the Operations Contractor and Billing Contractor, as follows:

(A) The Operations Contractor and Billing Contractor will be required to provide the reports as required in the Operations and Billing Agreement.

(B) The Manager will review the following issues with the Operations Contractor and Billing Contractor: (1) customer service, (2) operations and contract performance, (3) annual maintenance needs of

the Systems and (4) any unforeseen events that may affect the FRBA's agreement with the Operations Contractor or Billing Contractor.

- (C) Not later than April 1 of each year, the Manager shall compile and prepare:
  - (1) an annual report summarizing the performance of the operator;
  - (2) a status report of all capital projects; and

÷

.

(3) an annual systems report which summarizes (a) work performed by the Operations Contractor and Billing Contractor, (b) other significant operations issues that have arisen during the preceding twelve months and (c) intergovernmental coordination issues.

The Manager shall secure any work orders necessary to complete the annual report and manage the activities of the consulting engineers and other vendors and professionals to ensure timely completion of the annual systems report.

#### SECTION 2.07 CAPITAL IMPROVEMENT PLANNING.

(A) The Manager shall be responsible for coordinating the development of a capital improvement plan to facilitate compliance with applicable grant requirements and regulatory standards. In this regard, the Manager shall, not later than July 1, prepare an annual and six-year capital improvement program for facilities needed to repair, replace, enhance or provide additional service to FRBA's customers.

(B) The Manager shall provide review and approval for all proposed connections and extensions to the Systems. In this regard, the Manager shall (1) maintain an extension policy, (2) maintain standardized specifications for use on all Systems, and (3) provide standardized construction and professional service agreements for use on all Systems.

**SECTION 2.08 CAPITAL PROJECTS ADMINISTRATION SERVICES.** The Manager will perform the following capital projects administration services.

(A) Secure necessary work orders for design and supervision of construction of capital improvements, including repair and replacement activities, from the FRBA's consulting engineers and other professionals for Board approval, including:

- The preparation of all bid specification documents by the engineers and other professionals;
- (2) Review of all responses, work orders and contracts from the respondents from a technical aspect;
- (3) Determination of the availability of funds and ensure consistency with programs and budgets; and

(4) Ensure consistency with overall goals and objectives of the FRBA and the approval of the Board.

(B) Manage activities of the consulting engineer, and other professionals to facilitate timely completion and permitting of capital improvement facilities in the following manner:

- (1) The Manager will meet on an ongoing basis with the professionals selected by the FRBA to ensure that design concepts, construction standards, time frames and budgets are adhered to according to contract commitments.
- (2) The Manager will ensure that requirements necessary for the timely permitting of capital improvement facilities are coordinated and monitored.
- (3) Issues regarding acquisition of easements or right-of-way permits will be reviewed by the Manager and recommendations made to the Board concerning interests to be acquired.
- (C) Coordinate new facility construction with activities of the Operations Contractor as follows:
  - (1) The Manager will serve as liaison for coordination between the contract operators, customer service providers and the design and construction engineers responsible for these projects.
  - (2) The Manager will meet on an ongoing basis with the engineers and the construction managers to provide an independent review of all design drawings and construction documents. For each project, an analysis will be conducted to determine potential for additional savings, to determine how to enhance continuing operations, to minimize maintenance costs, to resolve issues regarding design modifications and to ascertain the impact of those modifications on the budget and schedule.

(D) Ensure that recommendations for award of contracts for the construction of capital improvement facilities are in accordance with Florida law and FRBA policy and applicable grant requirements.

(1) The Manager shall prepare the initial specifications for design of improvements. In addition, once design concepts have been developed, the Manager will oversee development of construction standards, procedures and documents. The Manager will work with the consulting engineers and other professionals to determine contract specifications, performance standards and budget. Each project will be reviewed and analyzed from the standpoint of inspection responsibility.

(E) As a part of project administration, the Manager will be involved in and assist in the resolution of conflicts relative to projects conducted by the FRBA. These disputes may include: contract issues, change orders, coordination with other systems or governmental entities and customer relations.

- (F) The Manager will independently review project cost estimates.
  - (1) Due to the nature of these projects and the complexity of the agreements, independent cost estimates may be developed to ensure that the prices and fees being quoted by the contractors are reasonable.
  - (2) Pay request reviews and change order reviews will be performed by the Manager.

(G) The Manager will attend and participate in presentations required to assure the FRBA that projects are on schedule, and that appropriate information is being maintained to track and monitor such compliance. Presentations and meetings with local governmental entities or other interested parties to provide necessary information regarding the progress of these projects will be conducted as necessary.

SECTION 2.09 GRANT COMPLIANCE. Grant compliance and administration services shall include, but not be limited to: conducting environmental review(s), coordinating with the funding agency, developing and administering agency contract(s), representation during site visits and monitoring, developing project information management and filing system, developing project financial management system for receiving and disbursing funds, maintaining project account records, developing workplans for project contract documents, oversight of project schedule and grant compliance, requesting, tracking and managing program funds in compliance with program guidelines, providing all required federal reports and technical assistance, general observation of construction activities, field verification of quantities and adherence to project specifications, Davis-Bacon record-keeping requirements, review of change orders and pay requests for compliance with specifications and actual progress, bid/construction contract development support review bid documents and contract documents for compliance, oversight of citizen complaint process, monitoring all project vendors and/or subrecipients, supervision of payment authorizations, developing and processing amendments, as needed, reviewing change orders and amendments for compliance, as needed, providing regular project status reports to primary grantee, monitoring all project activity to ensure compliance, providing all other necessary technical assistance, reviewing final change order, paying request, and construction documents, balancing final project budget, gathering all necessary supporting documents, preparing documents for administrative/financial close out, preparing final status report.

#### SECTION 2.10 COMPENSATION FOR BASIC SERVICES.

(A) In consideration for the Basic Services described in Sections 2.01 through 2.07 of the Agreement, the FRBA agrees to pay the Manager a monthly fee of \$10,000.

Monthly fees for Basic Services described in Section 2.01 through 2.07 shall be payable at the end of each monthly period. In addition to the monthly fees for Basic Services, the FRBA shall reimburse the Manager for its actual travel related expenses and costs of reproduction, postage, long distance telephone charges, conference call charges and express delivery incurred by the Manager in connection with the provision of Basic Services. Expenses related to Additional Services as described in Section 3.01 through 3.05 will be reimbursed on the same basis.

(B) The Manager shall be paid a Capital Improvement Program (CIP) Administrative Fee to provide supervision, monitoring and financial management of the annual program of capital improvement projects as described in Section 2.08 hereof. This fee will be negotiable and subject to approval of a Work Order by the Board. The fee will be calculated based upon a percentage of the CIP projects (for example, 3% of construction costs). A work order will be submitted by the Manager and accepted by the FRBA Board prior to commencement of any work under this paragraph. Reproduction, postage, long distance telephone charges, conference call charges, delivery and travel expenses shall be reimbursed consistent with Basic Services.

(C) The Manager shall be paid a Grant Compliance Administrative Fee to provide supervision, monitoring and reporting of the grant compliance services as described in Section 2.09 hereof. This fee is based upon a percentage of the Grant award (for example, 2% of total construction portion of award). A Work Order will be submitted by the Manager and accepted by the FRBA Board and designed to effectively carry out these responsibilities. Reproduction, postage, long distance telephone charges, conference call charges, delivery and travel expenses shall be reimbursed consistent with Basic Services.

(D) Payment of the Manager's compensation hereunder shall be contingent on the availability of eligible funds for such operating expenses of the FRBA from grant funding or Systems revenues. Neither the members nor any entity represented on the Board shall be held responsible for payment of such compensation.

(E) Due to difficulty in predicting the impacts of growth and cost increases on the operations of the Systems, the method of compensation of the Manager shall be reviewed at the conclusion of the first 12 months of this Agreement. The General Counsel shall provide any recommended changes in the method or amount of compensation of the Manager to the Board for review and approval.

9

#### ARTICLE III

#### **ADDITIONAL SERVICES**

#### SECTION 3.01. SERVICE PROVIDER REVIEW.

(A) Service provider review process will require the review and coordination with the Contract Operator, the request for service contracts for connections to the FRBA's assets and/or utilizations of services. In providing this review, the Manager, working in concert with the Contract Operator, will do the following:

- Receive all service inquiries to determine their impact on capacity and ability to serve.
- (2) Provide letters of service availability, if applicable.
- (3) Outline the appropriate rates and tariffs to be charged for services.
- (4) Calculate back to the Board the financial impact on the system.

SECTION 3.02. SERVICE PROVIDERS. The parties acknowledge that it may be necessary to make service extensions or enter into service or improvement agreements with other service providers during the term of this Agreement. The Manager will be responsible for negotiating the terms of such agreements and making recommendations to the Board and the Members on matters relating to specific service extensions or agreements

**SECTION 3.03. SPECIAL ASSESSMENTS.** The parties acknowledge that the FRBA may desire to implement special assessment programs during the term of this Agreement to finance the installation, rehabilitation and maintenance of facilities. The Manager will prepare information necessary for development of the apportionment methodology, calculation of rates and the data processing and mechanical implementation required to collect special assessments on the ad valorem tax bill.

**SECTION 3.04. OPERATIONS AGREEMENT.** The parties acknowledge that the agreements between the FRBA and its Operations Contractor and Billing Contractor may expire during the term of this Agreement or authorized renewal periods. The Manager will be responsible for developing a request for proposals from Operations Contractors and Billing Contractors, evaluating the proposals received and making recommendations to the Board for selection.

SECTION 3.05. CAPITAL PROJECT INSPECTION SERVICES. The Manager shall be primarily responsible for onsite general construction inspection services for all capital projects and renewal and replacement projects. The Manager shall conduct necessary inspections and provide information collected and recorded to the engineer of record for preparation of record drawings and certification of construction as required by regulatory authorities. For each occasion where inspection services are required, the Manager shall submit to the Board for consideration a work authorization detailing the scope of services required and

the estimated costs for said services. Notwithstanding the foregoing requirement, for small repair or replacement projects funded under the Miscellaneous Renewal and Replacement budget, the Manager shall submit on an annual basis a work authorization for projected labor and associated costs related to inspection services for said projects. A report reflecting actual inspection hours incurred and payments made shall be submitted to the FRBA on a quarterly basis.

#### SECTION 3.06. COMPENSATION FOR ADDITIONAL SERVICES.

(A) The Manager shall be responsible for submitting a written proposal to the FRBA specifying any Additional Services to be performed and the method of compensation therefore. The Agreement between the Manager and the FRBA shall be set forth in a Work Authorization for Additional Services or a Memorandum of Understanding ("MOU") that shall constitute a supplement to this Agreement and become binding upon the Manager and the FRBA. The Manager shall not be entitled to compensation for Additional Services provided without prior authorization from the Board.

(B) Additional Services may be provided on a negotiated lump sum professional fee or hourly basis. Whenever work is done on an hourly basis the following hourly rates will apply:

- (1) System Administrator \$200/hour;
- (2) Director of Operations \$182/hour;
- (3) VP-Project Consultant \$175/hour;
- (4) Senior Management \$171/hour;
- (5) Senior Consultant \$140/hour;.
- (6) Project Manager \$130/hour;
- (7) Consultant \$125/hour;
- (8) Technical Support \$114/hour;
- (9) Clerk \$85/hour;
- (10) Administrative support \$ 47/hour.

# ARTICLE IV GENERAL PROVISIONS

#### SECTION 4.01. FRBA RESPONSIBILITIES.

(A) The Board shall timely transmit instructions, receive information, interpret and define FRBA policies and provide policy direction on decisions with respect to Manager's services for a project.

- (B) The Board shall:
  - (1) Review and make appropriate recommendations on all requests submitted by the Manager for payment for services and work provided and performed in accordance with this Agreement;
  - (2) Provide all criteria and information requested by Manager as to FRBA requirements for any Basic Services or Additional Services, including interlocal matters, policy and policy direction;
  - (3) Upon request from Manager, assist Manager by placing at Manager's disposal all information available to the FRBA;
  - Arrange for access to and make all provisions for Manager to enter the FRBA facilities to perform the services to be provided by Manager under this Agreement;
  - (5) Appropriately direct and delegate management oversight to the Manager concerning all contracts and relations of the FRBA. For all such purposes Manager is hereby and shall hereafter be deemed the "FRBA Representative" or "FRBA General Manager" as such terms may be defined elsewhere, including the Financing Documents.
  - (6) Provide notice to Manager of any deficiencies or defects discovered by the FRBA with respect to the services to be rendered by the Manager hereunder as well as all notices received or provided under any operations, billing, financing, acquisition or other agreements entered into which in any way affect or pertain to the Systems.

**SECTION 4.02. TERM OF AGREEMENT.** This Agreement shall be for a term commencing on the date first above written and ending on September 30, 2015. However, the term hereof may be extended by mutual agreement of the parties. Upon any renewal the parties agree that the monthly fee for Basic Services and the applicable hourly rates for Additional Services will be subject to an adjustment based on the increase in the Consumer Price Index, the expansion of the Systems and the most current hourly rates of the Manager.

#### SECTION 4.03. INSURANCE.

(A) During the term of this Agreement, the Manager shall provide, pay for and maintain, with companies satisfactory to the FRBA, the types of insurance described herein. All insurance shall be from responsible companies duly authorized to do business in the State of Florida and/or responsible risk retention group insurance companies registered with the State of Florida. The insurance coverages and limits required must be evidenced by properly executed certificates of insurance on forms, which are acceptable to the FRBA. The certificates must be personally, manually signed by the authorized representatives of the insurance company/companies shown on the certificates with proof that he/she is an authorized representative thereof. In addition, certified, true and exact copies of all insurance policies required shall be provided to the FRBA, on a timely basis, if required by the FRBA. These certificates and policies shall contain provisions that thirty days' written notice by registered or certified mail shall be given the FRBA of any cancellation, intent not to renew or reduction in the policies' coverages, except in the application of the aggregate limits provisions. In the event of a reduction in the aggregate limit of any policy. the Manager shall immediately take steps to have the aggregate limit reinstated to the full extent permitted under such policy. The acceptance by the FRBA of any certificate of insurance evidencing the insurance coverages and limits required in this Agreement does not constitute approval or agreement by the FRBA that the insurance requirements have been met or that the insurance policies shown on the certificates of insurance are in compliance with the requirements of this Agreement.

(B) All liability insurance policies, other than the Professional Liability, Worker's Compensation and Employers' Liability policies, obtained by Manager to meet the requirements of this Agreement shall name FRBA as an additional insured as to the operations of the Manager under this Agreement and shall contain severability of interests provisions.

(C) Commercial General Liability Insurance shall be maintained to cover liability for bodily injury and property damage. Exposures to be covered are: premises, operations, products/completed operations and contractual. Coverage must be written on an occurrence basis, with no less than the following limits of liability:

- (1) Single Limit Bodily Injury & Property Damage
  - (a) Each Occurrence \$ 500,000
  - (b) Annual Aggregate 1,000,000
- (2) Personal Injury (Annual Aggregate) \$1,000,000

(D) Comprehensive Automobile Liability shall be maintained for all vehicles in the performance of this Agreement:

(1) Single Limit Bodily Injury & Property Damage (Each Occurrence) C \$1,000,000

(2) Coverage shall include owned, hired and/or non owned vehicles. The FRBA must be named as an additional insured for the Automobile and Commercial General Liability coverage.

(E) Professional Liability shall be maintained with limits not less than \$2,000,000. If coverage is provided on a claims made basis then coverage must be continued for the duration of this Agreement and for not less than one year thereafter, or in lieu of continuation, provide an "extended reporting clause" for one year.

(F) Workers' Compensation Insurance shall be maintained during the life of this Agreement to comply with statutory limits for all employees, and in the case any work is subcontracted, the Manager shall require any subcontractors similarly to provide Workers' Compensation Insurance for all the latter's employees unless such employees are covered by the protection afforded by the Manager. The Manager and his subcontractors shall maintain during the life of this Agreement Employer's Liability Insurance. The following must be maintained:

- (1) Workers' Compensation Statutory
- (2) Employer's Liability \$100,000 per accident

(G) If any insurance provided pursuant to this Agreement expires during the term hereof, renewal certificates of insurance and, if requested by FRBA, certified, true copies of the renewal policies shall be furnished by Manager thirty days prior to the date of expiration.

**SECTION 4.04. INDEMNIFICATION.** The Consultant agrees to indemnify and hold harmless the Alliance, it officers, agents and employees against any loss, damage or expense (including all costs and reasonable attorneys' fees) suffered by the Alliance from any claim, demand, judgment, decree or cause of action of any kind or nature arising out of any negligent error, omission or act of the Manager, it agents, servants or employees in the performance of services under this Contract.

**SECTION 4.05 DEFAULT AND TERMINATION.** Either party shall have the right to terminate this Agreement upon 180 calendar days' written notice to the other party. The Manager shall be entitled to payment for professional fees earned and reimbursable costs incurred prior to the date of such termination.

#### SECTION 4.06 DISCLOSURE.

(A) The FRBA Board and the Members are familiar with and have been fully apprised that the Manager also provides services to numerous governmental entities and other clients throughout Florida, including but not limited to, counties and municipalities which are, or could become members of the FRBA. The FRBA enters into this Agreement after consultation and consideration of the unique circumstances surrounding the creation and formation of the FRBA. (B) Subject only to the foregoing disclosure and consent, Manager represents that it presently has no interest and shall acquire no interest, either direct or indirect, which would conflict in any manner with the performance of services required hereunder. Manager further represents that no persons having such interest shall be employed to perform those services.

**SECTION 4.07 GENERAL COUNSEL APPROVAL REQUIRED.** This Agreement, although executed by the FRBA and the Manager, shall not become a binding contract between the parties unless and until the FRBA General Counsel has reviewed and approved the Agreement. Should the Manager, at the request of the Board, render services contemplated by this Agreement prior to approval of the Agreement by the General Counsel, the FRBA shall compensate the Manager for said services rendered and expenses as contemplated by this Agreement, but no other requirements or conditions of the Agreement shall apply unless and until the General Counsel approves the Agreement.

**SECTION 4.08 ENTIRE AGREEMENT.** This Agreement constitutes the entire agreement among the parties pertaining to the subject matter hereof, and supersedes all prior, other and contemporaneous agreements, understandings, negotiations and discussions of the parties, whether oral or written, and there are no warranties, representations or other agreements between the parties in connection with the subject matter hereof, except as specifically set forth herein.

**SECTION 4.9 AMENDMENTS AND WAIVERS.** No amendment, supplement, modification or waiver of this Agreement shall be binding unless executed in writing by all parties hereto. No waiver of any of the provisions of this Agreement shall be deemed or shall constitute a waiver of any other provision of this Agreement, whether or not similar, unless otherwise expressly provided.

**SECTION 4.10 NOTICES.** All notices, certificates or other communications hereunder shall be sufficiently given and shall be deemed given when hand delivered or mailed by registered or certified mail, postage prepaid, to the parties at the following addresses:

FRBA:	Florida Rural Broadband Alliance, LLC c/o Crystie Carey Nabors, Giblin and Nickerson, P.A. 1500 Mahan Drive, Suite 200 Tallahassee, Florida 32308
Manager:	Government Services Group, Inc. 1500 Mahan Drive, Suite 250 Tallahassee, Florida 32308 Attention: Robert E. Sheets, CEO

Either of the parties may, by notice in writing given to the other party, designate any further or different addresses to which subsequent notices, certificates or other communications shall be sent. Any notice shall be deemed given on the date such notice is delivered by hand or facsimile transmission or three days after the date mailed.

**SECTION 4.11 ASSIGNMENT AND BINDING EFFECT.** This Agreement may not be assigned by either party without the prior written consent of the other party. To the extent provided herein, this Agreement shall be binding upon the parties, their respective successors and assigns and shall inure to the benefit of the parties, their respective successors and assigns.

**SECTION 4.12 SEVERABILITY.** In the event any provision of this Agreement shall be held invalid or unenforceable by any court of competent jurisdiction, such holding shall not invalidate or render unenforceable any other provision hereof.

**SECTION 4.13 EXECUTION IN COUNTERPARTS.** This Agreement may be simultaneously executed in several counterparts, each of which shall be an original and all of which shall constitute but one and the same instrument.

**SECTION 4.14 APPLICABLE LAW.** This Agreement shall be governed by and construed in accordance with the laws of the State of Florida.

IN WITNESS WHEREOF, the parties hereto have executed this Management Services Agreement on the day and year first written above.

FLORIDA RURAL BROADBAND ALLIANCE, LLC

Loly a

Reviewed by:

Counse GOVERNMENT SERVICES GROUP, INC.

Robert Sheets, CEO

(SEAL)

ATTEST

Secretary

#### AGREEMENT FOR GENERAL COUNSEL SERVICES

THIS AGREEMENT is made and entered into this 19th of March, 2010 by and between the Florida Rural Broadband Alliance, LLC, a Florida limited liability company (hereinafter referred to as the "FRBA") and Nabors, Giblin & Nickerson, P.A. whose business address is 1500 Mahan Drive, Suite 200, Tallahassee, Florida 32308 (hereinafter referred to as the "General Counsel").

## WITNESSETH:

WHEREAS, the FRBA desires to obtain the professional services of the General Counsel to provide general legal services to aid in conducting the business of the FRBA; and

WHEREAS, the General Counsel represents that it has expertise in the type of professional services that will be required by the FRBA.

NOW, THEREFORE, in consideration of the following mutual premises, covenants, provisions, representations, agreements and provisions, the parties hereto agree as follows:

#### ARTICLE I

#### GENERAL COUNSEL SERVICES

**SECTION 1.01. DEFINITIONS.** As used in this Agreement, the following terms shall have the following meanings unless the context hereof otherwise requires.

"Additional Services" means the legal services described in Sections 2.01 and 2.02 hereof.

"Agreement" means this Agreement for General Counsel services, including any amendments and supplements hereto executed and delivered in accordance with the terms hereof.

"Alliance Facilities" means the FRBA's broadband distribution facilities and property, including Middle Mile and Last Mile infrastructure facilities, as they may be modified, improved or expanded from time to time, which are owned, leased, operated, managed and/or used, from time to time, by the FRBA. Alliance Facilities shall include all property, real or personal, tangible or intangible, now or hereafter owned, leased, operated or managed by the FRBA in connection with the provision of broadband facilities and services.

"Articles of Organization" means the Articles of Organization of the FRBA filed with the Secretary of State of the State of Florida, creating the FRBA and establishing the Board and its duties, as may be amended from time to time.

"Basic Services" means the legal services described in Sections 1.02 and 1.03 hereof.

"Billing Contractor" means the firm contracting with the FRBA to provide customer service and utility billing for the Alliance Facilities.

"Board" shall mean the Board of Governors of the FRBA.

"Financing Documents" shall mean the resolution or resolutions duly adopted by the Board, as well as any loan agreement, indenture of trust, trust agreement or other instrument relating to any financing, the issuance of bonds or other certificate of indebtedness by the FRBA or any affiliated entities thereof.

"Fiscal Year" means the period commencing on October of each year and continuing through the next succeeding September 30, or such other period as may be prescribed by law as the fiscal year for the FRBA.

"General Manager" means Government Services Group, Inc., a Florida corporation or its successor under contract with the FRBA.

"FRBA" or "Alliance" means the Florida Rural Broadband Alliance, LLC, a Florida limited liability company.

"Members" means, initially, Florida's Heartland REDI, Inc. and Northwest Florida Business Development Council, Inc., as the members of the FRBA pursuant to the Articles of Organization.

"Operations Contractor" means the firm contracting with the FRBA to operate and maintain the Alliance Facilities.

SECTION 1.02. BOARD MEETINGS. General Counsel shall provide to the FRBA the following General Counsel services and legal advice to support the Board at its meetings:

 (A) review all agenda materials in advance and where necessary provide comment and advice as to form and legality;

(B) attend all Board meetings upon reasonable notice;

(C) be available to provide advice, conduct legal research and render opinions on legal issues raised by the Board and the Members and relating to the construction and operation of the Alliance Facilities; and

(D) provide independent review and advice to the Board and the Members of the performance of the contractual duties and responsibilities of the General Manager, the Billing Contractor, the Operations Contractor and other entities and firms under contract with the FRBA.

SECTION 1.03. GENERAL COUNSEL. The General Counsel will provide to the FRBA and its General Manager the following General Counsel services:

 (A) provide general advice and legal research on the powers and authority of the FRBA under the Articles of Organization and Florida law;

(B) draft and review resolutions, agreements or other documentation required by the FRBA, the Board or the Members in the performance of their duties under the Articles of Organization and Florida law;

 (C) advice and research on the feasibility and legal sufficiency of actual or potential real property transactions;

(D) assistance in the defense or prosecution of litigation;

(E) advice and research on the feasibility and legal sufficiency of potential debt financing concepts and structure;

(F) advice and research on the feasibility and legal sufficiency of funding alternatives, fees and charges

G) advice and research on construction, operation and maintenance of the Alliance Facilities under State and federal law; and

(H) be available to provide Additional Services as directed by the Board or the General Manager.

SECTION 1.04. COMPENSATION FOR GENERAL COUNSEL SERVICES.

(A) In consideration of the first twelve (12) hours of General Counsel services to be provided pursuant to Sections 1.02 and 1.03 during each monthly period, the FRBA agrees to pay the General Counsel a fee of \$1,800.00 payable at the end of each monthly period. Attorney time incurred in excess of twelve (12) hours during each monthly period shall be compensated at the hourly rates specified in Appendix A.

(B) Compensation shall be paid at one-half (1/2) the hourly rate specified in Appendix A for the hours incurred in travel from the host office of the attorney performing legal services to the location where services are required to be provided.

(C) Payment of General Counsel's compensation hereunder shall be contingent on the availability of eligible funds for such operating expenses of the FRBA from grant funding or revenues of the Alliance Facilities. Neither the Members nor the entities represented on the Board shall be responsible for payment of General Counsel's compensation hereunder.

### ARTICLE ||

## ADDITIONAL SERVICES

SECTION 2.01. FUTURE FRBA ACQUISITIONS. The parties acknowledge that the FRBA may acquire additional Alliance Facilities or divest itself of acquired Alliance Facilities during the term of this Agreement. The General Counsel may be asked to evaluate information developed by the FRBA's rate consultants, consulting engineers, and other professionals, for each proposed acquisition or divestiture and make recommendations to the Board and the Members. Additionally, in connection with the issuance of any financing, bonds or certificates of indebtedness by the FRBA or any affiliated entity to acquire or improve Alliance Facilities, the General Counsel shall provide an opinion as to the power and authority of the FRBA and the regularity of its proceedings as reasonably requested by its lender, bond counsel or any underwriter.

SECTION 2.02. OTHER ADDITIONAL SERVICES. The Board or the General Manager may request the General Counsel to perform other legal services, and to research or prepare legal opinions beyond the scope of the services called for in Sections 1.02 and 1.03 of this Agreement. Such services shall be deemed Additional Services.

### SECTION 2.03. COMPENSATION AND AUTHORIZATION.

(A) At the request of the General Manager or the Board, prior to commencement, submit an estimate of the anticipated cost of any proposed Additional Services for approval.

(B) Compensation for the General Counsel services contemplated in Sections2.01 and 2.02 shall be provided on an hourly basis at the hourly rate specified in

Appendix A unless such services are approved by the General Manager or the Board to be provided on a lump sum basis. All such legal services shall be authorized by the General Manager or the Board.

SECTION 2.04. REIMBURSEMENT OF COSTS. In addition to the legal fees or other compensation provided in this Agreement, General Counsel shall be reimbursed for costs incurred on long distance telephone charges, travel expenses, overnight delivery charges and photocopies. Any travel expenses shall be reimbursed in accordance with section 112.061, Florida Statutes.

## ARTICLE III

## GENERAL PROVISIONS

SECTION 3.01. TERM OF AGREEMENT. This Agreement shall be for a term commencing on March 1, 2010, and ending on September 30, 2012. However, the term hereof may be extended by mutual agreement of the parties for successive 24 month periods.

SECTION 3.02. QUALIFIED PROFESSIONALS REQUIRED. The General Counsel services to be provided hereunder relate to legal services which require that all professionals assigned to assist the FRBA be members of the Florida Bar in good standing.

## SECTION 3.03. INSURANCE.

(A) During the term of this Agreement, the General Counsel shall provide, pay for, and maintain, with a company satisfactory to the FRBA, the professional liability insurance described herein. Such insurance shall be from a responsible company duly authorized to do business in the State of Florida or responsible risk retention group insurance companies registered with the State of Florida. The insurance coverage and limit required must be evidenced by a properly executed certificate of insurance on a form which is acceptable to the FRBA. The certificate must be personally, manually signed by the authorized representatives of the insurance company shown on the certificate with proof that the representative is an authorized representative. In addition, certified, true and exact copies of the insurance policy required shall be provided to the FRBA, on a timely basis, if required by the FRBA. The certificate and policy shall contain a provision that thirty days written notice by registered or certified mail shall be given the FRBA of any cancellation, intent not to renew, or reduction in the policy's coverage, except in the application of the aggregate limits provisions. In the event of a reduction in the aggregate limit of the policy, the General Counsel shall immediately take steps to have the aggregate limit reinstated to the full extent permitted under such policy. The acceptance by the FRBA of any certificate of insurance evidencing the insurance coverage and limits required in this Agreement does not constitute approval or agreement by the FRBA that the insurance requirements have been met or that the insurance policy shown on the certificate of insurance is in compliance with the requirements of this Agreement.

.

(B) Professional Liability insurance shall be maintained with limits not less than \$2,000,000. If coverage is provided on a claims made basis then coverage must be continued for the duration of this Agreement and for not less than one year thereafter, or in lieu of continuation, provide an "extended reporting clause" for one year.

(C) If any insurance provided pursuant to this Agreement expires during the term hereof, a renewal certificate of insurance and, if requested by FRBA, a certified, true copy of the renewal policy shall be furnished by General Counsel thirty days prior to the date of expiration.

SECTION 3.04. SUBCONTRACTORS. The services to be performed hereunder shall be performed by General Counsel, unless otherwise authorized in writing by the FRBA, which shall not be unreasonably withheld. The employment of, contract with, or use of the services of any other person or firm by General Counsel, as independent contractor or otherwise, shall be subject to the prior written approval of the FRBA. No provision of this Agreement shall, however, be construed as constituting an agreement between the FRBA and any such other person or firm. Nor shall anything contained herein be deemed to give any such party or any third party any claim or right of action against the FRBA beyond such as may otherwise exist without regard to this Agreement.

. .

SECTION 3.05. DEFAULT AND TERMINATION. The General Counsel serves at the pleasure of the Board. The General Counsel shall have the right to terminate this Agreement upon 60 calendar days written notice to the FRBA. The General Counsel shall be entitled to payment for professional fees earned and reimbursable costs incurred prior to the date of such termination.

SECTION 3.06. DISCLOSURE. General Counsel represents that it presently has no interest and shall acquire no interest, either direct or indirect, which would conflict in any manner with the performance of services required hereunder.

SECTION 3.07. ENTIRE AGREEMENT. This Agreement constitutes the entire agreement among the parties pertaining to the subject matter hereof, and supersedes all prior other and contemporaneous agreements, understandings, negotiations and discussions of the parties, whether oral or written, and there are no warranties, representations or other agreements between the parties in connection with the subject matter hereof, except as specifically set forth herein.

SECTION 3.08. AMENDMENTS AND WAIVERS. No amendment, supplement, modification or waiver of this Agreement shall be binding unless executed in writing by all parties hereto. No waiver of any of the provisions of this Agreement

shall be deemed or shall constitute a waiver of any other provision of this Agreement, whether or not similar, unless otherwise expressly provided.

SECTION 3.09. NOTICES. All notices, certificates or other communications hereunder shall be sufficiently given and shall be deemed given when hand delivered or mailed by registered or certified mail, postage prepaid, to the parties at the following address:

FRBA: Florida Rural Broadband Alliance, LLC c/o Government Services Group, Inc. 1500 Mahan Drive, Suite 250 Tallahassee, Florida 32308 Attention: Robert E. Sheets

. .

General Counsel: Nabors, Giblin & Nickerson, P.A. 1500 Mahan Drive, Suite 200 Tallahassee, Florida 32308 Attention: Crystalyn R. Carey, Esq.

Either of the parties may, by notice in writing given to the other party, designate any further or different addresses which subsequent notices, certificates or other communications shall be sent. Any notice shall be deemed given on the date such notice is delivered by hand or facsimile transmission or three days after the date mailed.

IN WITNESS WHEREOF, the parties hereto have executed this Agreement for General Counsel services on the day and year first written above.

> FLORIDA RURAL BROADBAND ALLIANCE, LLC

By:

Name: Johnny Eubanks Title: <u>Chairman</u>

ATTEST

•

• •

NABORS, GIBLIN & NICKERSON, P.A., GENERAL COUNSEL

10 By: Authorized Signature

# APPENDIX A

.

Whenever work is done on an hourly basis, the following hourly rates will apply:

- (1) Firm Shareholder
  - Firm Associate: \$200/hour; a
- (2) Firm Associate:(3) Law Clerk

·· •• ·

\$225/hour; \$200/hour; and \$ 65/hour

#### MEMORANDUM OF UNDERSTANDING BETWEEN

### FLORIDA RURAL BROADBAND ALLIANCE, LLC

#### AND

### HARDEE COUNTY INDUSTRIAL DEVELOPMENT AUTHORITY

This document constitutes Memorandum of Understanding between the Florida Rural Broadband Alliance, LLC, a Florida limited liability company ("FRBA") and Hardee County Industrial Development Authority, a public body corporate and politic existing under the laws of the State of Florida (ss.159.44-159.53) ("IDA").

FRBA was founded for the purpose of creating a coalition of Florida's rural and economically disadvantaged communities located throughout 15 counties to act as the Applicant for a BTOP Round 2 Application for federal broadband stimulus funding. The FRBA application will request federal assistance to construct a broadband middle mile infrastructure network to serve the Northwest Florida Rural Area of Critical Economic Concern (NWRACEC) consisting of Calhoun, Franklin, Gadsden, Gulf, Holmes, Jackson, Liberty and Washington Counties and the South Central Rural Area of Critical Economic Concern (SCRACEC) consisting of DeSoto, Glades, Hardee, Hendry, Highlands and Okeechobee Counties as well as the unincorporated area of Immokalee in Collier County.

On November 12, 2009, Rapid Systems, Inc. ("Rapid") and the IDA filed a joint application with the Hardee County Economic Development Authority for a grant to fund the construction and maintenance of broadband infrastructure and related equipment and services to serve Hardee County, Florida and the operation of affordable broadband services to residences, businesses and anchor institutions in Hardee County, Florida (the "Project") for an initial period of three (3) years. The Hardee County Application proposed a grant of Two Million Dollars (\$2,000,000.00) with a matching investment by Rapid of Two Million Dollars (\$2,000,000.00) in cash, equipment and in-kind services, for a total Project amount of Four Million Dollars (\$4,000,000.00).

For the SCRACEC region, FRBA has established a strategic partnership with Rapid and the IDA in order to enhance the "shovel ready" nature of the project. Pursuant to the proposed partnership, the IDA will make an in kind contribution to FRBA of an indefeasible right of use of the completed Hardee County network, including the commitment of Rapid's matching investment of cash, equipment and in-kind services in order to assist in reaching the 30% matching requirement for the BTOP grant. In recognition of the value of the IDA's contribution, FRBA will contract with third party providers for backbone capacity for the entire SCRACEC, including Hardee County, for an initial five year term. Further, the partnership between FRBA and the IDA will be employed to facilitate the location of a data center within Hardee County. As part of FRBA's business development efforts, FRBA will cooperate with the IDA to attract data center clients to the SCRACEC region. Since the Hardee network will be deployed in advance of the remainder of the SCRACEC region, FRBA's business development will focus on Hardee County as a logical location for any proposed data center clients.

The IDA will benefit from the award of a grant to FRBA in that upstream capacity will be contracted by FRBA on a wholesale basis for the entire SCRACEC representing a substantial savings to the IDA. Further, the FRBA network for the entire SCRACEC will be designed and deployed consistent with the architecture of the Hardee County network promoting consistency of service availability throughout the region. Finally, the IDA will benefit from the business development partnership with FRBA through enhanced opportunities to attract new businesses such as data center clients. FRBA will benefit from its partnership with the IDA by expediting deployment of its middle mile facilities through its use of the infrastructure of the completed Hardee County network.

The parties agree to jointly participate in submission of the BTOP round 2 grant application. The parties recognize that their cooperation and coordination in this effort will enhance FRBA's grant application and the ability to extend broadband infrastructure throughout the SCRACEC.

All agreements set forth herein are subject to and will be carried out in compliance with all applicable laws, regulations and other legal requirements.

Agreed to this 23<sup>rd</sup> day of March, 2010.

HARDEE COUNTY INDUSTRIAL DEVELOPMENT AUTHORITY

Name: M -Todistrial Development authority Title:

FLORIDA RURAL BROADBAND ALLIANCE, LLC

Johnny Eubanks, Chairman Northwest Florida Business Development Council, as Member Florida Rural Broadband Alliance, LLC

### MEMORANDUM OF UNDERSTANDING BETWEEN

#### FLORIDA RURAL BROADBAND ALLIANCE, LLC

### AND

#### **RAPID SYSTEMS, INC.**

This document constitutes Memorandum of Understanding between the Florida Rural Broadband Alliance, LLC, a Florida limited liability company ("FRBA") and Rapid Systems, Inc., a Florida corporation ("Rapid").

FRBA was founded for the purpose of creating a coalition of Florida's rural and economically disadvantaged communities located throughout 15 counties to act as the Applicant for a BTOP Round 2 Application for federal broadband stimulus funding. The FRBA application will request federal assistance to construct a broadband middle mile infrastructure network to serve the Northwest Florida Rural Area of Critical Economic Concern (NWRACEC) consisting of Calhoun, Franklin, Gadsden, Gulf, Holmes, Jackson, Liberty, and Washington Counties and the South Central Rural Area of Critical Economic Concern (SCRACEC) consisting of DeSoto, Glades, Hardee, Hendry, Highlands and Okeechobee Counties as well as the unincorporated area of immokalee in Collier County.

Rapid is a private corporation that deploys and operates wireless broadband middle mile and last mile networks in the state of Florida. On November 12, 2009, Rapid and the Hardee County Industrial Development Authority ("IDA") filed a joint application with the Hardee County Economic Development Authority ("EDA") for a grant to fund the construction and maintenance of broadband infrastructure and related equipment and services to serve Hardee County, Florida and the operation of affordable broadband services to residences, businesses and anchor institutions in Hardee County, Florida (the "Project") for an initial period of three (3) years. The Hardee County Application proposed a grant of Two Million Dollars (\$2,000,000.00) with a matching investment by Rapid of Two Million Dollars (\$2,000,000.00) in cash, equipment and in-kind services, for a total Project amount of Four Million Dollars (\$4,000,000.00). The EDA approved the Project and design, construction and deployment are underway.

For the SCRACEC region, FRBA has established a strategic partnership with Rapid and the IDA in order to enhance the "shovel ready" nature of the project. Pursuant to the proposed partnership, the IDA will make an in-kind contribution to FRBA of an indefeasible right of use of the completed Hardee County network, including the commitment of Rapid's matching Investment of cash, equipment and in-kind services in order to assist in reaching the matching requirement for the BTOP grant. Further, Rapid will be engaged by FRBA to deploy and operate 1 H

the FRBA middle mile network in the SCRACEC. Finally, Rapid will be referenced in the FRBA application as a key component in satisfying the last mile coverage requirement as a provider of last mile service throughout the SCRACEC.

Rapid will benefit from the award of a grant to FRBA in that Rapid will be contracted to construct and operate the middle mile infrastructure in the SCRACEC region and through expanded opportunities to provide last mile service within the region. FRBA will benefit from its partnership with Rapid by expediting deployment of its middle mile facilities and by making it possible for residents, businesses and community anchor institutions throughout the SCRACEC to obtain affordable last mile service as soon as possible.

The parties agree to jointly participate in submission of the BTOP Round 2 grant application, including planning and preliminary design of the middle mile network and creation of a business model for deployment and operations in the SCRACEC. The parties recognize that their cooperation and coordination in this effort will enhance FRBA's grant application and the ability to extend broadband infrastructure throughout the SCRACEC.

All agreements set forth herein are subject to and will be carried out in compliance with all applicable laws, regulations and other legal requirements, including the awarding of BTOP funds as proposed in the Round 2 Application, and will be subject to the execution of additional agreements in furtherance of the objectives and agreements of this Memorandum of Understanding.

رد و الارد فر الجر الجر الد

Agreed to this 23<sup>rd</sup> day of March, 2010.

RAPID SYSTEMS, INC.

٩. -....

FLORIDA RURAL BROADBAND ALLIANCE, LLC

- -

Khnny Eubanks, Chairman **Northwest Florida Business Development Council, as Member** Florida Rural Broadband Alliance, LLC

. 2

#### MEMORANDUM OF UNDERSTANDING BETWEEN

### FLORIDA RURAL BROADBAND ALLIANCE, LLC

#### AND

### **XIOCOM WIRELESS, INC.**

This document constitutes Memorandum of Understanding between the Florida Rural Broadband Alliance, LLC, a Florida limited liability company ("FRBA") and Xiocom Wireless, Inc., a Delaware corporation ("Xiocom").

FRBA was founded for the purpose of creating a coalition of Florida's rural and economically disadvantaged communities located throughout 15 counties to act as the Applicant for a BTOP Round 2 Application for federal broadband stimulus funding. The FRBA application will request federal assistance to construct a broadband middle mile infrastructure network to serve the Northwest Florida Rural Area of Critical Economic Concern (NWRACEC) consisting of Calhoun, Franklin, Gadsden, Gulf, Holmes, Jackson, Liberty, and Washington Counties and the South Central Rural Area of Critical Economic Concern (SCRACEC) consisting of DeSoto, Glades, Hardee, Hendry, Highlands and Okeechobee Counties as well as the unincorporated area of immokalee in Collier County.

Xiocom is a private corporation that designs, deploys and operates wireless broadband middle mlle networks. Further, Xiocom's subsidiary, Main Street Broadband, deploys and operates last mlle networks for retail, residential and business services.

For the NWRACEC region, FRBA has established a strategic partnership with Xiocom in order to enhance the "shovel ready" nature of the project. Xiocom will be engaged to complete the final design, deploy and then operate the FRBA middle mile network in the NWRACEC. In addition, Xiocom is prepared to make a cash contribution to the FRBA project to assist in meeting the 30% match requirement for the BTOP program. Xiocom has proposed a cash contribution of up to \$6 million for the FRBA project to aid in the extension of broadband middle mile infrastructure in the Florida panhandle region.

The amount of the final cash contribution from Xiocom will be determined after the value of all in-kind donations from the counties and cities benefitting from deployment of the network are validated during the due diligence process required for award of a BTOP grant.

Xlocom will benefit from the award of a grant to FRBA in that Xlocom will be contracted to construct and operate the middle mile infrastructure in the panhandle region and through expanded opportunities for Main Street Broadband to provide last mile service within the region. FRBA will benefit from its partnership with Xlocom by expediting deployment of its middle mlle facilities and through the partnership with Xiocom/Main Street by making it possible for residents, businesses and community anchor institutions throughout the NWRACEC to obtain last mile service as soon as possible.

The parties agree to jointly participate in submission of the BTOP round 2 grant application, including preliminary design of the middle mile network and creation of a business model for deployment and operations in the NWRACEC. The parties recognize that their cooperation and coordination in this effort will enhance FRBA's grant application and the ability to extend broadband infrastructure throughout the NWRACEC.

All agreements set forth herein are subject to and will be carried out in compliance with all applicable laws, regulations and other legal requirements.

Agreed to this 23<sup>rd</sup> day of March, 2010.

**XIOCOM WIRELESS, INC.** 

Name: Troy Richardson Title: CE0 - Xiocom Wireless

FLORIDA RURAL BROADBAND ALLIANCE, LLC

Johnny Eubanks, Chairman Northwest Florida Business Development Council, as Member Florida Rural Broadband Alliance, LLC

......